

Invasive Aquatic Plants as Ecosystem Engineers in an Oligo-Mesotrophic Shallow Lake

Cristina Ribaudo, Juliette Tison-Rosebery, Damien Buquet, Gwilherm Jan, Aurélien Jamoneau, Gwenaël Abril, Pierre Anschutz, Vincent Bertrin

▶ To cite this version:

Cristina Ribaudo, Juliette Tison-Rosebery, Damien Buquet, Gwilherm Jan, Aurélien Jamoneau, et al.. Invasive Aquatic Plants as Ecosystem Engineers in an Oligo-Mesotrophic Shallow Lake. Frontiers in Plant Science, 2018, 9 (1781), pp.14. $10.3389/\mathrm{fpls.}2018.01781$. hal-02104896

HAL Id: hal-02104896 https://hal.science/hal-02104896v1

Submitted on 19 Apr 2019

HAL is a multi-disciplinary open access archive for the deposit and dissemination of scientific research documents, whether they are published or not. The documents may come from teaching and research institutions in France or abroad, or from public or private research centers.

L'archive ouverte pluridisciplinaire **HAL**, est destinée au dépôt et à la diffusion de documents scientifiques de niveau recherche, publiés ou non, émanant des établissements d'enseignement et de recherche français ou étrangers, des laboratoires publics ou privés.





Invasive Aquatic Plants as Ecosystem Engineers in an Oligo-Mesotrophic Shallow Lake

Cristina Ribaudo^{1,2*}, Juliette Tison-Rosebery², Damien Buquet³, Gwilherm Jan², Aurélien Jamoneau², Gwenaël Abril^{3,4,5}, Pierre Anschutz³ and Vincent Bertrin²

¹ EA 4592 Géoressources et Environnement, ENSEGID, Pessac, France, ² Irstea, UR EABX, Centre de Bordeaux, Cestas, France, ³ CNRS UMR 5805 Environnements et Paléoenvironnements Océaniques et Continentaux, Université de Bordeaux, Pessac, France, ⁴ Biologie des Organismes et Ecosystèmes Aquatiques, Muséum National d'Histoire Naturelle, Paris, France, ⁵ Programa de Geoquímica, Universidade Federal Fluminense, Niterói, Brazil

OPEN ACCESS

Edited by:

Rossano Bolpagni, Istituto per il Rilevamento Elettromagnetico dell'Ambiente (IREA), Italy

Reviewed by:

Mattia Martin Azzella, Sapienza University of Rome, Italy Thaísa Sala Michelan, Universidade Federal do Pará, Brazil

*Correspondence:

Cristina Ribaudo cristina.ribaudo@ensegid.fr

Specialty section:

This article was submitted to Functional Plant Ecology, a section of the journal Frontiers in Plant Science

Received: 27 July 2018 Accepted: 15 November 2018 Published: 03 December 2018

Citation:

Ribaudo C, Tison-Rosebery J, Buquet D, Jan G, Jamoneau A, Abril G, Anschutz P and Bertrin V (2018) Invasive Aquatic Plants as Ecosystem Engineers in an Oligo-Mesotrophic Shallow Lake. Front. Plant Sci. 9:1781. doi: 10.3389/fpls.2018.01781 Exotic hydrophytes are often considered as aquatic weeds, especially when forming dense mats on an originally poorly colonized environment. While management efforts and research are focused on the control and on the impacts of aquatic weeds on biodiversity, their influence on shallow lakes' biogeochemical cycles is still unwell explored. The aim of the present study is to understand whether invasive aquatic plants may affect the biogeochemistry of shallow lakes and act as ecosystem engineers. We performed a multi-year investigation (2013-2015) of dissolved biogeochemical parameters in an oligo-mesotrophic shallow lake of south-west of France (Lacanau Lake), where wind-sheltered bays are colonized by dense mats of exotic Egeria densa Planch. and Lagarosiphon major (Ridl.) Moss. We collected seasonal samples at densely vegetated and plant-free areas, in order to extrapolate and quantify the role of the presence of invasive plants on the biogeochemistry, at the macrophyte stand scale and at the lake scale. Results revealed that elevated plant biomass triggers oxygen (O₂), dissolved inorganic carbon (DIC) and nitrogen (DIN) stratification, with hypoxia events frequently occurring at the bottom of the water column. Within plants bed, elevated respiration rates generated important amounts of carbon dioxide (CO₂), methane (CH₄) and ammonium (NH₄⁺). The balance between benthic nutrients regeneration and fixation into biomass results strictly connected to the seasonal lifecycle of the plants. Indeed, during summer, DIC and DIN regenerated from the sediment are quickly fixed into plant biomass and sustain elevated growth rates. On the opposite, in spring and autumn, bacterial and plant respiration overcome nutrients fixation, resulting in an excess of nutrients in the water and in the increase of carbon emission toward the atmosphere. Our study suggests that aquatic weeds may perform as ecosystem engineers, by negatively affecting local oxygenation and by stimulating nutrients regeneration.

Keywords: carbon emission, methane, hypoxia, water stratification, nutrients regeneration, seasonal, primary production, exotic plants

1

INTRODUCTION

Global changes, such as the increase of water temperature, the modifications of lakeshore for anthropic activities and the unintentional introduction of plant fragments may favor the spread of exotic aquatic plants (Gillard et al., 2017; Bertrin et al., 2018). The settlement of invasive species, and the massive developed biomass, has been recently recognized to strongly influence biodiversity (Hussner et al., 2009; Strayer, 2010). However, the effect of invasive species on ecosystem functioning is little known and could be either neutral or positive, by triggering significant changes on the basic processes of the ecosystem (Crooks, 2002; Havel et al., 2015).

The presence of invasive macrophytes can strongly modify aquatic local conditions, and particularly the water temperature, the sediment chemistry and the nutrients cycling of the colonized area, especially in the case of rootless or floating-leaved hydrophytes (Urban et al., 2006; Pierobon et al., 2010; Andersen et al., 2017; Vilas et al., 2017). Indeed, the massive plant coverage at the air-water interface is recognized to generate thermal and chemical stratification, even within very shallow waters (Andersen et al., 2017). While submerged rooted macrophytes at moderate biomass are known to increase sedimentary redox potential thanks to radial oxygen loss (Racchetti et al., 2010; Ribaudo et al., 2011), extremely dense submerged canopies may lead to decreased redox potentials and increased benthic nutrients fluxes, as a result of limited water mixing (Boros et al., 2011). As in the case of floating hydrophytes, the oxygen consumption from mineralization of plant detritus may favor the production of anaerobic end-products and nutrients regeneration such as methane and ammonium (Bianchini et al., 2008; Pierobon et al., 2010; Oliveira-Junior et al.,

Benthic nutrients release from densely vegetated sediments is favored by particles trapping by submerged shoots and sediment accretion, and may therefore constitute a functional advantage for plant development (Madsen et al., 2001). Macrophytes will use nutrients regenerated from the sediment for their growth and deplete them, especially in nutrients-poor contexts (Bini et al., 2010). In oligotrophic systems, characterized by a low productivity, the settlement of fast growing primary producers can thus accelerate nutrients cycling and boost organic matter degradation, especially in summer, in correspondence with the maximum growth rates and elevated temperatures. On the opposite, during the senescence of the plants in autumn, respiration processes will be prevailing over nutrients fixation and regenerate nutrients toward the water column (Bowes et al., 1979; Pierobon et al., 2010; Ribaudo et al., 2011, 2012).

The balance between nutrients regeneration from sediments and uptake by plants is a key concept for investigating the net effect of the presence of large macrophytes stands within nutrient-poor shallow lake (Bowes et al., 1979). Indeed, at the lake scale, vegetated littoral zones are recognized as hotspots of primary production that take advantage from watershed nutrients incomes, while nutrients and organic matter outputs to the pelagic zone depend on water currents and wind velocity (Wetzel, 1992). Abundant plant biomass can self-sustain thanks

to organic matter accretion and nutrients regeneration even when the input from the watershed is low (Marion and Paillisson, 2003).

In this study, several sampling campaigns were carried out in aquatic weed dense meadows of a shallow oligo-mesotrophic lake, with the aim of understanding whether two invasive aquatic plants can act as ecosystem engineers in a nutrient-poor system (Crooks, 2002). More precisely, we hypothesized that dense invasive macrophytes stands will (i) induce thermal and nutrients stratification in the water column, and (ii) contribute to the regeneration of nutrients from the sediments according to a lifecycle seasonal pattern. To test those hypotheses, we worked at two different spatial scales: (1) at the vegetated stand scale for understanding the role of the two invasive hydrophytes in enhancing nutrients regeneration and (2) at the lake scale, to contextualize the role of massive stands in shallow lakes concerning nutrients and carbon budgets.

MATERIALS AND METHODS

Study Area

Lacanau Lake is one of the oligo-mesotrophic shallow lakes of the French Atlantic Lakes chain, located between the Gironde and the Adour estuaries in South-West of France, together with Carcans-Hourtin, Cazaux-Sanguinet, and Parentis-Biscarrosse lakes (Cellamare et al., 2012; Moreira et al., 2015). French Atlantic Lakes are Lobelia shallow lakes, known for being colonized by a few macrophyte species, which are typically distributed along the first meter of the water column. Macrophyte community is here mainly composed by isoetids (Lobelia dortmanna L., Littorella uniflora (L.) Asch. and Isoetes boryana Durieu) together with some species of charophytes (Bertrin et al., 2018). This community is recognized to reduce carbon benthic fluxes and to contribute to sediment oxygenation through radial oxygen loss. Their slow metabolism and low growth rates do not affect biochemical cycles on the short term nor water stratification (Ribaudo et al., 2017). Within those lakes, the nutrients budget is mainly driven by benthic fluxes and input from the small watershed and rainfalls (Buquet et al., 2017).

In French Atlantic Lakes, the strong wind and the oligotrophic conditions do not allow the settlement of large canopy-forming hydrophytes, which typically require still waters, nutrients availability and organic-rich sediments. Nevertheless, since about 40 years, large submerged stands of two caulescent aquatic plants [Egeria densa Planch and Lagarosiphon major (Ridl.) Moss] have been found in some areas of those lakes. E. densa and L. major are two non-native hydrophytes belonging to the Hydrocharitaceae family, characterized by long erected stems with alternate or opposed whorled leaves. They preferentially settle and develop in sheltered creeks and ports of the lake, between -0.5 and -3.5 m; sparse shoots could be present until 6 m deep. Within French Atlantic Lakes, those hydrophytes develop a total biomass up to 4000 g_{DW} m⁻² (Bertrin et al., 2017). They present elevated growth rates, giving them a selective advantage over other hydrophytes species, notably thanks to the presence of adventitious roots allowing vegetative multiplication and large

dispersion capacities (Haramoto and Ikusima, 1988). According to available past reports (François, 1948), the two species have not replaced other hydrophytes in French Atlantic Lakes. Indeed, *Myriophyllum* spp. were present in 1940's with sparse shoots, but never developed such biomass and meadow extent.

Lacanau Lake's surface is $16.2~\mathrm{km}^2$ and the mean depth is $2.6~\mathrm{m}$, Secchi disk is $3.5~\mathrm{m}$ (Moreira et al., 2015). Within the lake, *E. densa* and *L. major* form dense stands, with total biomass $>50~\mathrm{g}_{\mathrm{DW}}~\mathrm{m}^{-2}$ occupying $1.19~\mathrm{km}^2$ (about 7% of the lake surface, according to Bertrin et al., 2017). The substrate on which plants develop is composed of a sandy substrate covered by a thick layer of labile organic matter-rich sediment presenting $35~\pm~21\%$ (n=59) as loss of ignition (Bertrin et al., 2017).

Seasonal Vertical Stratification

In dense vegetated stands, water sampling was performed at 15 sites between June 2013 and November 2015 (**Figure 1** and **Appendix 1**). For each site, measurements were carried out in duplicates, twice during the day (in the morning, at around 11 a.m. and in the early afternoon, before 3 p.m.) and repeated during the growing seasons in this temperate region of France: spring (March to June), summer (June to September),

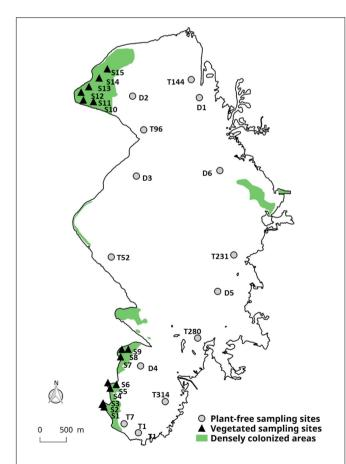


FIGURE 1 Location of the sampling stations within Lacanau Lake; the correspondence to the sampling sites is reported in **Appendix 1**. Distribution map of *E. densa* and *L. major* densely colonized areas (>50 $g_{DW}\ m^{-2}$) refers to 2014 and is taken from Bertrin et al. (2017).

and autumn (September to November). Water samplings were performed from a boat using a silicone pipe connected to a peristaltic pump. One pipe's extremity was inserted into the plants stand deep to about 40 cm above the sediment; the other end was connected to a syringe on the boat. Samples within the plants (Vegetated-Bottom samples) were collected at depths ranging from 100 to 330 cm, with an average of 249 ± 72 cm. Samples taken just below the water column surface (Vegetated-Surface samples) were collected directly from the boat without the use of the pump. During each sampling cycle, the vegetated stand height was systematically measured using a graduated pole.

In unvegetated areas, water sampling was carried out during the day (n = 1-6, collected between 10 a.m. and 5 p.m.) between May 2013 and November 2015, at 14 sites where aquatic weeds were totally absent, within parallel studies (Buquet et al., 2017; Ribaudo et al., 2017; Jamoneau, unpublished; **Figure 1** and **Appendix 1**). Samples were collected at the top of the water column (hereafter *Plant-free – Surface* samples) and, where the depth allowed it, samples were also collected at -3 m by using a 2L Niskin bottle, hereafter referred as *Plant-free – Bottom* samples (Buquet et al., 2017).

For each sampling, an aliquot was immediately transferred to a beaker, in which water temperature and pH were measured with a YSI Multiple Probe (model 556). Separated aliquots were sampled in borosilicate vials and then analyzed in the laboratory for dissolved oxygen (O2 - by Winkler method), alkalinity (TAlk - by titration with HCl 0.1 M), carbon dioxide [CO₂ by retrocalculation starting from TAlk and in situ pH, validated by measures of dissolved inorganic carbon, DIC, to verify that organic alkalinity was negligible (Abril et al., 2015)] and methane (CH₄ - by headspace GC-FID method) analyses, following the methods reported in Ribaudo et al. (2017). A separate aliquot was filtered (Whatman GF/F filters) and transferred to a 50 ml plastic vial for subsequent dissolved inorganic nitrogen (NO₃⁻ and NH₄⁺) analyses by ionic chromatography (METROHM 881 - compact). An aliquot of 50 ml was filtered by GF/F filters and transferred to a borosilicate glass flask for measurement of dissolved organic carbon (DOC) by COTmeter. An aliquot of 500 ml was transferred to a PE-HD flask for total phosphorus (TP) measurement by spectrophotometric assay after NF acid mineralization T90-023, and total nitrogen (TN) after selenium mineralization NF EN 25663. TP and TN were measured only at vegetated sites and at the surface of some of plant-free sites (see Appendix 1).

For vegetated stands, we calculated excess dissolved inorganic carbon (eDIC, μ M), as the difference between the *in situ* DIC and a theoretical DIC at atmospheric equilibrium (for CO₂ = 400 ppmv), according to Abril et al. (2000). The apparent oxygen utilization (AOU, μ M) was calculated for vegetated stands according to Dinauer and Mucci (2017), as the deviation of oxygen from an O₂ concentration in equilibrium with the atmosphere.

Seasonal Nutrients and Carbon Budget

Together with seasonal samplings, plant harvesting was carried out for biomass measurements. An additional winter sample was

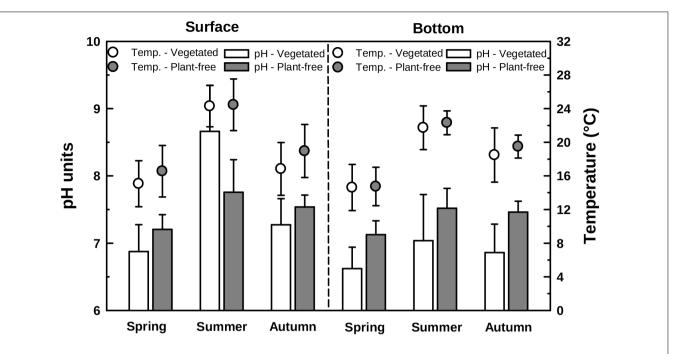


FIGURE 2 | Water pH (bars, left scale) and temperature (points, right scale) variations measured along different seasons in vegetated stands and plant-free areas at the surface and at the bottom of the water column. Error bars represent standard deviation.

taken in February 2014 (n = 7), in order to obtain a winter value for growth rate calculations. Samples were always collected by the same operator to minimize the sources of error (Johnson and Newman, 2011), using a telescopic rake (ground sampling area = 0.28 m²). The plants were kept cold, transported fresh to the laboratory in opaque bags and transferred to waterfilled containers until the moment of measurement, in order to facilitate their handling. In laboratory, the dry weight ($g_{\rm DW}$) was determined after 72 h at 70°C and expressed as total biomass (below + aboveground biomass, $g_{\rm DW}$ m⁻²). Number of shoots was counted for obtaining a shoot density (shoots m⁻²).

The gross growth rate (GGR, expressed as $g_{DW} g_{DW}^{-1} d^{-1}$) was calculated as follows:

$$GGR = NGR + abs(DR)$$

where NGR is the net growth rate $(g_{DW} g_{DW}^{-1} d^{-1})$, measured at different temperatures for *Egeria* spp. by Haramoto and Ikusima (1988) and Tavechio and Thomaz (2003) corresponding to a value of 0.020, 0.050, 0.030, and 0.005 $g_{DW} g_{DW}^{-1} d^{-1}$, for spring, summer, autumn, and winter, respectively. DR is the biomass decay rate $(g_{DW} g_{DW}^{-1} d^{-1})$, measured at different seasons for *Egeria* spp. by Carvalho et al. (2005), Carrillo et al. (2006), and Suzuki et al. (2015), corresponding to a value of 0.016, 0.045, 0.036, and 0.014 $g_{DW} g_{DW}^{-1} d^{-1}$, for spring, summer, autumn, and winter, respectively.

The GGR, NGR, and DR obtained for each sampling site and season were multiplied by the biomass measured in the same site and season, in order to obtain a daily gross

primary production (GPP, g_{DW} m⁻²d⁻¹), a daily net primary production (NPP, g_{DW} m⁻²d⁻¹) and a daily decomposition (DD, g_{DW} m⁻²d⁻¹). Each seasonal value (averaged from n=15 sites) was then multiplied by 90 days (corresponding to one season of 3 months) and then summed in order to obtain an annual estimation. Further, weight production/decomposition was converted into nutrients uptake/loss rates, by using an average content of 0.360 g C g_{DW}^{-1} , 0.015 g N g_{DW}^{-1} and 0.003 g P g_{DW}^{-1} in the plant tissue (Carvalho et al., 2005; Yarrow et al., 2009; Suzuki et al., 2015). In this way, we obtained an estimation of the amount of carbon and nutrients fixed/loss annually into/from biomass at the local and at the lake scale by considering a total surface covered by plants of 1.19 km².

Starting from the surface gas concentrations and local wind speed, CO₂ and CH₄ diffusive fluxes at the water–air interface were calculated, following the two-layer model proposed by Liss and Slater (1974). Diffusive fluxes at the water–air interface (*F*) were calculated as follows:

$$F = k \times (C_{\text{meas}} - C_{\text{eq}})$$

where $C_{\rm meas}$ is the gas concentration measured in the surface sample expressed as mg C L⁻¹, $C_{\rm eq}$ is the gas concentration in surface sample in equilibrium with the atmosphere (calculated in function of the temperature from Henry's law – Sander, 1999) and k is the gas transfer velocity constant (cm h⁻¹). Gas transfer velocity varies in function of turbulence at the waterair interface, which is mostly generated by winds in lakes (Repo et al., 2007; Cole et al., 2010). Gas transfer velocity was calculated using the average wind speed of 3.5 m s⁻¹ measured over

TABLE 1 Summarized results of the three-way ANOVA on physicochemical parameters (plant presence, season, and sampling depth as fixed factors; sampling site as random factor). For TN and TP only, a two-way ANOVA was performed (season and sampling depth as fixed factors; sampling site as random factor).

	рН		Temperature		O_2		CO ₂		CH ₄	
Source	df, residuals	р	df, residuals	р	df, residuals	р	df, residuals	р	df, residuals	р
Plant presence	1, 31	0.0596	1, 31	0.0018	1, 31	<0.001	1, 28	<0.001	1, 26	0.0847
Sampling depth	1, 305	< 0.001	1, 305	0.6804	1, 478	< 0.001	1, 437	< 0.001	1, 471	< 0.001
Season	1, 305	< 0.001	1, 305	< 0.001	1, 478	< 0.001	1, 437	< 0.001	1, 471	0.0550
Plant × Depth	1, 305	< 0.001	1, 305	0.4911	1, 478	< 0.001	1, 437	< 0.001	1, 471	0.0130
Season × Depth	1, 305	< 0.001	1, 305	< 0.001	1, 478	0.1675	1, 437	0.9790	1, 471	0.3187
Plant × Season	1, 305	< 0.001	1, 305	0.1870	1, 478	< 0.001	1, 437	0.0312	1, 471	0.6093
Plant × Season × Depth	1, 305	<0.001	1, 305	0.2377	1, 478	0.9595	1, 437	0.9122	1, 471	0.7920

	NH ₄ +		NO ₃ -		DOC		TN		TP	
	df, residuals	р	df, residuals	р	df, residuals	р	df, residuals	р	df, residuals	р
Plant presence	1, 31	0.4659	1, 31	0.0082	1, 26	<0.001	1,12	_	1, 12	_
Sampling depth	1, 538	< 0.001	1, 519	0.0052	1, 216	0.0667	1, 56	0.0497	1, 56	0.4002
Season	1, 538	< 0.001	1, 519	< 0.001	1, 216	0.0045	1, 56	< 0.001	1, 56	0.0141
Plant × Depth	1, 538	0.0046	1, 519	0.9777	1, 216	0.1326	1, 56	-	1, 56	-
Season × Depth	1, 538	0.0287	1, 519	< 0.001	1, 216	0.9738	1, 56	0.4862	1, 56	0.6519
Plant × Season	1, 538	0.0220	1, 519	< 0.001	1, 216	< 0.001	1, 56	-	1, 56	-
Plant × Season × Depth	1, 538	0.0871	1, 519	0.1509	1, 216	0.8363	1, 56	-	1, 56	-

the lake at all seasons (Bertrin et al., 2017) and the equation of Crusius and Wanninkhof (2003). Fluxes were calculated for CO_2 and CH_4 and then summed for obtaining a total carbon flux: F was then expressed as mg C m $^{-2}h^{-1}$. Calculated fluxes were thus diffusive and did not account for ebullition processes; in our study, CO_2 and CH_4 diffusive fluxes merely served to

compare the dynamics of C with and without plants. Hourly fluxes were averaged and upscaled for each sampling season (90 days each), and then summed to obtain a budget for the growing season of the plants (March to November). Finally, fluxes calculated for vegetated stands were upscaled to the lake's surface covered by invasive plants (1.19 km²), while fluxes calculated in

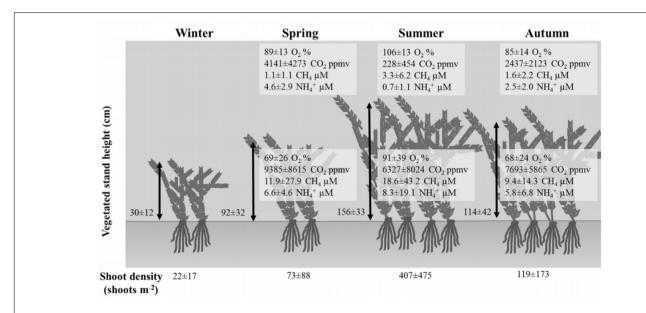


FIGURE 3 Seasonal variation of some physicochemical parameters in function of plant density and space occupation by invasive aquatic plants. Mean \pm SD are reported.

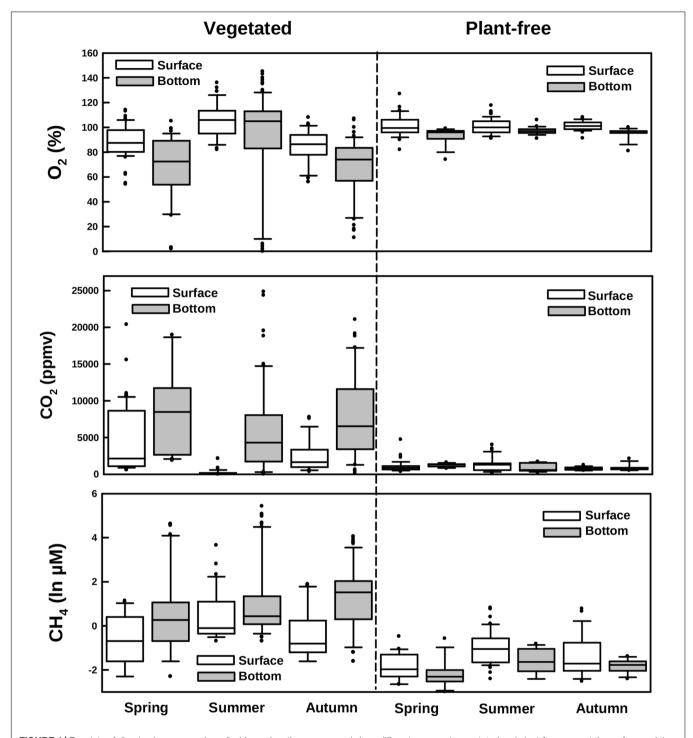


FIGURE 4 | Boxplots of dissolved oxygen, carbon dioxide, and methane measured along different seasons in vegetated and plant-free areas at the surface and the bottom of the water column.

plant-free areas were upscaled to the unvegetated lake's surface $(15.01 \ km^2)$.

Statistical Analyses

We tested the influence of the presence/absence of dense vegetated stands on the biogeochemistry of the water column

by a three-way ANOVA. The presence/absence of vegetated stands (*Plant presence*, two levels: vegetated vs. plant-free areas), season (*Season*, three levels: spring vs. summer vs. autumn) and sampling depth (*Depth*, two levels: surface vs. bottom) were considered as fixed factors, while sampling site (*Site*, 29 levels) was considered as a random factor. When checking

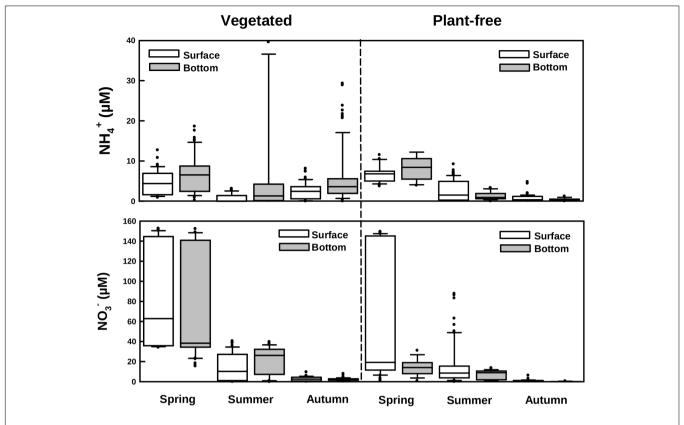


FIGURE 5 | Boxplots of ammonium and nitrate measured along different seasons in vegetated and plant-free areas at the surface and the bottom of the water column.

for analysis of variance assumptions, we found that almost every physicochemical parameter was not normally distributed (Shapiro–Wilk test for normality assumption). Nevertheless, considered the width of the dataset and that homogeneity of variances was always attained (Levene's test for homoscedasticity assumption), we decided not to apply any data transformation. *Post hoc* analyses were performed by Tukey's Honestly Significant Difference (HSD) test.

In order to test the correlation between physicochemical parameters, linear regressions and Pearson correlation coefficients were performed. Statistical analyses were performed with R Program (R – Development Core Team 2018). Mean values are reported with their standard deviation.

RESULTS

Seasonal Vertical Stratification

Water temperature measured in vegetated stands was significantly lower than that measured in plant-free areas irrespective of the season (annual mean 18.7 ± 4.4 and 20.0 ± 4.3 °C, for vegetated and plant-free areas, respectively). At both vegetated and plant-free areas, water temperature varied seasonally (summer higher than spring and autumn; HSD test, p < 0.001) (**Figure 2** and **Table 1**). The vegetated stands were thermally stratified in summer (surface warmer than bottom;

HSD test, p < 0.001), contrary to plant-free sites, which were never stratified. pH differences between vegetated and plant-free sites depended upon the season and the depth (**Figure 2**). At plant-free areas, differences between surface and bottom were significant only during summer (HSD test, p < 0.001), unlike vegetated stands, where the water column was stratified all year around.

Dissolved oxygen and carbon dioxide significantly varied according to the sampling depth and the season at vegetated sites (Table 1; HSD test, p < 0.001), whereas in plant-free areas values were constant along the year and homogenous in the water column (**Figures 3, 4**; HSD test, p < 0.001). At plant-free sites, O_2 averaged 97 \pm 17% and CO_2 averaged 945 \pm 65 ppmv. At vegetated sites, CO₂ was generally much above 400 ppmv and presented significantly higher values than plant-free sites (**Figures 3, 4**; HSD test, p < 0.001). The bottom of the vegetated stands was generally undersaturated: often hypoxic (<50%) and frequently below <20%. Average O₂ values measured at the surface of vegetated stands were <100% in spring and autumn, while in summer they were >100%. In this season, CO2 values measured at the surface of vegetated stands averaged 228 \pm 39 ppmv and reached very low values (down to 8 ppmv). At vegetated stands, DIC mean values were of 0.8 \pm 0.4, 0.6 \pm 0.4, and 0.8 \pm 0.3 mM (surface+bottom pooled data) for spring, summer, and autumn, respectively. At plant-free areas, DIC mean values were of 0.4 ± 0.3 ,

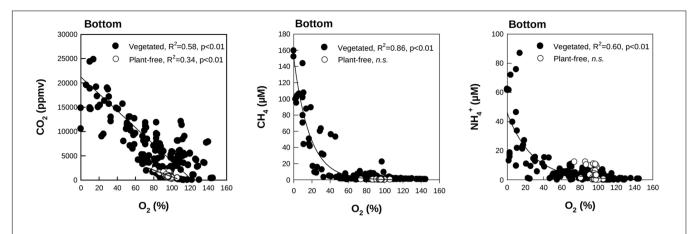


FIGURE 6 | Scatter plots of O₂ and CO₂ (Left), CH₄ (Middle), and NH₄⁺ (Right) measured at the bottom of the vegetated and plant-free areas (seasonal data pooled). Regressions are calculated through a linear model for CO₂, and through an exponential model for CH₄ and NH₄⁺. *n.s.* indicates a not significant relationship.

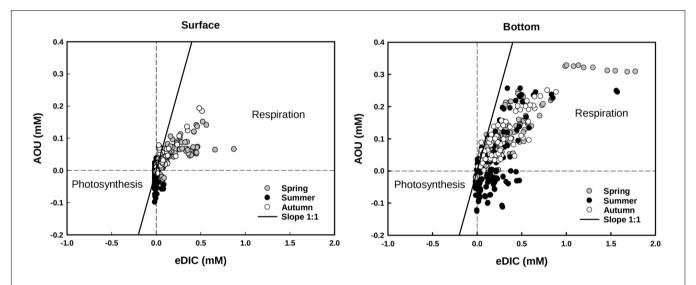


FIGURE 7 Apparent oxygen utilization (AOU) and excess of dissolved inorganic carbon (eDIC) plotted according different seasons at the surface and at the bottom of the vegetated stands. Respiration and remineralization processes are reflected in positive values of AOU and eDIC, whereas the effects of photosynthesis are reflected in negative values. The graphical representation takes inspiration on Dinauer and Mucci (2017).

 0.5 ± 0.1 , and 0.4 ± 0.1 mM for spring, summer, and autumn, respectively.

CH₄ values did not vary seasonally at vegetated neither at plant-free areas (**Figures 3**, **4** and **Table 1**); at vegetated stands, the water column was significantly stratified for CH₄, with mean values of 1.92 \pm 0.91 μ M (from 0.05 to 38.7 μ M) and 13.71 \pm 31.97 μ M (from 0.05 to 227 μ M), measured at the surface and at the bottom, respectively (HSD test, p < 0.001). At the bottom of vegetated stands, values were significantly higher values than at the bottom of plant-free sites (HSD test, p < 0.001), where CH₄ averaged 0.20 \pm 0.06 μ M and 0.19 \pm 0.05 μ M, for the surface and the bottom, respectively. Overall, values at plant-free sites were comprised between 0.05 and 0.67 μ M.

Dissolved inorganic nitrogen varied seasonally, with NO₃⁻ declining from spring to autumn, at both vegetated and plant-free areas. Values were significantly higher at vegetated sites;

nevertheless, no stratification of the water column was detected (Figures 3, 5 and Table 1). At vegetated stands, NO₃⁻ values averaged 78.1 \pm 51.1, 19.5 \pm 14.0, and 2.5 \pm 1.7 μM (surface + bottom pooled data) for spring, summer, and autumn, respectively. At plant-free sites, NO₃⁻ values averaged 20.0 ± 17.8 , 16.4 ± 20.0 , and $0.8 \pm 1.2 \,\mu\text{M}$ (surface + bottom pooled data) for spring, summer, and autumn, respectively. NH₄⁺ values varied seasonally at both vegetated and plantfree sites, with a marked stratification in the vegetated water column (Figures 3, 5 and Table 1). Here, surface values were comprised between 0.01 and 12.7 μ M (mean 2.7 \pm 0.6 μ M), while bottom values were comprised between 0.01 and 86.9 μM (mean 7.0 \pm 4.3 μ M). At plant-free sites, values ranged from 0.1 to 11.5 μ M (mean 3.4 \pm 0.5 μ M) and from 0.1 to 12.0 μ M (mean 3.2 \pm 0.4 μ M), at the surface and at the bottom, respectively.

TABLE 2 | Dissolved organic carbon (DOC), total nitrogen (TN), and total phosphorus (TP) measured along different seasons in vegetated stands and plant-free areas at the surface and at the bottom of the water column (mean \pm SD).

		Vege	tated	Plant-free		
		Surface	Bottom	Surface	Bottom	
DOC (mg L ⁻¹)	Spring	12.3 ± 0.3	12.4 ± 0.5	14.2 ± 1.6	14.9 ± 0.9	
	Summer	13.2 ± 0.4	13.1 ± 0.4	13.9 ± 0.9	14.4 ± 0.9	
	Autumn	13.5 ± 0.5	13.6 ± 0.7	13.4 ± 0.8	13.8 ± 1.2	
TN (mg L^{-1})	Spring	0.7 ± 0.2	0.8 ± 0.2	0.6 ± 0.2	-	
	Summer	0.5 ± 0.1	0.7 ± 0.3	0.6 ± 0.1	-	
	Autumn	1.1 ± 0.1	1.3 ± 0.5	1.2 ± 0.4	-	
TP (mg L^{-1})	Spring	0.06 ± 0.07	0.06 ± 0.06	0.02 ± 0.01	-	
	Summer	0.06 ± 0.04	0.07 ± 0.03	0.02 ± 0.01	-	
	Autumn	0.08 ± 0.09	0.12 ± 0.06	0.06 ± 0.04	-	

In general, CO₂, CH₄, and NH₄⁺ concentrations at the bottom layer of the water column were inversely dependent on O₂ values for vegetated stands (Figure 6), whereas their relationship was never significant for values measured at the surface. In vegetated stands, AOU at the surface ranged from -0.10 (summer) to 0.20 mM (autumn), with mean values comprised between -0.01 ± 0.03 and 0.5 ± 0.5 mM, measured in summer and autumn, respectively. At the bottom, values were comprised between -0.13 (summer) and 0.33 mM (spring), with mean values ranging from 0.02 \pm 0.09 to 0.11 \pm 0.09 mM, measured in summer and spring, respectively. eDIC at the surface ranged from -0.01 (summer and spring) to 0.52 mM (autumn), with mean values comprised between 0.00 \pm 0.02 and 0.17 ± 0.17 mM, measured in summer and spring, respectively. At the bottom, eDIC values ranged between -0.01 (summer and autumn) to 1.78 mM (spring), with mean values ranging from 0.19 ± 0.23 and 0.38 ± 0.35 mM, measured in summer and spring, respectively. The relationship between AOU and eDIC in vegetated stands (Figure 7), evidenced a prevalence of respiration processes at the bottom all year round, while photosynthesis was prevailing during summer at the surface of colonized areas.

For DOC, TN, and TP, values varied seasonally, with no significant differences between surface and bottom values (**Tables 1, 2**). At vegetated stands, DOC values were significantly lower than those measured at plant-free sites at all seasons except in autumn (HSD test, p < 0.001).

Seasonal Nutrients and Carbon Budget

In vegetated stands, the height of the vegetation and the relative proportion of occupation in the water column varied according to the season (one-way ANOVA, p < 0.001, $F_{2,22}$), with relatively short stems in winter and spring, when plants occupied about 44% of the water depth (**Figure 3**), which turned longer and thicker in summer and autumn (56 and 52% of the water depth). In some cases, the vegetated stands occupied 80% of the water column height; shoot density varied between 22 \pm 17 to 407 \pm 475 shoots m $^{-2}$, measured in winter and summer, respectively.

Vegetated stands were mainly constituted by *Egeria densa* (at least 80% of the biomass at each station), whereas *Lagarosiphon major* occurred only in few stations with a much lower biomass. Biomass values, as well as GPP, DD, and NPP, varied seasonally at all stations, with a marked increase in summer and autumn compared to spring and winter (**Table 3A**). Biomass ranged from 46 to 1339 $g_{\rm DW}$ m⁻², measured in winter and summer, respectively. When transforming GPP, DD, and NPP in nutrients uptake, loss, and fixation, respectively, we can estimate that dense vegetated stands fix a positive amount of nutrients, on an annual scale (**Table 3B**). When upscaling those values to the vegetated areas within the lake, on an annual basis, we can estimate that vegetated stands fix 2319 ± 1196 tons C year⁻¹, 97 ± 50 tons N year⁻¹ and 19 ± 10 tons P year⁻¹ during their growth.

Coherently with concentrations measured at the surface of the water column, diffusive carbon fluxes calculated at the waterair interface followed a seasonal pattern (Figure 8). At vegetated stands, the highest values were recorded in spring (2.3 \pm 2.4 mg $C m^{-2} d^{-1}$) and the lowest in summer (0.2 \pm 0.8 mg $C m^{-2} d^{-1}$); at plant-free sites, the highest value was recorded in spring $(0.6 \pm 0.7 \text{ mg C m}^{-2}\text{d}^{-1})$ and the lowest in autumn $(0.2 \pm 0.1 \text{ mg})$ $C m^{-2}d^{-1}$). During 1 year, at the scale of the growing season of the plants (March to November) we can estimate that vegetated stands release $332 \pm 417 \text{ mg C m}^{-2}$, while plant-free areas release 108 ± 94 mg C m⁻². At both vegetated and plant-free sites, the major contribution to diffusive fluxes carbon is given by CO₂ and, only in a minor part, by CH₄. When upscaling to the lake scale, we can estimate that dense vegetated stands emit 396 \pm 489 kg C per growing season, whereas plant-free areas emit, in the same period, an estimated amount of 1622 \pm 1403 kg C.

DISCUSSION

Biogeochemical Functioning in Invasive Macrophyte Stands

The first evidence of our study is that the presence of a massive biomass development of invasive plants generates the stratification of the water column. The thermal and chemical stratification of the water column has been reported in a few studies concerning other submerged aquatic vegetation (Mazzeo et al., 2003; Andersen et al., 2017). Vilas et al. (2017) found that water stratification due to extensive colonization of *Potamogeton* crispus started when plants occupied more than 50% of the water column, which is a value that is overpassed in most of our samplings. Nevertheless, the variability measured within our dataset could be given by episodic wind events disturbance on sediment resuspension and water mixing. Conversely, water stagnation and related extreme values can be attributable to prolonged and extremely calm weather conditions (Søndergaard et al., 1992; Gale et al., 2006). Water stratification/mixing is also dependent on the biomass degree and stand ages of the sites, which can present a variable quantity of organic matter buildup in the sediment and thus influence the degree of respiration and consumption of oxygen (Boros et al., 2011).

The stratification of dissolved oxygen has important cascade effects on the local biogeochemistry, and in particular on

TABLE 3 | (A) Total biomass (measured), gross primary production, decomposition, and net primary production (estimated) for vegetated stands of *E. densa* and *L. major* at different seasons. **(B)** Nutrients mobilization (uptake, calculated from GPP; loss, calculated from DD; fixation, calculated from NPP) within dense mats of *E. densa* and *L. major* at stand and lake scales.

(A)	Total biomass	GPP	DD	NPP g _{DW} m ⁻² d ⁻¹	
	$g_{DW} m^{-2}$	$g_{DW} m^{-2} d^{-1}$	$g_{DW} m^{-2} d^{-1}$		
Spring	319 ± 245	11.7 ± 5.2	-5.2 ± 2.3	6.5 ± 2.9	
Summer	668 ± 414	76.5 ± 38.7	-32.8 ± 16.6	36.4 ± 18.4	
Autumn	567 ± 537	36.9 ± 26.2	-20.1 ± 14.3	16.8 ± 11.9	
Winter	87 ± 50	1.6 ± 1.0	-1.2 ± 0.7	0.4 ± 0.3	

(B)		Carbon g C m ⁻² year ⁻¹	Nitrogen g N m ^{–2} year ^{–1}	Phosphorus g P m ⁻² year ⁻¹
Stand scale	Uptake	4105 ± 2125	171 ± 89	34 ± 18
	Loss	-1920 ± 1007	-80 ± 42	-16 ± 8
	Fixation	1949 ± 1005	81 ± 42	16 ± 8
		tons C year ⁻¹	tons N year ⁻¹	tons P year ⁻¹
Lake scale	Uptake	4885 ± 2528	204 ± 105	41 ± 21
	Loss	-2285 ± 1198	-95 ± 50	-19 ± 10
	Fixation	2319 ± 1196	97 ± 50	19 ± 10

the dynamics of carbon and nitrogen. In the dark bottom of the water column, under a thick layer of stems, plants respiration is not compensated by an equivalent oxygen release (Tavechio and Thomaz, 2003). The elevated heterotrophic respiration rates, filled up by the availability of labile dead biomass, generate here important amounts of DIC. This carbon

is diffused to the water column surface, where it can be emitted toward the atmosphere as CO₂. This process appears to be connected to the seasonal variations in net primary production and biomass decomposition of the plants. Indeed, unlike the plant-free areas, carbon emissions from vegetated stands are accentuated in spring and autumn, and much lower

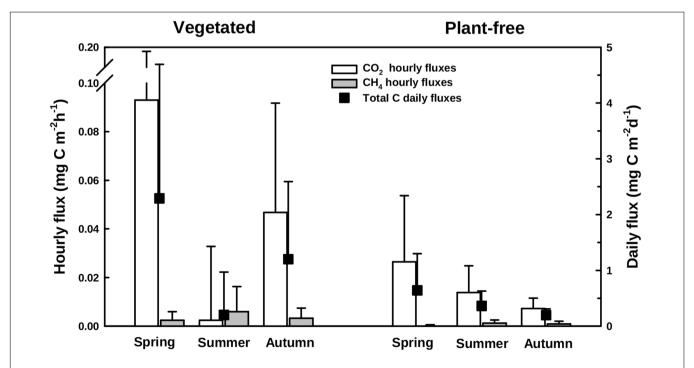


FIGURE 8 | Hourly and total diffusive carbon fluxes (from CO₂ and CH₄) calculated from concentrations measured at the surface of the water column of vegetated and plant-free areas.

in summer. Coherently, the negative eDIC values measured in summer in the euphotic layer above the canopy indicate that this carbon is likely re-utilized by photosynthesis and only partially diffused toward the surface and then toward the atmosphere. In summer, the CO_2 undersaturation measured at the surface indicates indeed a complete sequestration of CO_2 in the water column. This is typical of freshwater systems where the biogeochemical functioning is seasonally determined by the ecophysiology of dense macrophyte mats (Bowes et al., 1979; Wang et al., 2006; Pierobon et al., 2010).

The quantity of DIC present in the whole water column is just satisfactory to support the daily primary production of the plants. Indeed, in summer, plants present a NPP of $36.4 \pm 18.4 \text{ g}_{DW} \text{ m}^{-2} \text{d}^{-1}$, which corresponds to a fixation of 13.1 \pm 6.6 g C m⁻²d⁻¹. If we consider the mean value of 0.6 \pm 0.4 mM DIC measured in summer for the whole water column, for a fixed volume of water having a base of 1 m² and an average height of 2.8 \pm 0.4 m, we can estimate that the water column contains about 20 g C. This quantity is likely entirely consumed in a day by the plants in summer, as the carbon loop constituted by respiration-uptake is very fast and relates of an efficient coupling between bacterial nutrients regeneration and assimilation by plant shoots. Thus, the bottom part of the water column acts as a source of carbon, whereas the canopy of plants at the surface acts as a sink. In spring and autumn, the lower NPP do not allow the sequestration of the whole DIC generated from the organic matter degradation. This approximation is confirmed by the eDIC values, indicating the prevalence of respiration processes in the bottom of the vegetated water column all over the year, and in spring and autumn also at the surface.

oxygen consumption and the settlement of hypoxic/anoxic conditions favor the production and buildup of methane and ammonium. Methanogenic bacteria develop thanks to the availability of dissolved organic matter (DOM) derived from the decomposition of decaying biomass (Zhang et al., 2018). A part of this methane is possibly consumed by aerobic methanotrophy within the canopy of the plants near the surface (Yoshida et al., 2014). However, a large amount of CH₄ is diffused toward the surface of the water column, that contributing to carbon emissions from the vegetated stands. Nevertheless, calculated carbon diffusive fluxes are much lower than those measured in other systems colonized by floating-leaved invasive plants (Pierobon et al., 2010; Ribaudo et al., 2012; Oliveira-Junior et al., 2018). That confirms that, despite the elevated concentrations measured at the bottom of the water column, the CH₄ oxidation and the CO₂ uptake within submerged-leaved plants can significantly reduce the net effect on carbon emissions. Under hypoxic and anoxic conditions, the nitrification process is limited (Seitzinger, 1988), so that NH₄⁺ accumulates in the lower layer of water column. As in the case of CO₂, during summer, NH₄⁺ can be efficiently taken up by dense vegetation. Indeed, a mean value of 6 \pm 13 μM NH₄⁺ measured for the whole water column, corresponds to a quantity of about 0.22 g N for a water column of 2.8 \pm 0.4 m high. This quantity is completely

depleted by primary production, as the corresponding NPP in summer is of 36.4 \pm 18.4 g_{DW} m⁻²d⁻¹, and thus is equivalent to a fixation of 0.5 \pm 0.3 g N m⁻²d⁻¹. Inversely, in spring and autumn, the dissolved nitrogen regenerated from decomposition cannot be wholly exhausted by fixation into biomass.

Biogeochemical Processes From Local to Lake Scale

Invasive species are known to colonize new areas thanks to peculiar ecophysiological adaptations, such as fast growth rates and phenotypic plasticity, and to the availability of resources and space (Riis et al., 2010; Gillard et al., 2017). As pristine conditions, the lake investigated in this study is characterized by low concentrations of phosphorus and nitrogen (Cellamare et al., 2012): furthermore, the total nutrients discharge from the watershed has been reduced during the past decades thanks to the management of rural activities (Buquet et al., 2017). Nevertheless, the extended photoperiod and mild temperatures characterizing the region, coupled to the availability of space and the absence of other canopy-forming hydrophytes, constitute a very favorable unsaturated ecological niche for aquatic weeds to spread. The settlement of invasive hydrophytes in originally oligo-mesotrophic systems is reported elsewhere (Nagasaka, 2004; Mjelde et al., 2012; Bolpagni et al., 2015), that contrasting with the general tendency of the establishment of invasive plants in meso-eutrophic freshwaters (Kelly and Hawes, 2005; Hussner et al., 2009). Our study shows that the presence of such a massive area of primary production and biomass decomposition affects the carbon budget of the whole lake. Indeed, if we extend the carbon diffusive fluxes calculated for vegetated and plant-free areas to their correspondent surface area (1.19 and 15.01 km², respectively), it results that, during their vegetative growth, plant stands release three fold more C per surface area than plant-free sites. Although they cover only 7% of the lake area, plant stands contribute to 20% of the lake carbon emissions and constitute a hotspot of carbon release (Wang et al., 2006). On the opposite, in Lacanau Lake, dense beds formed by aquatic weeds could be responsible for the storage of a part of the nutrients incoming the lake from the catchment area (Reddy et al., 1987; Søndergaard et al., 2003). During the year 2014, the total mass balance of the lake (including inputs from the watershed and the unvegetated sediments) results in a net storage of 67 tons N year⁻¹ and 0.16 tons P year⁻¹ within the lake (Buquet et al., 2017). We here estimate that invasive vegetated stands require more than 200 tons N year⁻¹ and 40 tons P year⁻¹ for their gross primary production, but this quantity is not available in the lake, neither coming from the watershed, neither originating from benthic fluxes in unvegetated areas (Buquet et al., 2017). Concomitantly, the fast renewal (NPP) and decay (DD) of biomass result in the almost total reutilization of the nutrients regenerated from the sediment, and in a small part of nutrients stocked in the sediment, through sediment accretion. In correspondence with vegetated stands, we observe indeed an accumulation of low-density, highly organic fluffy sediments

(Bertrin et al., 2017). The predominance of recycled sedimentary N and P is well known in marine systems for seagrasses growth (Bartoli et al., 1996; Deborde et al., 2008). Carvalho et al. (2005) suggest that due to the rapid decomposition of *Egeria* spp. at high temperatures, a very small exportation of nutrients is expected from its stands to distant regions of the lake. Effectively, DOC measured in vegetated stands being lower than those of plantfree areas, we can expect that a process of priming effect boosts benthic bacterial communities, fueled by the continuous supply of fresh labile plant material, and rapidly degrading organic matter to inorganic compounds (Findlay et al., 1986; Marion and Paillisson, 2003). Bini et al. (2010) also commented that, in dense Egeria spp. vegetated stands, the nutrients regeneration is ephemeral, temporally limited to the vegetative growth of the plants, and spatially restricted to the areas of the lake that are colonized. Our results show that effectively, in summer, this could be the case. Nevertheless, the seasonal investigation performed on water chemistry shows an excess of nutrients during the seasons of slow plant growth. Especially in spring, when nutrients regeneration is elevated and not fully compensated by fixation into biomass, the nutrients export from vegetated to plant-free areas could be possible thanks to a low shoot density allowing the water circulation during strong wind events (Losee and Wetzel, 1993; James and Barko, 1994; Bertrin et al., 2017). In addition, according to the elevated concentrations of TN and TP measured in autumn, fresh organic matter deposition, reduced light and dynamic redox conditions in plant stands would make these areas potential temporary sources of available P for phytoplankton in plant-free areas (Buquet et al., 2017). Unfortunately, the sampling strategy adopted in this study was not designed for, from a spatial and a temporal point of view, detecting any diffusive gradient of nutrients between the vegetated stands and unvegetated areas. Moreover, investigations focusing on the sediments underlying the plants are needed to complete the current knowledge.

CONCLUSION

In this study, we show that, once settled, *Egeria densa* and *Lagarosiphon major* are able to act as ecological engineers and modify the sites they colonize, by keeping a not-limiting nutrients level along the year, thanks to the formation of dense stands where a constant production of labile organic matter stimulates the microbial loop. We here show that in vegetated areas of the

REFERENCES

Abril, G., Bouillon, S., Darchambeau, F., Teodoru, C. R., Marwick, T. R., Tamooh, F., et al. (2015). Technical note: large overestimation of pCO2 calculated from pH and alkalinity in acidic, organic-rich freshwaters. *Biogeosciences* 12, 67–78. doi: 10.5194/bg-12-67-2015

Abril, G., Etcheber, H., Borges, A. V., and Frankignoulle, M. (2000). Excess atmospheric carbon dioxide transported by rivers into the scheldt estuary. C. R. Acad. Sci. IIa. Earth Planet. Sci. 330, 761–768. doi: 10.1016/S1251-8050(00) 00231-7

Andersen, M. R., Kragh, T., and Sand-Jensen, K. (2017). Extreme diel dissolved oxygen and carbon cycles in shallow vegetated lakes. *Proc. Biol. Sci.* 284:20171427. doi: 10.1098/rspb.2017.1427 lake, the whole nutrients level is generally higher than in the rest of the lake, that seasonal fluctuations of oxygen and carbon are intensified and that an impact on the whole-lake ecosystem functioning is possible.

AUTHOR CONTRIBUTIONS

CR, VB, GA, PA, and JT-R conceived and designed the research project. CR, GJ, AJ, and DB collected the field data. All the co-authors commented on and approved the final manuscript.

FUNDING

This work was funded by AEAG (Agence de l'Eau Adour-Garonne), within the conventions #310330122, #310330085, and #310330109, by Irstea (Institut National de Recherche en Sciences et Technologies pour l'Environnement et l'Agriculture), by the Regional Council Nouvelle-Aquitaine (CCRRDT) and by the Regional Research and Development Program (PSDR) within the project AquaVIT and by Université de Bordeaux – CNRS UMR 5805

ACKNOWLEDGMENTS

We would like to thank A. Dutartre for supporting this study. We are also grateful to M. Eon, B. Delest, A. Moreira, and K. Madarassou for nutrients analyses. D. Poirier, J.-L. Keller, S. Moreira, T. Huguet, G. Ducasse, H. Guerreiro, J. Chabanne, J. Vedrenne, I. Halgand, R. Le Barh, J. Gueguen, N. Dagens, Y. Bourguignon, T. Leboucher, C. Assailly, and L. Percaille considerably helped during field and laboratory activities and we sincerely acknowledge them.

SUPPLEMENTARY MATERIAL

The Supplementary Material for this article can be found online at: https://www.frontiersin.org/articles/10.3389/fpls.2018.01781/full#supplementary-material

APPENDIX 1 Dates and hours of sampling at different sites of the Lacanau Lake. The complete physicochemical database is reported.

Bartoli, M., Cattadori, M., Giordani, G., and Viaroli, P. (1996). Benthic oxygen respiration, ammonium and phosphorus regeneration in surficial sediments of the sacca di goro (Northern Italy) and two French coastal lagoons: a comparative study. *Hydrobiologia* 329, 143–159. doi: 10.1007/ BF00034554

Bertrin, V., Boutry, S., Alard, D., Haury, J., Jan, G., Moreira, S., et al. (2018). Prediction of macrophyte distribution: the role of natural versus anthropogenic physical disturbances. Appl. Veg. Sci. 21, 395–410. doi: 10.1111/ avsc.12378

Bertrin, V., Boutry, S., Jan, G., Ducasse, G., Grigoletto, F., and Ribaudo, C. (2017). Effects of wind-induced sediment resuspension on distribution and morphological traits of aquatic weeds in shallow lakes. J. Limnol. 76, 84–96. doi: 10.4081/jlimnol.2017.1678

- Bianchini, I. Jr., Cunha-Santino, M. B., and Peret, A. M. (2008). Oxygen demand during mineralization of aquatic macrophytes from an oxbow lake. *Braz. J. Biol.* 68, 61–67. doi: 10.1590/S1519-69842008000100009
- Bini, L. M., Thomaz, S. M., and Carvalho, P. (2010). Limnological effects of Egeria najas planchon (Hydrocharitaceae) in the arms of Itaipu Reservoir (Brazil, Paraguay). Limnology 11, 39–47. doi: 10.1007/s10201-009-0286-4
- Bolpagni, R., Laini, A., Soana, E., Tomaselli, M., and Nascimbene, J. (2015). Growth performance of *Vallisneria spiralis* under oligotrophic conditions supports its potential invasiveness in mid-elevation freshwaters. *Weed Res.* 55, 185–194. doi: 10.1111/wre.12128
- Boros, G., Søndergaard, M., Takács, P., Vári, Á., and Tátrai, I. (2011). Influence of submerged macrophytes, temperature, and nutrient loading on the development of redox potential around the sediment–water interface in lakes. *Hydrobiology* 665, 117–127. doi: 10.1007/s10750-011-0609-4
- Bowes, G., Holaday, A. S., and Haller, W. T. (1979). Seasonal variation in the biomass, tuber density and photosynthetic metabolism of hydrilla in three Florida lakes. *J. Aquat. Plant Manag.* 17, 61–65.
- Buquet, D., Anschutz, P., Charbonnier, C., Rapin, A., Sinays, R., Canredon, A., et al. (2017). Nutrient sequestration in Aquitaine lakes (SW France) limits nutrient flux to the coastal zone. J. Sea Res. 130, 24–35. doi: 10.1016/j.seares. 2017.04.006
- Carrillo, Y., Guarín, A., and Guillot, G. (2006). Biomass distribution, growth and decay of *Egeria densa* in a tropical high-mountain reservoir (NEUSA, Colombia). *Aquat. Bot.* 85, 7–15. doi: 10.1016/j.aquabot.2006.01.006
- Carvalho, P., Thomaz, S. M., and Bini, L. M. (2005). Effects of temperature on decomposition of a potential nuisance species: the submerged aquatic macrophyte *Egeria najas* planchom (Hydrocharitaceae). *Braz. J. Biol.* 65, 51–60. doi: 10.1590/S1519-69842005000100008
- Cellamare, M., Morin, S., Coste, M., and Haury, J. (2012). Ecological assessment of French Atlantic lakes based on phytoplankton, phytobenthos and macrophytes. *Environ. Monit. Assess.* 184, 685–708. doi: 10.1007/s10661-011-2295-0
- Cole, J. J., Bade, D. L., Bastviken, D., Pace, M. L., and Van de Bogert, M. (2010). Multiple approaches to estimating air-water gas exchange in small lakes. *Limnol. Oceanogr. Meth.* 8, 285–293. doi: 10.4319/lom.2010.8.285
- Crooks, J. A. (2002). Characterizing ecosystem-level consequences of biological invasions: the role of ecosystem engineers. *Oikos* 97, 153–166. doi: 10.1034/j. 1600-0706.2002.970201.x
- Crusius, J., and Wanninkhof, R. (2003). Gas transfer velocities measured at low wind speed over a lake. *Limnol. Oceanogr.* 48, 1010–1017. doi: 10.4319/lo.2003. 48.3.1010
- Deborde, J., Abril, G., Mouret, A., Jézéquel, D., Thouzeau, G., Clavier, J., et al. (2008). Effects of seasonal dynamics in a *Zostera noltii* meadow on phosphorus and iron cycles in a tidal mudflat (Arcachon Bay, France). *Mar. Ecol. Prog. Ser.* 355, 59–71. doi: 10.3354/meps07254
- Dinauer, A., and Mucci, A. (2017). Spatial variability in surface-water pCO2 and gas exchange in the world's largest semi-enclosed estuarine system: st. Lawrence Estuary (Canada). *Biogeosciences* 14, 3221–3237. doi: 10.5194/bg-14-3221-2017
- Findlay, S., Carlough, L., Crocker, M. T., Gill, H. K., Meyer, J. L., and Smith, P. J. (1986). Bacterial growth on macrophyte leachate and fate of bacterial production. *Limnol. Oceanogr.* 31, 1335–1341. doi: 10.4319/lo. 1986.31.6.1335
- François, Y. (1948). Recherches sur l'hydrobiologie piscicole des étangs des landes -L'étang de lacanau. Annales de la Station Centrale d'Hydrobiologie Appliquée 160, 129–142.
- Gale, E., Pattiaratchi, C., and Ranasinghe, R. (2006). Vertical mixing processes in intermittently closed and open lakes and lagoons, and the dissolved oxygen response. *Estuar. Coast. Shelf Sci.* 69, 205–216. doi: 10.1016/j.ecss.2006.04.013
- Gillard, M., Thiébaut, G., Deleu, C., and Leroy, B. (2017). Present and future distribution of three aquatic plants taxa across the world: decrease in native and increase in invasive ranges. *Biol. Invasions* 19, 2159–2170. doi: 10.1007/s10530-017-1428-y
- Haramoto, T., and Ikusima, I. (1988). Life cycle of *Egeria densa* planch., an aquatic plant naturalized in Japan. *Aquat. Bot.* 30, 389–403. doi: 10.1016/0304-3770(88) 90070-8
- Havel, J. E., Kovalenko, K. E., Thomaz, S. M., Amalfitano, S., and Kats, L. B. (2015). Aquatic invasive species: challenges for the future. *Hydrobiology* 750, 147–170. doi: 10.1007/s10750-014-2166-0

- Hussner, A., Van de Weyer, K., Gross, E., and Hilt, S. (2009). Comments on increasing number and abundance of non-indigenous aquatic macrophyte species in Germany. *Weed Res.* 50, 519–526. doi: 10.1111/j.1365-3180.2010.
- James, W. F., and Barko, J. W. (1994). Macrophyte influences on sediment resuspension and export in a shallow impoundment. *Lake Res. Manag.* 10, 95–102. doi: 10.1080/07438149409354180
- Johnson, J. A., and Newman, R. M. (2011). Comparison of two methods for sampling biomass of aquatic plants. J. Aquat. Plant Manage. 49, 1–8.
- Kelly, D. J., and Hawes, I. (2005). Effects of invasive macrophytes on littoral-zone productivity and foodweb dynamics in a New Zealand high-country lake. J. N. Am. Benthol. Soc. 24, 300–320. doi: 10.1899/03-097.1
- Liss, P. S., and Slater, P. G. (1974). Flux of gases across the air-sea interface. *Nature* 247, 181–184. doi: 10.1038/247181a0
- Losee, R. F., and Wetzel, R. C. (1993). Littoral flow rates within and around submersed macrophyte communities. *Freshw. Biol.* 29, 7–17. doi: 10.1111/j. 1365-2427.1993.tb00739.x
- Madsen, J. D., Chambers, P. A., James, W. F., Koch, E. W., and Westlake, D. F. (2001). The interaction between water movement, sediment dynamics and submersed macrophytes. *Hydrobiology* 444, 71–84. doi: 10.1023/A: 1017520800568
- Marion, L., and Paillisson, J. M. (2003). A mass balance assessment of the contribution of floating-leaved macrophytes in nutrient stocks in an eutrophic macrophyte-dominated lake. *Aqut. Bot.* 75, 249–260. doi: 10.1016/S0304-3770(02)00177-8
- Mazzeo, N., Rodríguez-Gallego, L., Kruk, C., Meerhoff, M., Gorga, J., Lacerot, G., et al. (2003). Effects of Egeria densa Planch. beds on a shallow lake without piscivorous fish. Hydrobiology 506, 591–602. doi: 10.1023/B:HYDR. 0000008571.40893.77
- Mjelde, M., Lombardo, P., Berge, D., and Johansen, S. W. (2012). Mass invasion of non-native *Elodea canadensis* michx. in a large, clear-water, species-rich Norwegian lake – impact on macrophyte biodiversity. *Ann. Limnol. Int. J. Lim.* 48, 225–240. doi: 10.1051/limn/2012016
- Moreira, S., Laplace-Treyture, C., Eon, M., and Jan, G. (2015). Rapport D'activité du Suivi Scientifique des Plans D'eau de Carcans-Hourtin, Lacanau, Cazaux-Sanguinet et Parentis-Biscarrosse: Année 2015. Atibaia: CemOA, 106.
- Nagasaka, M. (2004). Changes in biomass and spatial distribution of *Elodea nuttalii* (Planch.) St. John, an invasive submerged plant, in oligomesotrophic Lake Kizaki from 1999 to 2002. *Limnology* 5, 129–139. doi: 10.1007/s10201-004-0120-2
- Oliveira-Junior, E. S., Tanga, Y., van den Berg, S. J. P., Cardoso, S. J., Lamers, L. P. M., and Kosten, S. (2018). The impact of water hyacinth (*Eichhornia crassipes*) on greenhouse gas emission and nutrient mobilization depends on rooting and plant coverage. *Aquat. Bot.* 145, 1–9. doi: 10.1016/j.aquabot.2017. 11.005
- Pierobon, E., Bolpagni, R., Bartoli, M., and Viaroli, P. (2010). Net primary production and seasonal CO2 and CH4 fluxes in a *Trapa* natans L. meadow. J. Limnol. 69, 225–234. doi: 10.4081/jlimnol. 2010.225
- Racchetti, E., Bartoli, M., Ribaudo, C., Longhi, D., Brito, L. E. Q., Naldi, M., et al. (2010). Short term changes in pore water chemistry in river sediments during the early colonization by *Vallisneria spiralis*. *Hydrobiologia* 652, 127–137. doi: 10.1007/s10750-010-0324-6
- Reddy, K. R., Tucker, J. C., and DeBusk, W. F. (1987). The role of Egeria in removing nitrogen and phosphorus from nutrient enriched waters. J. Aquat. Plant Manag. 25, 14–19.
- Repo, E., Huttunen, J. T., Naumov, A. V., Chichulin, A. V., Lapshina, E. D., Bleuten, W., et al. (2007). Release of CO₂ and CH₄ from small wetland lakes in western Siberia. *Tellus B Chem. Phys. Meteorol.* 59, 788–796. doi: 10.1111/j.1600-0889. 2007.00301.x
- Ribaudo, C., Bartoli, M., Longhi, D., Castaldi, S., Neubauer, S. C., and Viaroli, P. (2012). CO₂ and CH₂ fluxes across a *Nuphar lutea* (L.) Sm. stand. *J. Limnol.* 71, 200–210. doi: 10.4081/mnol.2012.e21
- Ribaudo, C., Bartoli, M., Racchetti, E., Longhi, D., and Viaroli, P. (2011). Seasonal fluxes of O2, DIC and CH4 in sediments with *Vallisneria spiralis*: indications for radial oxygen loss. *Aquat. Bot.* 94, 134–142. doi: 10.1016/j.aquabot. 2011.01.003

- Ribaudo, C., Bertrin, V., Jan, G., Anschutz, P., and Abril, G. (2017).

 Benthic production, respiration and methane oxidation in *Lobelia dortmanna* lawns. *Hydrobiologia* 784, 21–34. doi: 10.1007/s10750-016-2
- Riis, T., Lambertini, C., Olesen, B., Clayton, J. S., Brix, H., and Sorrell, B. K. (2010). Invasion strategies in clonal aquatic plants: are phenotypic differences caused by phenotypic plasticity or local adaptation? *Ann. Bot.* 106, 813–822. doi: 10.1093/aob/mcq176
- Sander, R. (1999). Compilation of Henry's Law Constants for Inorganic and Organic Species of Potential Importance in Environmental Chemistry. Available at: http:// www.henrys-law.org/henry.pdf
- Seitzinger, S. P. (1988). Denitrification in freshwater and coastal marine ecosystems: ecological and geochemical significance. *Limnol. Oceanogr.* 33, 702–724. doi: 10.4319/lo.1988.33.4part2.0702
- Søndergaard, M., Jensen, J. P., and Jeppesen, E. (2003). Role of sediment and internal loading of phosphorus in shallow lakes. *Hydrobiologia* 506, 135–145. doi: 10.1023/B:HYDR.0000008611.12704.dd
- Søndergaard, M., Kristensen, P., and Jeppesen, E. (1992). Phosphorus release from resuspended sediment in the shallow and wind-exposed Lake Arreso, Denmark. *Hydrobiologia* 228, 91–99. doi: 10.1007/ BF00006480
- Strayer, D. L. (2010). Alien species in fresh waters: ecological effects, interactions with other stressors, and prospects for the future. *Freshw. Biol.* 55, 152–174. doi: 10.1111/j.1365-2427.2009.02380.x
- Suzuki, M. S., Fonseca, M. N., Esteves, B. S., and Chagas, G. G. (2015). Decomposition of *Egeria densa* planchon (Hydrocharitaceae) in a well oxygenated tropical aquatic ecosystem. *J. Limnol.* 74, 278–285.
- Tavechio, W. L. G., and Thomaz, S. M. (2003). Effects of light on the growth and photosynthesis of *Egeria najas* planchon. Braz. arch. *Biol. Technol.* 46, 203–209. doi: 10.1590/S1516-89132003000200011
- Urban, R. A., Titus, J. E., and Zhu, W.-X. (2006). An invasive macrophyte alters sediment chemistry due to suppression of a native isoetid. *Oecologia* 148, 455–463. doi: 10.1007/s00442-006-0393-4

- Vilas, M. P., Marti, C. L., Adams, M. P., Oldham, C. E., and Hipsey, M. R. (2017). Invasive macrophytes control the spatial and temporal patterns of temperature and dissolved oxygen in a shallow lake: a proposed feedback mechanism of macrophyte loss. Front. Plant Sci. 8:2097. doi: 10.3389/fpls. 2017/02097
- Wang, H., Lu, J., Wang, W., Yang, L., and Yin, C. (2006). Methane fluxes from the littoral zone of hypereutrophic Taihu Lake, China. J. Geophys. Res. 111:D17109. doi: 10.1029/2005/D006864
- Wetzel, R. G. (1992). Wetlands as metabolic gates. *J. Great Lakes Res.* 18, 529–532. doi: 10.1016/S0380-1330(92)71320-3
- Yarrow, M., Marin, V. H., Finlayson, M., Tironi, A., Delgado, L. E., and Fischer, F. (2009). The ecology of *Egeria densa* planchon (Liliopsida: Alismatales): a wetland ecosystem engineer? revista chilena de historia natural. 82, 299–313.
- Yoshida, N., Iguchi, H., Yurimoto, H., Murakami, A., and Sakai, Y. (2014). Aquatic plant surface as a niche for methanotrophs. *Front. Microbiol.* 5:30. doi: 10.3389/fmicb.2014.00030
- Zhang, L., Zhang, S., Lv, X., Qiu, Z., Zhang, Z., and Yan, L. (2018). Dissolved organic matter release in overlying water and bacterial community shifts in biofilm during the decomposition of Myriophyllum verticillatum. Sci. Total Environ. 633, 929–937. doi: 10.1016/j.scitotenv.2018.03.275

Conflict of Interest Statement: The authors declare that the research was conducted in the absence of any commercial or financial relationships that could be construed as a potential conflict of interest.

Copyright © 2018 Ribaudo, Tison-Rosebery, Buquet, Jan, Jamoneau, Abril, Anschutz and Bertrin. This is an open-access article distributed under the terms of the Creative Commons Attribution License (CC BY). The use, distribution or reproduction in other forums is permitted, provided the original author(s) and the copyright owner(s) are credited and that the original publication in this journal is cited, in accordance with accepted academic practice. No use, distribution or reproduction is permitted which does not comply with these terms.