

Clustering Algorithm in ILWIS GIS for Classification of Landsat TM Scenes (Mecsek Hills Region, Hungary)

Polina Lemenkova, István Elek

▶ To cite this version:

Polina Lemenkova, István Elek. Clustering Algorithm in ILWIS GIS for Classification of Landsat TM Scenes (Mecsek Hills Region, Hungary). 3rd International Conference 'Geosciences and Environment'. Near-Surface Geophysics, May 2012, Belgrade, Serbia. Geosciences and Environment The 3rd International Professional Conference, 2012, 10.13140/RG.2.2.36448.74244. hal-01972872

HAL Id: hal-01972872 https://hal.science/hal-01972872

Submitted on 11 Jan2019

HAL is a multi-disciplinary open access archive for the deposit and dissemination of scientific research documents, whether they are published or not. The documents may come from teaching and research institutions in France or abroad, or from public or private research centers. L'archive ouverte pluridisciplinaire **HAL**, est destinée au dépôt et à la diffusion de documents scientifiques de niveau recherche, publiés ou non, émanant des établissements d'enseignement et de recherche français ou étrangers, des laboratoires publics ou privés.



Distributed under a Creative Commons CC0 - Public Domain Dedication 4.0 International License

Dresden University of Technology, Institute for Cartography (Germany); Eötvös Loránd University (ELTE), Institute of Cartography, (Budapest, Hungary) Contact 🖂 : Polina.Lemenkova@mailbox.tu-dresden.de This poster is made using LATEX

SUMMARY

Current research has been performed at Eötvös Loránd University, Institute of Cartography. - RESEARCH EMPHASIS: application of clustering spatial analysis of the open source ILWIS GIS. - RESEARCH AIM: agricultural mapping of land cover types: south-west Hungary, Mecsek Hills. - RESEARCH PROCESS: Landsat TM scenes were classified into different land use types: natural vegetation coverage, anthropogenic areas and agricultural fields, sub-divided to various crop types. • RESEARCH OUTPUT: three independent agricultural thematic maps of land cover types for years

TECHNISCHE UNIVERSITÄT

1992, 1999 and 2006, created in ILWIS GIS.

STUDY AREA

Mec-'I'he located in study area **1S** south-western Hun-Hills region, sek $(45 \circ 00' \text{N}-47 \circ 00' \text{N}; 17 \circ 00' \text{E}-19 \circ 00' \text{E})$ gary



Environmental characteristics of the region:

- high land heterogeneity - mixed vegetation types - complex landscape structure - intense agricultural land use - high environmental value

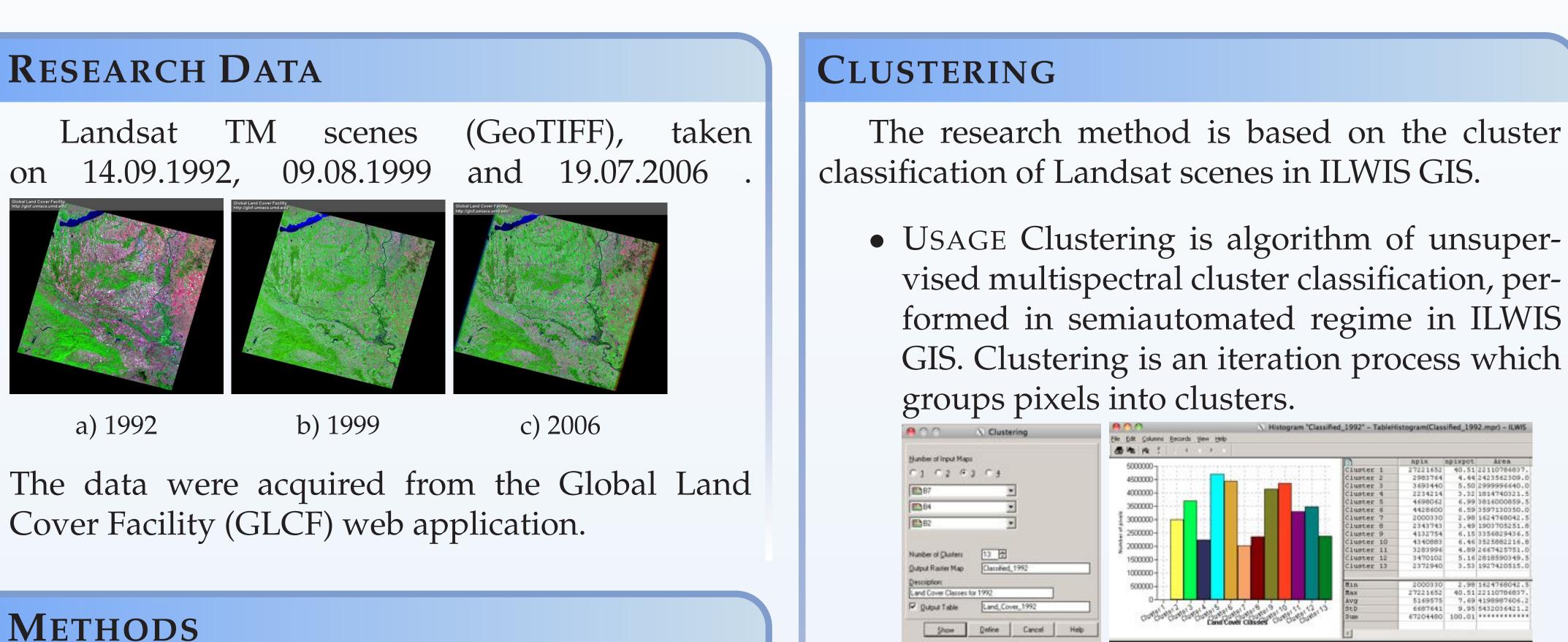
The region is used for intensive agricultural works. The land cover types in the current area are: 1) winter wheat

2) spring barley

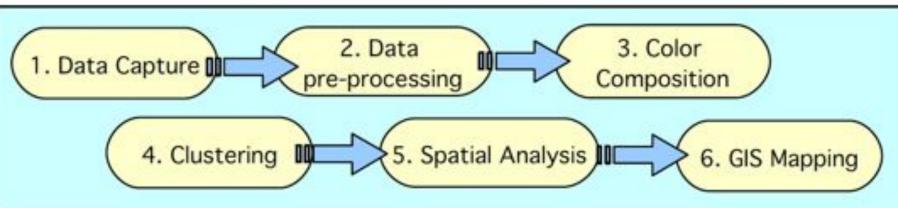
- 3) maize for ensilage
- 4) maize 5) sugar beet
- 6) potato 7) other crops
- 8) not agricultural areas
- 9) oak and beech forests
- 10) shrubland 11) water areas
- 12)grassland 13) other land cover types.



CLUSTERING ALGORITHM IN ILWIS GIS FOR CLASSIFICATION OF LANDSAT TM SCENES (MECSEK HILLS REGION, HUNGARY) LEMENKOVA POLINA & ELEK ISTVÁN



The research methodology is based on cluster classification algorithm available in ILWIS GIS. The work is organized in several research steps summarized in the research workflow:



The research area was classified into a set of land cover categories, labeled to following land units: 1) winter wheat 2) spring barley, 3) maize 4) sugar beet 5) maize for ensilage 6) oak and beech forests 7) potato 8) other crops 9) shrubland 10) water 11) not agricult. areas 12) grassland 13) other land cover types

Field crops (e.g. maize, winter wheat) were detected on the images. The species with unclear nature of crop or not easily recognized were defined as 'other crops'. A Google Earth aerial imagery was used for visual control inspection.

Once all clusters are grouped, the layout was created using representation palette defined in the domain 'Land Cover Types. The research results in 3 maps of land cover types for 1992, 1999 and 2006.

Clustering method can be applied for other agricultural areas, since it enables objective classification in regions with high land heterogeneity and complex landscape structure.


ACKNOWLEDGEMENT

We thankfully acknowledge financial support of the current research, provided by the Balassi Institute, HSB (Hungarian State Scholarship Border), Budapest, Hungary. Reference # MÖB/154-2/2011 (Scholarship type B)

vised multispectral cluster classification, performed in semiautomated regime in ILWIS GIS. Clustering is an iteration process which

a) Clustering menu, b) Histogram of land cover *classes*, 1992.

• PRINCIPLE Clustering is based on principle of spectral distinguishability of digital cells. The Digital Numbers (DNs) of pixels create unique spectral signatures for various objects. Clustering extracts info on pixels and analyzes similarity of their DNs. Pixels with similar value of DNs are assigned to thematic categories (clusters). The grouping is done according to pixels' similarity, which is larger within a group than among other groups.

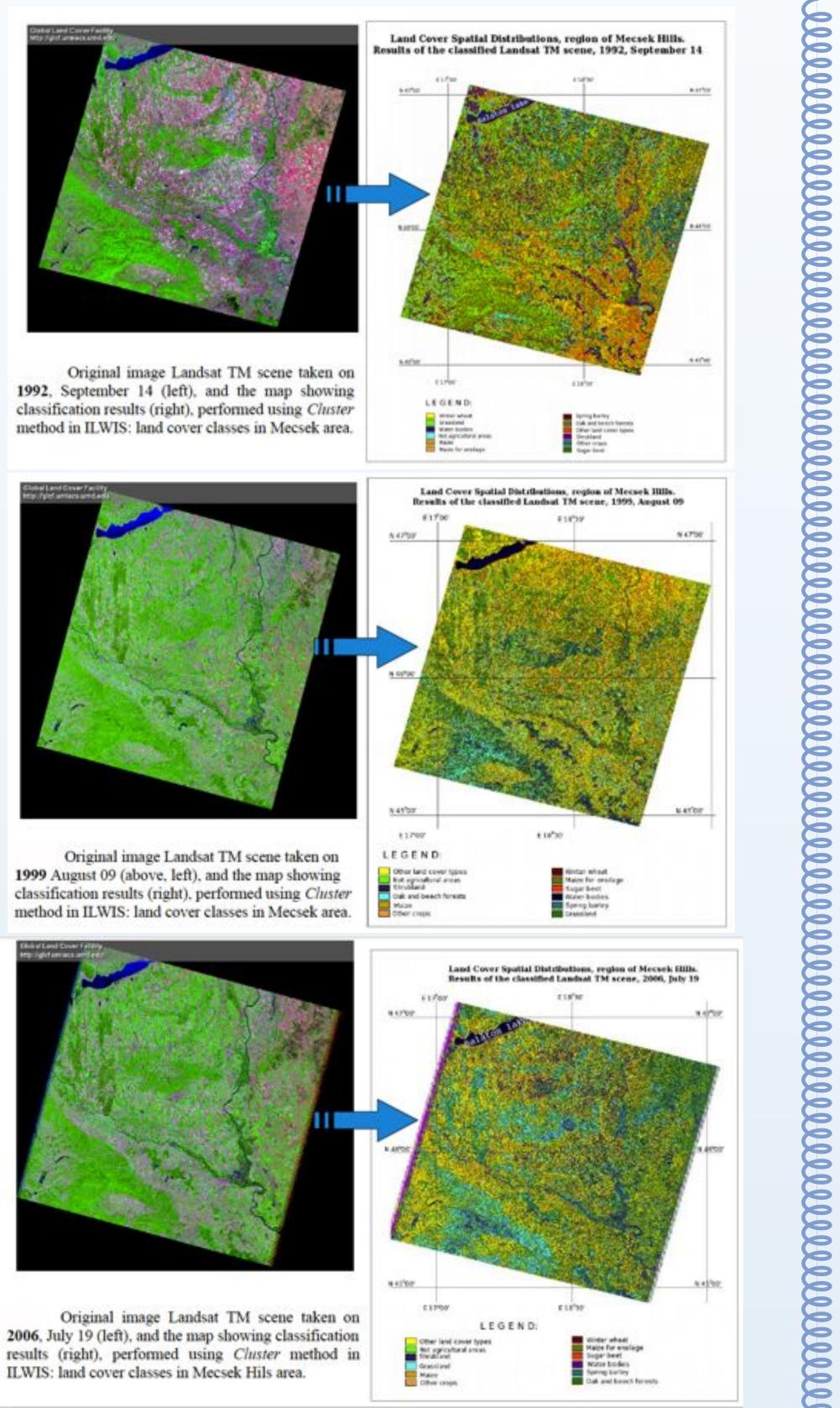


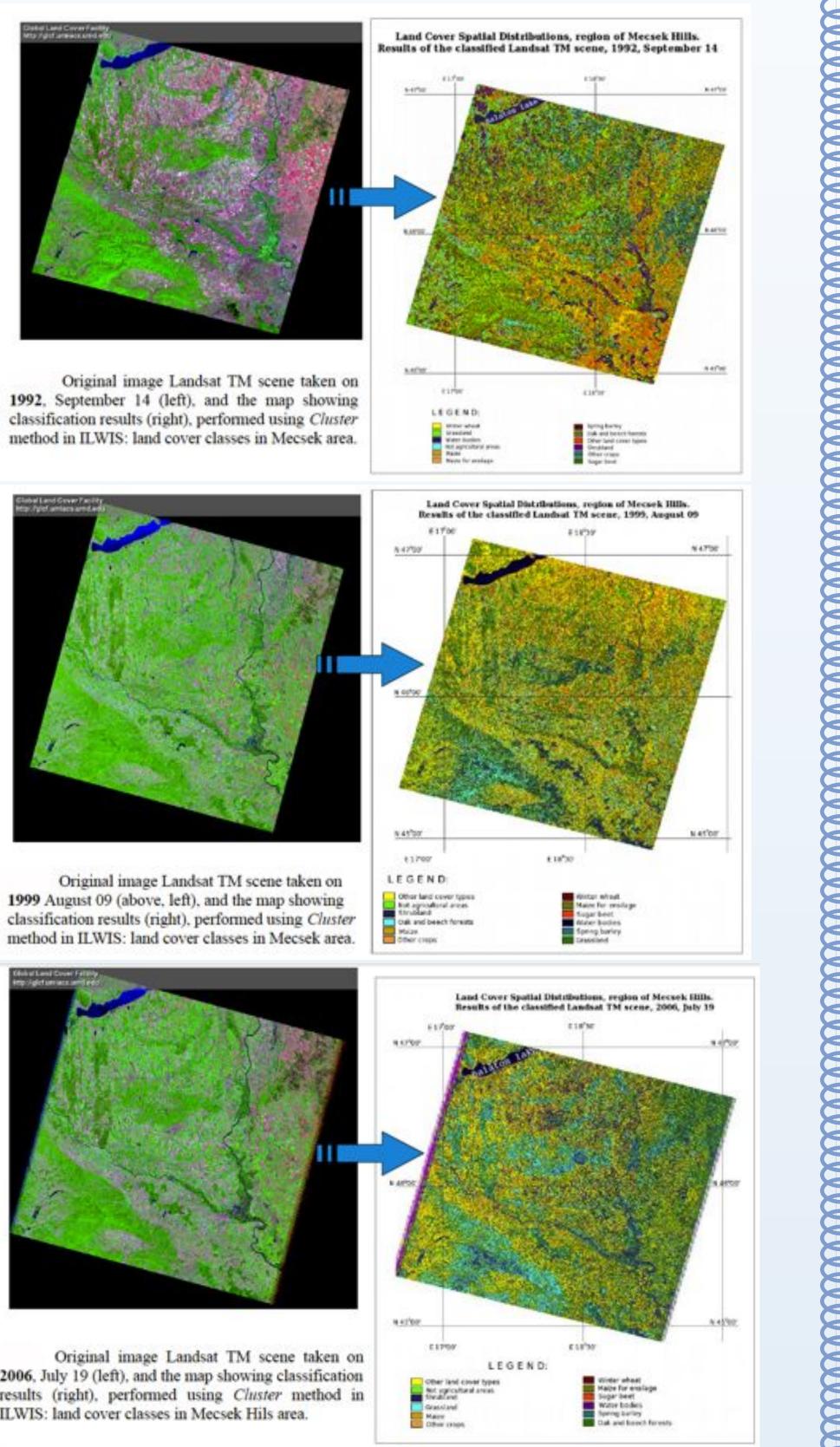
Patterns of various land cover types. Fragment of Landsat TM color composite, ILWIS GIS menu

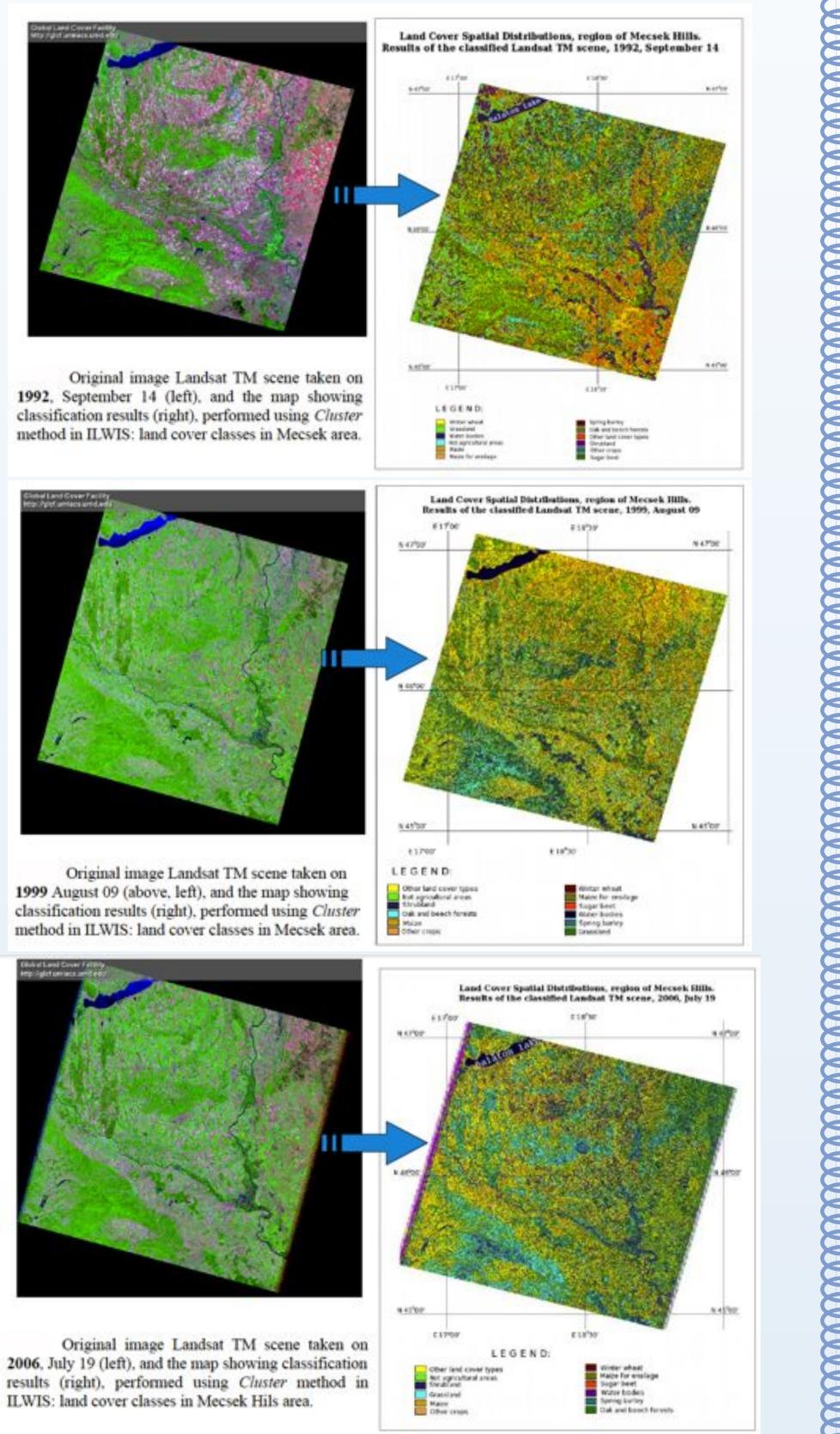
• ADVANTAGES Clustering is objective technique, useful in situations when fieldwork is not available. It enables to avoid misclassified pixels and ignore external factors (e.g. atmospheric conditions), which significantly facilitates spatial analysis of the images.

RESULTS

00000







REFEREN	
1.	Csornai G Gy., Lászl Remote Se support to
2.	Jensen, J.R Edition. IS
3.	Julien Y., S ral Landsa Journal of
4.	Knorn J., mapping Remote Se
5.	Wulder M Loveland cover mor



NCES

G, Wirnhardt Cs., Suba Zs., Nádor G., Tikász L., Martinovich L., Kocsis A., Zelei ló I., Bognárornai E. 2008. Cropmon: Hungarian Crop Production Forecast by Sensing. ISPRS Archives XXXVI-8/W48 Workshop proceedings: Remote sensing to crop yield forecast and area estimates.

R. 2007. Remote Sensing of the Environment: An Earth Resource Perspective, 2nd SBN-10: 0131889508. Prentice-Hall, Inc.: Upper Saddle River, New Jork.

Sobrino J.A., Jiménez-Munoz J.-C. 2011. Land use classification from multitempoat imagery using the Yearly Land Cover Dynamics (YLCD) method. International Applied Earth Observation and Geoinformation 13, 711-720.

Rabe A., Radeloff V.C., Kuemmerle T., Kozak J., Hostert P. 2009. Land cover of large areas using chain classification of neighboring Landsat satellite images. ensing of Environment 113, 957-964.

., White J.C., Goward S.N., Masek J.G., Irons J.R., Herold M., Cohen W.B. T.R., Woodcock C.E. 2008. Landsat continuity: Issues and opportunities for land nitoring. Remote Sensing of Environment 112, 955-969.