

Flat cross country comparison of WP3 individual reports

Francois Bonnieux, Douadia Bougherara, Yann Desjeux, Pierre Dupraz, Karine Latouche, Jean Christophe Paoli, Caroline Tafani

▶ To cite this version:

Francois Bonnieux, Douadia Bougherara, Yann Desjeux, Pierre Dupraz, Karine Latouche, et al.. Flat cross country comparison of WP3 individual reports. [Contract] ITAES WP3 D3 P1-3, FP7. 2005, 69 p. hal-01939971

HAL Id: hal-01939971 https://hal.science/hal-01939971

Submitted on 29 Nov 2018

HAL is a multi-disciplinary open access archive for the deposit and dissemination of scientific research documents, whether they are published or not. The documents may come from teaching and research institutions in France or abroad, or from public or private research centers. L'archive ouverte pluridisciplinaire **HAL**, est destinée au dépôt et à la diffusion de documents scientifiques de niveau recherche, publiés ou non, émanant des établissements d'enseignement et de recherche français ou étrangers, des laboratoires publics ou privés.

SIXTH FRAMEWORK PROGRAMME PRIORITY 8 Policy-Oriented Research



SPECIFIC TARGETED RESEARCH PROJECT n°SSPE-CT-2003-502070

Integrated Tools to design and implement Agro Environmental Schemes

Document number: ITAES WP3 D3 P1-3

Flat cross country comparison of WP3 individual reports

Authors: Bonnieux F¹., Bougherara D¹., Desjeux Y¹., Dupraz P¹., Latouche K¹., Paoli J-C²., Tafani C².

Authors' Institution: ¹ INRA-ESR, Rennes, ² INRA-SAD, Corte

Abstract:

This flat report provides an overview of the ten individual reports that present the case studies. It gives the most comprehensive coverage of all materials and emphasises similarities and differences among case studies. All informations contained in this report comes from individual reports..

The flat cross country comparison is a companion of the consolidated report (WP3 D10 P1) and is organised into five sections. The First Section outlines background information on the case studies. The Second Section presents the Agri Environmental Schemes (AESs) and gives an overview of institutional settings. Section Three focuses on the disigning period while Section Four deals with enforcement issues. Finally, Section Five addresses the environmental impacts; it integrates the outcome of the mid term evaluation.

Additional information on institutional settings is given in a specific appendix.

Date: june 2005

Introduction

The first step of the project ITAES is a comprehensive comparison of case-study areas in order to link institutional and contractual arrangements with farmers' uptake and the total cost of AESs, including administrative costs. Indeed, AESs with the same targets are implemented in very different institutional settings and may lead to contrasted environmental and economic outcomes.

The case studies constitutes the empirical basis of the first main objective of ITAES: "the construction of an integrated tool to analyse the interaction between the institutional process and the environmental outcome".

Out of the four related operational objectives, they aim at the first one: "Comparison of nine case-study regions, illustrating success stories as well as failures, during the first year of the project. These case studies will provide the basic data to develop both the institutional analysis and the environmental assessment of AESs. Interviews with policy-makers, administrators and different stakeholders as well as the material provided by relevant documents, available statistical data and the RDR mid-term evaluation will be fully used, in the different participant countries".

The flat cross country comparison is the last step before achieving the consolidated report, which will be a major input for the construction of indicators within respectively WP4 and WP5. Its objective is to give the more handable and comprehensive view of differences or/and common points among case studies and among the main topics of the individual reports : agri environemental local realities, institutionals aspects throughout the disigning process of AES, institutional aspects thoughout the implementation of AES, and then the environmental impacts of AES

All data used to fill the flat cross comparison were taken out of the WP3 individual case-study reports. Generally, when there is a special classification used in the tables in order to put in evidence a peculiar issue, it is precised how it was chosen.

This introductory table shows the basic characteristics of case-studies. The general purpose here is to have an idea on homogeneity or heterogeneity of case-studies.

Table 1: Reasons of case studies selection

Country	France	Italy	Italy	Netherlands	England	Ireland	Finland	Belgium	Germany	Czech republic
Case	Basse	Emilia	Veneto	Friesland	North	Ireland	Finland	Flanders	Brandenburg	Czech republic
study	Normandie	Romagna			East				_	_
Nuts	Nuts 2	Nuts 2	Nuts 2	Nuts 2	Nuts 1	Nuts 1	Nuts 1	Nuts 1	Nuts 1	Nuts 1
level										
Reason	-Same menu of	-Varied	Administrative	-Level of	-High	-Nuts of	-AESs	-Level of design,	-Every farmer of	-It was a
of the	AESs is	environments,	institutional unit	implementation	value	design,	applicable	implementation,	a Nuts1 region	centralised state
selection	proposed.	application	for	of AESs	landscape	budget	throughout the	monitoring and	faces the same	till 2001
	-Nuts level of	possible of	implementation	-Many different	-Different	contracting	whole country	evaluation of AESs	menu of AESs	-Programming,
	monitoring,	many AESs		types of Dutch	farming	and control of	and open to all	-Connection of	-Good	prioritising,
	control &	-Good		AESs in small	types	AESs	farmers	UGhent in Flanders	availability of	designing and
	assesment	connections of		area	-Region				statistical data	implementing
	-Statistical	University		-Since 94,	well					AES is still
	data	and statistical		introduction of a	covered by					centralised after
	-Good	data		new policy	AESs.					2001.
	connections of	-Nuts of		instrument						
	INRA-Rennes	monitoring								
	with									
	stakeholders									

<u>Comment:</u> Almost all Nuts levels were chosen because they correspond to region in which farmers face the same menu of AESs. Generally, it is the Nuts level at which AESs are designed and implemented. In addition, there is a number of existing relationships between research partners and local actors of the Nuts level case-studies.

Part I: Local realities and Agri environmental characteristics

This section presents the determinants of social demand for AES potential outcomes, the determinants of farmers' environmental supply, and the relevant aspects of the regional institutions.

1.1 Demographic and economic characterisation

The purpose of this table is to overview the share of different sectors in employment, and to get a first idea of the economical level of casestudies.

Country	France	Germany	England	Netherlands	Italy	Italy	Belgium	Ireland	Finland	Czech Republic
Case study	Basse Normandie	Brandenburg	North East	Friesland	Emilia Romagna	Veneto	Flanders	Ireland	Finland	Czech Republic
Size of the area (km)	17 589	29 476	8 592	5 741	22 125	18 000	13 552	69 689	338 000	78 866
Population	1 422 193	2 574 521	2 516 500	640 000	3 981 146	4 500 000	5 995 554	3 917 203	5 200 000	10 203 269
UAA (km ²)	12 641	13 391	5 819	2 305	11 154	8 510	6 359	44 439	22 000	42 730
Density (inhab./km ²)	81	87	293	191	179	247	443	52	15	129
NUTS level	NUTS 2	NUTS 1	NUTS 1	NUTS 2	NUTS 2	NUTS 2	NUTS 1	NUTS 1	NUTS 1	NUTS 1
Employment by activities (%): - agriculture	7.5	3.9	9.2	4.3	4,9	4	1,7	6,1	5	4
- industry - building	20 6.5	25.8	9 5	27	28,3 5,9	41,3 15 20.7	28,1	27,2	20 15	30,8 7,4
• trade • services	66	70.25	15 63	34,7 34	60,9	39,7	68,6	66,3	60	57,8
GDP/inhab. (€) (2002)	20 599	16 169	17 470	22 000	22 840	24 442	23 857	33 874	27 000	7 104
Rate of unemployment (2003)	9.3	20.2	5.3	5	4.6	3.4	7	4.4	9	9.81
Number of towns over 100 000 inhab.	1	2	7	0	8	4	3	2	6	131
typology	Areas+/- under	r influence of urban	areas		Sub-urban	areas		Unclasificab study=whole	le regions beca e country.	use case-

Table 2: Socio-economic indicators

<u>Comment:</u> Socio-economic indicators of case-studies are not homogeneous: some regions benefit a prosperous position whereas others experience poor economic results.

Another comment is related to population density. Apart for some cases (Brandenburg, Finland, Ireland), regions of interest have a high population density. That may influence the characteristics of environmental services.

The above typology is based on the share of agriculture in total employment, the number of towns of over 100 000 inhabitants and further information given in the individual reports.

1.2 Geographical, environmental and agricultural characterisation

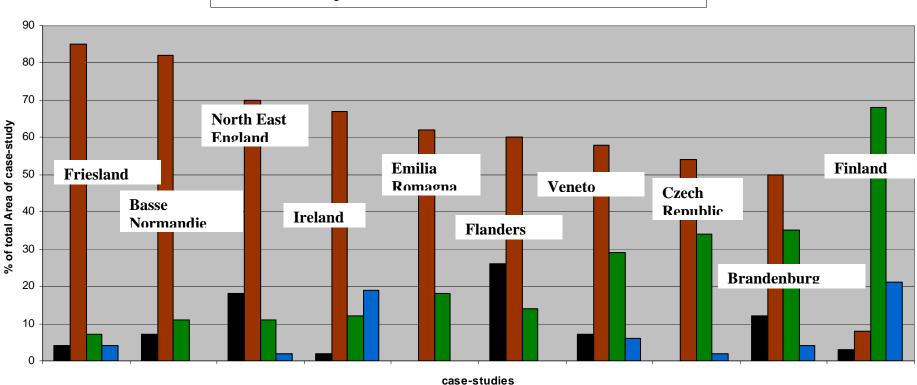
These tables indicate the natural geographical context of case-studies and give a brieve description of their agriculture and their trends.

Country	Netherlands	France	England	Italy	Italy	Ireland	Belgium	Germany	Finland	Czech Republic
Case study	Fryslân	Basse Normandie	North east	Emilia Romagna	Veneto	Ireland	Flanders	Brandenburg	Finland	Czech Republic
Corine land cover Nomenclature (%) - artificial surfaces - agricultural areas - forest and semi-natural areas among which forest	4 85 7 2	7 82 11 8.6	18 70 11	62 18.2	7 58 29 18	2 67 12	26 60 14 3	12.1 49.7 34.9 34.9	3 8 68	54.2 33.5
- wetlands and water bodies	4		2		6	19		4	21	2
Hydrography network - lakes length (km ²) - littoral length (km) - length of river network(km)	637 348	17 000 470		131	170	6 000 68 077	66	113.7 0 33 000	2 0000 km for rivers. 6 000 km for shoreline. 4 6000 km for seashore*.	
Topography - highest point (m) - lowest point (m) - altitude average (m)	27m -1m	417 0	900 0	2165 below sea level	Over 3000 below sea level	1040 0	287.5 0	201 18	1328 0 152	More than 40% of land is over 500m

Table 3: Geographical indicators

*Due to a lack of homogeneity, it seems that data are not really comparable for hydrography network.

Figure 1: land use according to the Corine land cover nomenclature



■ artificial areas ■ agricultural areas ■ forested areas ■ wetlands and water bodies

Comment: In all countries forest land and farm land extend about 85%.

The share of land covered by agriculture is the highest, except in Finland which is the most forested country in Europe. Moreover, farm land is generally much higher than land dedicated to forests, except in Veneto, Brandenburg and the Czech Republic. For these cases, there is a balance between farm land and forested land.

Also interesting is the comparison between that share (agricultural areas+forested areas) and the share of artificial surfaces, which could be an indicator of urbanisation:

Flat cross country comparison

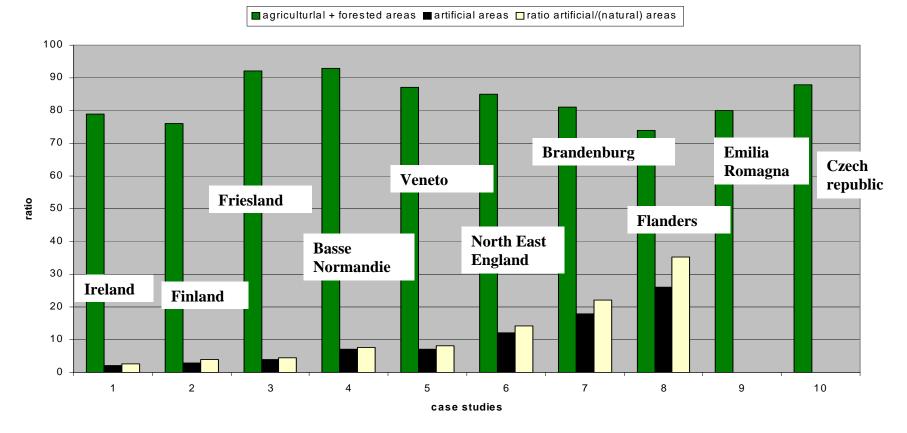


Figure 2: artificial areas/(agricultural+forested)areas

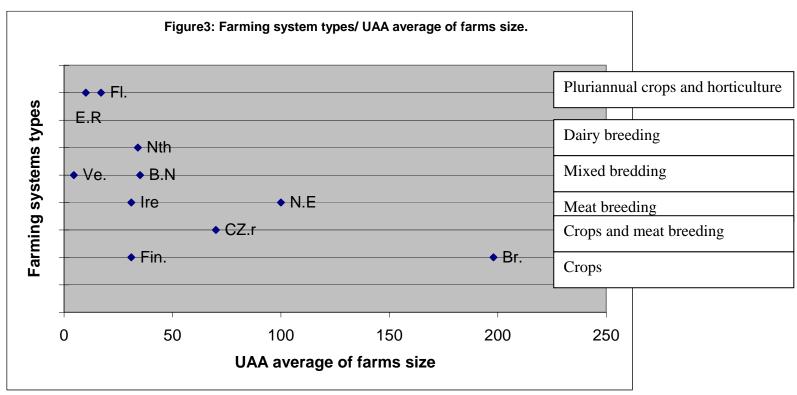
<u>comment:</u>. So, Flanders, North East England, and Brandenburg show the highest levels of urbanisation. This may involve a significant local demand for the provision of public good.

<u>Table 4: Agricultural indicators</u> This table describes farms characteristics and farm types.

Case studies	Number of farms	Total UAA (ha)	UAA average/farm (ha)	L U*/farm	Main Farming systems (%)
Basse Normandie	35 762	1 264 133	35	1.16	-dairy farms : 29 -mixed cattle farms : 26
					-ovine, caprine and other herbivores : 22 - crops : 8
Veneto	191 085	852 749	4.46	1.9	-dairy farms: 5.5
					-mixed cattle farms: 11.3
					-crops: 37.5 (corn, beetroot and soy)
					-orchards and wineyards.
Emilia Romagna	107 888	1 328 272	10.3	0.87	-specialised annual crops: 40
					-specialised permanent crops: 25
					-specialised livestock: 17
					-mixed crops and livestock farms: 10
Friesland	6 710	230 510	34.4	2.3	-dairy farms: 54
					-mixed cattle farms: 35
					-factory farming: 2
					-crops: 9
Brandenburg	6 709	1 339 100	198	1.7	-crop production: 46.4
					-forage production : 43.1
					-permanent crops : 2.7
					-mixed production : 5.4
					-dairy farms : 12.25
					-other: 2.4
					-organic farming: 8.8

Flanders	37 879	635 886	1678	152	-horticulture: 23.2 -dairy farms : 19.4 -pigs farms: 12.2
					-pigs family: 12.2 -mixed cattle farms : 11 -beef cattle: 7.3 - arable crops : 6. 5
North East England	6 321	581 903	100	318	-dairy : 11 -pigs and poultry: 6 -cattle and sheep (LFA): 14 -cattle and sheep (Lowland): 14 -general cropping: 29 - cereals: 19
Finland	72 000	2 200 000	31	16	-crop: 57 -dairy: 26 -beef: 7 -pig: 5 -poultry: 1 - other: 4
Ireland	136 500	141 527	314	108	-specialist beef: 50.5 -specialist dairying: 18.8 -mixed grazing: 14.9 -specialist sheep: 8.9 -specialist tillage: 3 -mixed crops livestock: 3 - other: 1
Czech Republic	54 158	4 272 801	666	28	 predominantly plant production: 22.3 predominantly livestock production: 16.4 combined production: 42.2 narrowly specialized production: 19.1

*LU= Labour unit



data source: individual reports WP3.

Comment:

Figure3 is derived from data in Table 4. Regions are classified according to the distribution of the number of farms by farm types. So, generally, we considered as leading the farming system for which the share is over about one third (35%). and obviously when the 35% were not reached by a single farming system, we looked at the ones with highest shares, and for which sum was over 35%.

The resulting figure underlines the discrepancy between the very intensive farming systems located in sub-urban areas (e.g. Flanders) and on the opposite, the very large size cropping systems of Brandenburg. Most regions are characterised by little/medium size farming systems, dairy or meat oriented.

On the whole, these medium size systems are likely to move towards consolidated systems, with a possible change in output mix; for instance from dairy farming to meat farming. This trend may involve a decrease in labour availability for agri environmental services. In sub-urban areas (Veneto, Emilia Romagna and Flanders) farming systems swing to intensification, or multifunctionality, or high quality production, which are in all cases means to enhance the labour productivity on small surfaces; this evolution could favour the introduction of new practices within AESs.

Table 5 : Environmental indicators and comparison of environmental zoning shares

To know the environmental fisks and assets is need because the		j constitute a potentiai con	in roution of tourism to rural economical development.
Case-studies	Main environmental risks/pressures	Main environmental assets	Environmental zoning areas
Basse Normandie	-biodiversity and landscape (disappearance of	-bocage areas (95 000 ha)	Water quality or quantity :
	grasslands. draining of wetlands.cutting down	-wetlands (25 000 ha)	Vulnerable zone to nitrates : 992 000 ha (CNASEA, 2003)
	hedgerows)	-littoral areas (470 km)	Soil erosion :
	-water quality (pollution by nitrates)		Zone with medium to high risk for erosion: 266 000 ha (CNASEA,
	-soil erosion		2003)
	-flood risks		Biodiversity (DIREN, 1995):
	(in decreasing order) (DRAF.2001)		Zones of special interest for fauna and flora: 375 000 ha
			Nature reserves : 3 300 ha
			Zones of community interest for birds: 151 940 ha
			Zones of special protection : 60 315 ha
			RAMSAR <u>:</u> 70 500 ha
			Landscape (DRAC- DIREN, 1997)
			Classified sites: 11 450 ha
			Registered sites: 45 484 ha
			Other
			Regional Nature Parks : 400 000 ha (PNR, 1996)
Veneto	-water quality (pollution by nitrates) in the flat	-wetlands (25,850 ha)	-Nitrates Vulnerable Areas: Not available, since in the Veneto
	areas	-forest areas 211,603 ha	Region the Nitrate Directive has Not been completely applied yet.
	-biodiversity and landscape (disappearance of	according to ISTAT,	-Biodiversity and Landscape
	grasslands, draining of wetlands, cutting down	351,000ha according to more	National Parks: 32,000 ha
	hedgerows) in the flat areas	recent estimation by the	Natural reserves : 21,579 ha

To know the environmental risks and assets is need because they constitute a potential contribution of tourism to rural economical development.

	-soil erosion in the mountain	National Forest Service	Regional parks: 56,666 ha
	-flood risks in the mountain	-litoral areas (about 170 Km)	Other Protected Areas: 2,119 ha
		-intoral areas (about 170 Kill)	
	(Decreasing order)		- Zones of community interest for birds (ZPS): ha 299,711
			- Zones of special protection (SIC): ha 349,075
			Ramsar areas: 292 ha
			Areas of the Venice Lagoon Catchment basin: about 200,000 ha, of
			which 128,000 devoted to agriculture
Emilia Romagna	-water quality (pollution by nitrates)	-bocage areas	Water quality or quantity:
	-food and environmental contamination from	-wetlands	Protected areas: 125 659 ha
	pesticides	-littoral areas	Vulnerable aeras: 627 270 ha
	-biodiversity and landscape (disappearance of		Areas of protection of the River Basins:
	hedgerows and trees rows)		197 344ha
	-flood risks		Soil erosion:
	-soil erosion on the mountain		Potential erosion class-very high: 44 150ha
	-air pollution		High: 64 910ha
	(decreasing order)		Medium: 186 047
			Biodiversity:
			Zones of Community Interest: 181 379ha
			Zones of special protection: 85 622ha
Friesland	-minerals, water quality	-wetlands	-EU bird directive and Habitat directive
	-biodiversity and lanscape	-agricultural wildlife and	-wetlands
	(decreasing order)	landscape	-ecological main structure (zones flora and fauna)
	(accreasing oracr)	-numerous canals and small	-ROM-areas
		rivers, lakes	-KOW-alcas
		-Dutch Wadden sea	reserve areas:12000ha
		-Dutch wadden sea	reserve areas: 12000na
Brandenburg	-biodiversity	-moors: 36000ha	Water quality:
21414418418	-water quality	-wetlands: 12300ha	Water protection areas: 179 000ha
	-soil erosion	-landscapes	
	(decreasing order)	lundscupes	Biodiversity:
	(accreasing oracr)		-nature reserves: 176 716ha
			-landscape conservation areas: 959 069ha
			-natural preserves: 715 700ha
			-national parks: 10 500ha
			-biosphere reserve: 230 000ha
			-bird sanctuaries: 648 432ha
			-FFH areas: 33 103ha

Flanders	-water quality (pollution by nitrates and pesticides) -energy use (horticulture) -acidification -emission greenhouse gasses (<i>in decreasing order, VMM 2003</i>)	-bocage area -wetlands - littoral areas (66km)	 <u>Soil:</u> -wind erosion: 8 -water erosion: 16 -soil compaction: 47 <u>Water quality or quantity :</u> Vulnerable zone to nitrates : 311 885ha (VMM, 2003) <u>Soil erosion:</u> (OC GIS-Vlaanderen, 2004) Zone with medium to high risk for erosion: 30 of flemish area <u>Biodiversity (I.N, 2003)</u>: Zones of special interest for fauna and flora: 69 939 ha Nature reserves : 12 551 ha Forest reserves: 1 670ha Zones of community interest for birds: 45 738 ha RAMSAR: 5 700 ha Classified sites: ?ha Registered sites: ? ha
North east england	-water quality -Biodiversity -landscape -historic features -soil erosion (<i>in decreasing order</i>)	-2 National Parks -2 Areas of Outstanding National Beauty -2 heritage coastlines - 2 UNESCO World Heritage Sites	Water quality or quantity : Salmon Action Plan: 4 NVZ: 0 Biodiversity/landscape: -Special Protection Areas: 7 378 500 -Special Areas of Conservation: 12 557 200 -National Natural Reserve: 1 565 400 -Sites of Special Specific Interest: 11 071 300 -Ramsar sites: 3+2 potential -Priority Habitats for biodiversity:

Finland	-water quality: Eutrophication of water -Degradation of biodiversity and landscape: -Emission of greenhouse gases (<i>decreasing order</i>)	-excellent water ressource -the most forested country in EU, about 8 of forests are protected. -peatland	 <u>Water quality:</u> The whole country is designated as Vulnerable zone to nitrates (LFA) <u>Biodiversity :</u> National parks : 820 000ha Nature parks : 154 000 ha Protected peatland : 453000 ha Nature conservation on private land : 139000ha + other portected areas. Protected areas tot.: 1 644 100ha Wilderness Reserves tot.: 1 489 000ha Total: 3 133 100ha
Ireland	 -water quality (nutriment and sediment concentrations) -biodiversity: loss of species and habitats -atmosphere: greenhouse gas and ammonia level -soil erosion: several eroded hillsides due to overgazing (<i>in decreasing order</i>) 	-high water quality -countryside of high biodiversity - visually attractive landscape	Water quality: -salmonid waters: 33 zones, 1337km of river channel. -Sensitive Areas for Urban Waste Waters:10 zones -Sensitive Areas for Fisheries and Forestry: ? Biodiversity: -Natural Heritage Areas: about 75 000 ha -Special Areas of Conservation (EU habitats directive): 1 095 745 ha -Special Protection Areas (EU birds directives): 293 236 ha -Statutory Nature Reserves: 18 095ha -National Parks: 59 581 ha -Refuges for fauna: 7 -wildfowl Sanctuaries: 68 -RAMSAR sites: 70 550 ha -Biogenetic Reserves: 6587 ha -UNESCO Biosphere Reserves: 11500ha Landscape: -Areas of Special Control in County Develpoment Plan -Special Amenity Area Order:2 Other: -Tree Preservation Orders: 178

			-World Heritage Sites: 803ha
Czech republic	-soil erosion	- wetlands	Water quality or quantity :
	- water retention of soil (high share of ploughing	- species rich meadows	Vulnerable zone to nitrates : 46,3 of total agricultural land
	area, low level of the water or floods)	- valuable landscape in	Landscape:
	- water quality (nitrate and sediment	mountaiNous areas, wildlife,	-large-scale protected landscape areas (PLA + NP): 14.7 of total
	concentration, eutrophication of water)	habitas	area
	- degradation of biodiversity and landscape (loss		-small-scale protected areas: 1,16 of total area
	of species and habitats, decrease of stabilisation		
	elements in landscape)		
	- land abandonment in mountains environmental		
	valuable areas		

<u>Comment:</u> Specialisation and intensification, sometimes land abandonment, are likely to lead to: 1.water pollution, 2.loss of biodiversity, 3.erosion. Generally, environmental pressures of agriculture are due to increase of negative externalities, rather than a decrease of positive externalities. For example, land abandonment is mentioned as being an explicative factor of pressure in only two cases (Czech Republic and Finland).

Moreover, environmental assets are likely to influence the supply of AESs, as it can be a potential asset for demand for environmental good provision. We can notice that wetlands, bocage, forested areas and wildilfe reserves are seen as being the main assets among case-studies.

1.3 Overview of the institutional, social and political context

On the basis of a table listing stakeholders of AES (in Appendix) we did a classification of countries as follows:

Classification of countries based on the institutional context.

• <u>Group A: (</u>Unitary States)

Design National level	<i>Implementation</i> Nuts2 or nuts3	Ireland Czech Republic Finland
• <u>group B: (</u> Decentralised States) <i>Regional Design under national control</i> National level	Implementation Nuts1 or 2 or 3	North East England Basse Normandie Friesland
group C: (Regionalised State and Federal S Regional or statal design Nuts2 or Nuts1	States) → implementation Nuts3/nuts2	Veneto Emilia Romagna Flanders Brandenburg

Nota: the classification between brackets refers to the WP4 typology for national institutional context.

Flat cross country comparison

Part II General presentation of AESs and overview of institutionnal settings

2.1 Brief historical overview of the agri environmental policies in the region

(For the description of AESs before 2078/92, see table B in Appendix)

First of all, it is interesting to begin with an historical overview of AE policies, as it must underline the capitalisation of previous experiences for the design of latest schemes.

Table 6: linkage between schemes under different EU-regulations

Previous AE experiences (before 2078)		Description	Case-studies
Linkage between previous experiences and 2078 AESs is clear in several	(2078)→1257	2078 AES was ended	-Basse Normandie
examples: England (ESA), Ireland (ESA used for REPS), Brandenburg		and its structure is	
(extensification measures integrated into KULAP), Friesland (RBO). In		lowly used in 1257	
other countries the link was not so obvious. For example in Emilia		AES.	
Romagna, previous experiences were minor and in Veneto previous	2078→1257	1257's AES is the	-England, Ireland,
experience of extensification measures was also minor. But in France, if it		direct inheritance of	Finland
does not exist a linkage between "before 2078" and 2078, nevertherless		2078's AES and	
CTEs (1257) were designed on the experience of the SFDP* (before 2078)		replaces it.	
	2078→2078	2078 and 1257 AES	-Flanders, Emilia
	→1257	are different but	Romagna, Friesland,
		coexist.	Brandenburg, Veneto,
			Czech Republic

*SFDP=_System Farming Development Plan

<u>Comment:</u> In the majority of cases, 2078 and 1257 AESs coexist in the same area, except when regulation 1257/99 is the precise duplication of regulation 2078/92 and so replaces it. The case of France where 1257 AESs is completly different from 2078 one is due to national reasons. Anyway we cannot conclude at this stage whether the previous experience was capitalised in designing and implementing schemes, or not.

2.2 Contract description and eligibility rules

This section overviews the structures of AESs: what kind of AESs were proposed to farmers? Were the schemes proposed targeting an environmental zoning or not? And in order to answer these questions, we had a look to schemes eligibility rules. It is also usefull to see whether there were differences between AESs proposed under the 2078/92 regulation and under the 1257/99 one.

Case-studies	AES	Horizontality/ verticality	Contract specifications	Eligibilty rules.
Czech republic	Government Decree (GD): 3 schemes	Н	Unitary measures	All farmers
Flanders	12 unitary measures	H for most measures and V for some few measures.	Unitary measures, can be combined	Depends on measures ⁽¹⁾
Veneto	14 actions proposed.	H for most actions V for some specific actions (3 on 14 target only flatlands)	Single action or combination of different actions on the same farmland.	-Farmers and public institutions for most actions -Farmland must be in targeted areas for few specific measures.
Emilia Romagna	11 actions	H for most actions V for some few actions	Single action or combination of different actions (some actions are bundled)	-Farmers and institutions -Depends on characteristics of the farms and geographical location (hill, mountain or plain)
Brandenburg	-KULAP -nature conservation contract	-H/V -V	-Several measures from 4 different categories -Flexible, individually negotiable contracts.	-Every farm with a defined size -Offered mainly in nature protection areas and special biotopes.
Basse Normandie	-grassland premium -zonal regional schemes -local schemes	-H -H -V	-One package of measures -Unitary measure with prescribed changes of practices for specific crops or herds -Package of measures for specific land lots	-Extensive animal farms, less 60 y.old, stocking rate<1,4LU/ha, grassland>75UAA -All farmers within targeted zones of specific interest

Table 7: 2078/92 AESs main topics and discrepancies among case-studies

Ireland	REPS1:		-Package of Compulsory basic measures	-All farmers with more than 3ha
	-11 Basic Measures (BM°	-H	-Unitary measures if chosen for SM3 to SM6, but	-Farmers in targeted areas only if BM
	-and 6Supplementary Measures	-V	compulsary measures for SM1 &2 in targeted areas	realised.
	(SM)			
Finland	AE program 95-99:		-One package of mandatory measures	-All farms
	-BM	-H	-Combination of environmental unitary measures and	-All farm/area specific if BM realised.
	-SM.	-V	investment measures	
North East England	-ESA	V	-Options from a menu of items, combination of	-All farmers within ESA-designated
	-CSS	Н	measures	Area
			-Tiers and management prescriptions	-All farmers
Friesland	RBON	V	Package of measures	Farmers choice of land lots in the
				eligible area

<u>Horizontal/vertical</u> : an horizontal programme is accessible to a large population of farmers and is not based on any geographical zoning ; a vertical programme targets a geographical zone and is usually designed locally with specific objectives.

Eligibility is based on designated areas or on some selected characteristics of farms

<u>Contract specification</u> : number of measures in a contract (unitary measures, package) => degree of complexity and choice possibility

Comment:

The above table (based on menu of schemes) captures the discrepancies between three groups of regions.

In fact, the first one groups Flanders, Veneto, Emilia Romagna, Brandenburg and Basse Normandie. In this group, the majority of measures is rather horizontal than vertical. However, there are also some vertical measures, which have as a common point that they are eligible only on targeted areas under environmental risks ("vulnerable water areas" for example) or under biodiversity conservation (wildlife and botanical conservation for example). In the case of France, vertical schemes (11 in the whole region) were very specific to local agri environmental characteristics.

In the second one, the main scheme is a vertical one, but it also exists some horizontal minor ones. It is the case of Friesland and North East England, that have predominant vertical schemes (RBON/SAN and ESA).

Finally, in the last group within cases of Finland and Ireland, AESs are very wide because of their compulsory side. In fact, farmers face horizontal schemes within mandatory package of measures and when these basic measures are implemented, they can pretend to vertical measures.

The Czech Republic is the only case that seems to propose only horizontal schemes.

Table 8: 1257/99 AESs main topics and discrepancies among case-studies

Case-studies	AES	Howigontolity/worticolity	Contract gracifications	Elizibilty malog
		Horizontality/verticality	Contract specifications	Eligibilty rules.
Czech Republic	-SAPARD (1268/99)	-V	-Unitary measures	-All farmers in Sapard areas
	-HRDP since 2004	-H and V	-Unitary measurses and package	(Protected Landscapes areas).
			of measures for specific landlots	-All farmers
Flanders	Flemish environmental	H for most measures and V for	Unitary measures, can be	Depends on measures ⁽¹⁾
	program=14 unitary measures: (12	some few measures.	combined	
	of 2078 with few changes+ 2 new			
	measures)			
Veneto	14 actions proposed in 2000 and 3	H for most actions	Single Action or Combination of	-Farmers and public instituions.
	actions enhanced because	V for some specific actions (3 on	different Actions on the same	-Farmers in targeted areas for
	proposed in other calls (2001 and	14 target only flatlands)	farmland	some few specific actions.
	2002)			_
Emilia Romagna	11 actions	H for most actions	Single action or combination of	-Farmers and institutions
_			different actions (some actions are	-Depends on characteristics of the
			bundled). Each action has a	farms and geographical location
			different level of complexity.	(hill, mountain or plain)
Brandenburg	-KULAP 2000	-H/V	-Several measures from 4 different	-Every farm with a defined size
	-spreewald typical cultivation	-V	categories	-Arable land in 3 zones,
	-areas with environmental	-V	-Adjustable package of activities	cultivation of typical vegetables
	restrictions		to protect Spreewald typical	and Not more than 0,6 LU/ha
			productions	-Farms within proteted areas
			-Several measures within 2	facing restrcitions
			categories to compensate	0
			restrictions in land management	
Basse Normandie	-CTEs/CADs	-H for standard contracts and V	- Combination of environmental	-All farmers more than 21 and less
		for territorial CTEs.	unitary measures and investment	56,
			measures.	and between 56 and 60 with
				successors according to certains
				conditions

Ireland	REPS2 and REPS3:		-Package of Compulsory basic	-All farmers with more than 3ha
	-11BM	-Н	measures	-Farmers in targeted areas only if
	-and 6SM	-V	-Unitary measures if chosen for	BM realised.
			SM3 to SM6, but compulsary	
			measures for SMA in targeted	
			areas	
Finland	AE program 00-06:		-*One package of mandatory	-All farms
	-Basic General Protection Scheme		measures, *one optional measure	-All farm/area specific.
	:		among a choice of 4.	
	*BM	-Н	-Combination of environmental	
	*Additional Measures,AM	-Н	unitary measures and investment	
	-Supplementary Protection	-V	measures	
	Schemes: Special Measures.			
North East England	-ESA	Н	-Options from a menu of items,	-All farmers
	-CSS	V	combination of measures	-All farmers within ESA-
			-Tiers and management	designated Area
			prescriptions	
Friesland	-SAN	-V	Package of measures	All farmers within targeted areas.
	-Free contracts (=provincial	-H (specific focused)		All farmers
	programme)			

<u>Horizontal/vertical</u> : an horizontal programme is accessible to a large population of farmers and is not based on any geographical zoning ; a vertical programme targets a geographical zone and is usually designed locally with specific objectives.

Eligibility is based on designated areas or on some selected characteristics of farms

<u>Contract specification</u> : number of measures in a contract (unitary measures, package) => degree of complexity and choice possibility

<u>Comment:</u> Except for France where the general structure of contracts has changed between 2078/92 and 1257/99 regulations, in the other cases the main change regards the increase of verticality of schemes. In particular Brandenburg and Czech Republic introduced new vertical schemes. And therefore AESs proposed to farmers are a combination of vertical and horizontal schemes. Other changes in remaining case-studies are minor.

2.3 Description of the current AESs:

As a conclusion, we can present now the current AESs that are proposed to farmers of case-studies. To do that, we combined data from the two previous tables with the table 6.

Table9: typology of current AESs and their uptakes.

Case-studies	horizontal		vertical		Uptakes: nbs of contracts	Uptakes: area under contracts (% of total UAA)	
	Wide focus	Specific focus	Wide focus	Specific focus			
Veneto		Most of actions		3 actions restricted to flatlands and 2 actions Not proposed to mountaiNous areas*.	On period 2000-2003: 33 989 contracts	12,6 of total UAA	
Emilia Romagna	One action: integrated production	Most of actions (topografical zoning is Not restrictive for these actions)		2 actions (dairy and beef cattle, set-aside) for which topographical zoning is restrictive.	3460 contracts in 2003	6,3 of total UAA	
Flanders		Most of AESs		Few AESs: birds and botanical management, fertilisation in Vulnerable area Water	10 881 in 2002	9,8 of UAA in 2002.	
Czech Republic		HRDP: most of measures (6/8)		2 measures of HRDP	8 548 in 2004	26,3% (1 124 702 ha in 2004)	
Brandenburg	KULAP 2000		KULAP 2000 ^(K) (some few measures) -Contractual Nature Conservation ^(C)	-Areas with environmental restrictions ^(A) , Spreewald typical cultivation ^(S)	- ^{K)} : 3969 contracts (2004) - ^(C) : 2002 contracts (2003) ^{-(A)} : 263 farms (2004) - ^(S) : 18 contracts (2004)	- ^{K}): 16,9% of UAA - ^(C) : no data - ^(A) : 0,97% of UAA - ^(S) : 22ha	
Basse Normandie	Standards contracts of CTEs			Territorial CTEs	1954 CTEs in 2004	17 of total UAA	
Ireland	Reps, BM			SMA (compulsory measure for land in NHAs, SACs, and SPA) SM1 to 6: voluntary measure	31 of total farmers in 2004	31 of total UAA	
Finland	BM of the General Protection Scheme			AM and SM	92 of total farmers for BM	93 of total eligible area for BM	
North East England	CSS	Organic aid scheme	ESAs	NSAs	13,000 CSS contracts in England in 2003	61 of all eligible land under ESA in England covering 10 of total UAA	
Friesland		Free contracts (landscape or wildlife)		RBON and SAN 2000			

*for Veneto, actions that were called more than once (and so the most uptaken in budget and areas), correspond mainly to actions within restricted areas.

<u>Comment:</u> Finally, by consolidating data from the three previous tables (tables 6, 7, 8); we tried to classify the countries with respect to the specificities of their AESs, including 2078/92 and 1257/99 regulations. Nevertheless, we changed some assertions of the WP3 individual reports redactors. For example, we changed for France the CTE from "vertical"/"wide focus" to "horizontal"/"specific focus". And for Friesland, we considered that the whole AES is vertical/specific focus.

We classified case-studies according to their focus (wide/specific) and their horizontality/verticality.

So, North East England and Friesland are mainly vertical. Ireland and Finland have hierarchical schemes (compulsory measures + additional ones). Brandenburg and Basse Normandie have wide and horizontal schemes, associated with several vertical schemes. And the last 4th cases, Emilia Romagna, Veneto, Flanders and Czech Republic have mainly horizontal but specific focused measures, associated with vertical schemes.

2.4 AES objectives and uptake (main measures of 1257/99 AESs)

Table 10: Main measures of AESs, comprehensive overview

Case-studies	Measure 1	Mesure 2	Measure 3	Measure 4	Measure 5	Measure 6	Measure 7	Measure 8
Flanders	Reduced fertilizers compared to the standard « vulnerable area water »		Soil cover	Botanical management	Integrated fruit production			
Veneto (*)	Conservation and restoration of meadows and pastures in hills and mountains	Integrated production	Conservation of permanent meadows in the plain and conversion of crops into permanent meadows	Organic agriculture				

Emilia Romagna	Organic farming	Integrated	Recreation and					
Emma Komagna	Organie farming	production	maintenance of					
		production	natural and semi-					
			natural species					
			and landscapes					
Brandenburg	A1: extensive	B3: organic	A3: late or	Soil erosion				
Drundenburg	management of	farming	restricted	reducing				
	grasslands	Turning	grassland	measures.				
	Brassianas		management					
Czech Republic	Grassland maintenance	Organic farming	Conversion of	Sapard	Sapard Bile			
	with grazing	organite raining	arable land into	(Pomoravi)	Kaparty			
			grassland		.1			
			0					
Basse Normandie	0202A: introduction of	2001B: extensive	2001C: extensive	2001A: extensive	0301A: winter	0901A: reduce	0602A:	2100D:
	non vegetable crops	management of	management of	management of	covering of arable	use	maintenance of	conversion to
		grassland through	grassland, option	grassland through	land= inter-	(-20) of nitrogen	hedgerows.	organic farming,
		cutting or grazing,	2	cutting or grazing	cropping.	fertiliser.	C	option 3.
		option 1						
North East	Management of	2-year conservation	Arable reversion	Establishment and	Management of	Management of	Arable reversion	
England	grasslands under ESA	plan under ESA.	to grassland	maintenance of	moorlands and	lowlands pastures	to grassland	
			under CSS	grass margins	around under	and hay meadows	under ESA	
				under CSS	ESA	under CSS		
Ireland	Basic package of	Supplementary						
	mandatory mesaures (11	measure SMA						
	measures)							
Finland	5 basic mandatory	Additional measure						
	measures of the General	of General Scheme:						
	Scheme	plant cover in						
		winter and reduce						
		tillage.						
Friesland	Special rich grasslands	Meadow bird	Agriculture with	Meadow bird	Rich hay pastures	General meadow		
	margins	grassland delay of	natural handicap	grassland delay of		bird site		
		first cut of grass till		first cut of grass				
		25 june.		till 22 june.				

*For Veneto, data on uptake are not available, but there are given in hectares.

<u>Comment:</u> The above table captures the main measures according to their actual uptake (share of total budget of AESs). Generally, extensive management of grassland and organic farming are the most uptaken measures within AESs. But that does not mean exactly the same. In fact, the share of total budget results from two variables, which are the total surface under contracts multiplied by the level of the incentive/ha. So in the first case (management of grassland) the total area under contracts is the major variable, whereas in the second case (organic production) the level of incentive per ha explains the high level of share of budget.

We can notice the case of mandatory measures (Ireland and Finland) is particular: it is obvious that the uptakes are very high.

In the particular case of France, we noticed that the relatively low share of uptakes for the single measure is likely to be due to the split of a grassland management measure into several options. The same seems to happen in North East England, where the division is due to the zoning of the schemes. In the case of Flanders, the main measure targets fertilisers reduction, which fits the main pressure of that area and its agricultural characteristics.

Part III AES Designing period.

In the following tables, case-studies are usually ranked according to their similarity between their institutional structure, e.g Federal and regionalised states on one hand, and other ones on the other hand.

3.1 Legal aspects

Table 11: regulations level for the design of AESs

Country	Belgium	Germany	Italy	Italy	England	Ireland	Czech	Finland	France	Netherlands
							Republic			
Case study	Flanders	Brandenburg	Veneto	Emilia	North East	Ireland	Czech	Finland	Basse	Fryslân
				Romagna			Republic		Normandie	
National act or		State-länder-joint-task	Ec 1257/99	EC 1257/99	ERDP	National	-SAPARD:	Finnish	-french PDRN	Dutch
regulation that the AES		'improvement of			Reg 1257/99	RDP	actNo	HRDP	-Agricultural	regulation of
under study is referring		agicultural structures and					114/92		Act sp. CTE	december 99
to		the protection of coasts'					-HRDP:		measures	
		(GAK)					445/2002			
Statal or regional act or	Flemish	RDP for Brandenburg	Regional	Regional						
regulation that the AES	RDP	Reg 1257/99	RDP	RDP						
under study is referring	Reg									
to	1257/99									
Classification ^(*)	Federal	Federal state	Unitary	Unitary	Unitary	Unitary	Unitary	Unitary	Unitary	Unitary
	state		regionalised	regionalised	regionalised			decentralised	decentralised	decentralised

Case-studies are only classified according to similarity between institutional features: federal or regionalised state on one hand, and the other ones on the other hand.

<u>Comment:</u> It seems logical that the Federal countries and the Unitary Regionalised^(*) ones have reference regulation for the AES at the statal or regional level.

^(*)as classified in the WP4

3.2 Institutional organisation of the AES disign

To have more information about the stakeholders and their nuts level's action, you can also see table in appendix and glossary

Table 12: Summary of institutions' imbedment in the designing period

That table could try to describe the institutional imbedment in the designing period. It is drawn according to interpretated informations contained in the description of designing period within individual reports.

Case studies	Governmental	regional	Farmers'	Environmental	Consumers'	Bottom up	Top down
	national	representatives	representatives	representatives	representatives	approach	approach
	representatives						
Veneto		Х	Х	*	*		Yes
Emilia		Х	*	*	*		Yes
Romagna							
Brandenburg		Х	*	*			Yes
Flanders		Х	*	*			Yes
Basse	Х		Х	*	*		Yes
Normandie							
Finland	Х	Х	Х	X		(Yes)	Yes
Czech Republic	Х	Х	*	*			Yes
Friesland	Х		Х	Х			Yes
North East	Х		*	*			Yes
England							
Ireland	Х		*				Yes

I I. V . J			· · · · · · · · · · · · · · · · · · ·	¥
Legend: X=decisional	party. $x=$ participation (10)	or example in a committee)) in decisional process	. *=consultative role.
Legender in accipional	purely, in purelepation (10		, in accisional process	

Case-studies are only classified according to similarity between institutional features: federal or regionalised state on one hand, and the other ones on the other hand.

<u>Comment:</u> As expected, in regionalised and federal countries like Italy (Veneto, Emilia Romagna), Belgium and Germany, design is decided at the regional level, whereas in other countries decisions are taken by a governmental national representative (this can occur at a regional nuts level like in France).

Farmers and environmental reprensentatives are all the time involved in the designing process. In half cases, they have mainly a consultative role, whereas for Veneto, Basse Normandie, Finland and Friesland farmers representatives also have a decisional prerogative. Decentralisation intensity does not seem to matter on involvment of farmers and environmental representatives.

Part IV Implementation and enforcement of AES

4.1 The implementation procedures 4.1-1 Legal aspects

Table 13: Summary of legal aspects of contracts across case-studies

Case studies	Duration of contracts	Tenure relative obligation	Incompatibilities with other schemes	Penalties if Non compliance	Flexibility of contracts.
Basse Normandie	-5 years for all AESs, except : -20 years for conservation set-aside.	Yes : to have a 5- year lease on contracted parcels	Incompatibility between CTEs and PMSEE on the same type of action.	Yes	Conversion possible from an 2078/92 AES to an 1257/99 one, with renewal of 5-years comitment
Veneto	5 years for most actions, and 10 or 20 for conservation set-aside	Yes: lease for the whole duration of contracts	No	Yes: contracts ended or payback	No
Emilia Romagna	-5 years for most actions, and 10 or 20 for conservation set-aside	No	No	Yes	Conversion possible from an 2078/92 AES to an 1257/99 one, with renewal of 5-yeats comitment.
Brandenburg	-5 years for KULAP, -1- year for restricted areas. -1 year for Contractual Nature Conservation -20 years for long-term set aside measure of KULAP.	Yes for the KULAP, at least.	Incompatibility between some Measures of KULAP and Spreewald typical cultivation.	Yes	No conversion possible from one to an other.
Czech Republic	-4 years for SAPARD -5 years for HRDP	Yes: SAPARD – a 4-year lease on contracted parcels No: HRDP – the lease contract is Not required, only statement	Between SAPARD and HRDP on the same type of action	Yes	No

Flanders	5 years	No	Incompatibilities bteween	Yes: no payments or contracts	The few contracts that existed in 2078/92 are
			AESs	are ended.	converted into 1257/99
North East	-5 years for NSA.	Yes; in line wih the	Incompatibility between	Yes: penalties proportionate to	Some flexibility between CSS and ESA contracts
England	-10 years for ESAs (with a	duration of the	ESA and CSS	severity of breach e.g reduction	
	5 year break clause) and	contracts		(or recovery) of payments	
	10 years for CSS				
Ireland	-5 years	Yes: land must be	No	Existence of Penalties,	Conversion possible from REPS2 to REPS3
	-20 years for conservation	rented for 5 years.		suspension and pay back.	
	set-aside.				
Finland	5 for General Scheme and	Yes	No	Yes: pay back and cuts	No, the same scheme
	10 years for				
	Supplementary scheme				
Friesland	6 years	Yes.	Old RBON95 cannot be		
			renewed.		

There is no special classification of countries.

Comment:

The duration of contracts is generally 5 years. However for the conservation set-aside measure, contract can be 10 or 20 year long. Duration of contracts is a crucial parameter to evaluate effectiveness of AESs included in transaction costs. Duration of contract is linked to land tenure obligation during the period of contract. (Land must be owned or rented for at least the length of contract)

In almost all cases there are some penalties for non compliance, but level of penalties can be different. From the lower to the higher: suspension of payment, partial pay back, or complete pay back.

4.2-2 Institutional organisation of the AES Implementation

Table 14: Summary of institutional organisation for the AESs contracting phase

Legend : X=decisional party, x=participation (for example in a committee) in decisional process, *=consultative role.

Case-studies	Nuts level mainly concerned for the contracting phase	Do the institutions have quantitative objectives for AESs implementation?	Relevant decisional committee or authority	Governmental national representatives	Governmental sub- national representatives	Imbedment of Farmers' representatives
Veneto	Nuts2	No	region		Х	Promotion
Emilia Romagna	Nuts2 and nuts3	Yes (nb of contracts and surfaces)	regional agency for payments (AGREA)		X	Promotion,
Brandenburg	Nuts 1	Yes (surfaces to reach)	regional authorities for agriculture after budgetary approval of LVL* and allowance by MoA to give approval		X	
Flanders	Nuts1 (and nuts2)	Yes (eligible areas)	Responsible administration for the respective AES, at nuts 1 or nuts2		X	Promotion,
Finland	Nuts 3 (and nuts 5 for executive tasks)	Yes	Regional agricultural authorities		X	Consultative role and involved in promotion
BasseNormandie	Nuts 3	Yes	CDOA*, prefect	Х		Promotion of schemes, information and technical support
Czech Republic	Nuts 2 (and nuts 4)	Surface	paying agency of MoA (SAIF Ros)	Х		Promotion,. training, consultation
North East England	National/ nuts1	Yes.	Payment agency of DEFRA (RDS)	Х		
Ireland	National / nuts1	Yes. A level of area to reach	MoA	Х		Promotion,
Friesland	Natinal/ nuts2	Yes: existence of quoti	Respective Administrations.	Х		Promotion,

*LVL=Regional Authority for Consumer Protection and Agriculture.

Case-studies are ranked according to the similarity between their level of insitutional organisation.

<u>Comment:</u> First comment is that the contracting phase is mainly dealt at smaller Nuts levels than nuts chosen for case-study. So, responsabilities for that phase are delegated to regional/local authorities. But that is not true for decentralised and federal states, where regional government is still reponsible. Moreover, paying agencies are often involved, as being the final decisional authority. And finally, farmers' representatives are involved for providing technical support and following promotion of schemes in almost all cases.

4.2 Enforcement aspects

4.2-1 Enforcement : legal aspects

Table 15: similarity between enforcement, designing and implementation phases

Country	England	Ireland	Finland	Czech Republic	France	Italy	Germany	Belgium	Netherlands	Italy
Case study	North East	Ireland	Finland	Czech Republic	Basse Normandie	Veneto	Brandenburg	Flanders	Friesland	Emilia Romagna
NUTS level mainly concerned by the enforcement aspects	National/nuts1	National/ nuts1	Nuts3	Nuts1	Nuts3 level	Nuts2	Nuts 3	Nuts1	<u>National level</u> , Not available on nuts 2 level	Nuts 2, region responsible
Institutions	DEFRA	МоА	(IACS) regional offices of EEDC	MoA_and Saif, (and MoE with Czech inspection of environment, PLAs and NPs)	DDAF, CDOA, ADASEA, CA	Region: Veneto region Agency for Agricultural Payments (AVEPA)	Regional authorities for agriculture.	Responsible administrations for the respective AESs. (ALT-AMS for evaluation)	Administration	Committee Group for monitoring and evaluation
Similarity to institutions involved in the disigning phase ?	Yes	Yes	Yes	Yes	Yes	Yes	Yes	Yes	No	No
Similarity to institutions involved in the implementation phase ?	Yes	Yes	Yes	Yes	Yes	Yes	Yes	Yes	No	No

Case studies are classified according to their answers to the questions about similarity of institutions involved in different phases.

<u>Comment:</u> There are only two cases (Friesland and Emilia Romagna) for which institutions involved in the enforcement phase are not the same as in the design and implementation phases. However they are part of the MoA.

4.2-2 Organisation of the AES monitoring and control – control outcomes

Table 16: control rates and outcomes

Case studies	Control rate	Non-Compliance rate	Rate of significant aNomaly
	(% of contractors)	(% of contracts)	(% of contracts)
Basse Normandie	>5	80	77,9
Emilia Romagna	9 in 2002	43	10 of negative and 25 of partially negative.
Veneto	About 6	40	31 of partially positive.
			7 of negative
Flanders	From 1 to 53, across measures.	From 0 to 27 across measures.	Up to 15,3 contracts ended
			0,5 to 5,6 No payment
Brandenburg	-6,9 for KULAP	About 20	Between 3 and 10
	-8 for environmental restrictions		
	-100 for contractal nature conservation		
North East England	5	About 20	
Ireland	5	7 in 2000 and 2 in 2001	
Finland	6,7	-(1) controls based on risks analyses: 24	of these 24, 55 of payments cut
		-(2) controls based on satellital	
		observations: 7	
Friesland	70	4	
Czech Republic	GD (505) :100	505:0	
_	SAPARD : 100	SAPARD:0	
	HRDP : >5 (6,7 in 2004)	HRDP : statistics will be available later.	

Case studies are ranked according to their share of Non-compliance, in decreasing order.

<u>Comment:</u> There is a huge difference between compliance rates. There are two contrasted cases: On the one hand a low rate of control is associated with a very high rate of non-compliance (e.g. Basse Normandie) and on the other hand a quite high rate of control is associated with a low rate of non-compliance (e.g. Friesland). But, the data have to be analysed carefully because of the definition of non-compliance which seems not to be exactly the same across case-studies.

Maybe, the differences of non compliance can also be linked to complexity of measures and of a lack of technical support.

4.3 Institutional aspects of evaluation

Table 17: comparative institutional aspects of evaluation

Case studies	Main nuts level concerned by the evaluation phase	Institutions	Similarity with institutions involved in the designing phase	implementation phase.	Similarity with the institutions involved in the enforcement.	External evaluators?
Basse Normandie	Nuts2	-MoA with independent evaluators (AscA): to design national guidelines -DRAF: enforcing mid-term evaluation -CNASEA: provides evaluators raw data, Independent evaluators: Eureval-C3E		Yes	Yes	Yes
Emilia Romagna	Nuts2	-monitoring and evaluation group (region), CRPV -External evaluators: Agriconsulting (european), Ervet (regional)	Yes	Yes	Yes	Yes
Ireland	Nuts1	MoA with experts	Yes	Yes	Yes	Yes (experts?)
Veneto	Nuts2	External evaluators paid by region. (by AVEPA)	No	No	Yes	Yes
Brandenburg	Nuts1	-ZALF with Humboldt University, -Insitut für ländliche Strukturforschung	No	No	Yes	Yes
Flanders	Nuts1	External organisation, and ALT- AMS	Yes	No	No	Yes
Friesland	Nust2	Research institutes	No	No	Yes	Yes?
Finland	Nuts1	-MTT agricultural research institute -SYKE environmental research institute.	Yes, researchers were used as experts in designing	No	No	Yes
North East England	National/ nuts1	MoAE(DEFRA), with paying agency (RDS)	Yes	Yes	Yes	No
Czech	505 - MoA	Yes (MoA)	Yes (MoA)	Yes (MoA)	Yes (IEEP, Agrotec SpA	No

Republic	SAPARD – Agrotec SpA		Consortium)	
	Consortium			
	HRDP - IEEP= Institute			
	for Economic and			
	Environmental Policy			

Case-studies are ranked accroding to their answer to the question on independance of evaluators.

<u>Comment:</u> It is important to see at this stage whether evaluation is done by external evaluators or whether it is dealt by the institutions that is involved in other phases; and further, when it is done by external evaluators, who is the payer.

In the majority of cases, external evaluators are called to achieve the evaluation but are paid by an institution that play a role in a previous phase. And finally there are two cases for which no external evaluators were called.

However, it is very difficult to estimate the degree of independance for evaluators with respect to political power.

Part V : environmental impacts.

5.1 Environmental priorities targeted by regional AESs

5.1-1 Appropriateness of official priorities with regional features/specificities

Table 18: appropriateness of official priorities

Case studies	Main priorities of AESs.	Contested priorities	By a NGOS? (type and arguments)	By experts? (if Yes, who and arguments?)
Basse Normandie	-Water quality, soil erosion	Yes, in nature of priorities and	Yes, environmental actors of the	Yes, researchers of INRA
	Biodiversity, landscapes	their rank.	region	Rennes.
Flanders	-develop an environmental and	Yes	Yes, by environmental	No
	high quality agriculture and take		organisations who want more	
	animal welfare into consideration		environmental priority in the	
	-promotion of organic farming		design of AESs.	
	-reduction of plant protection		-	
	products			
Friesland	-for a large part, same as national	Yes some experts and No for	No	Yes
	ones	others.		
	-wildlife and landscape			
	management, restoration of			
	culural valuable farms,			
	multifonctional activities			
Veneto	Depend on geographical location	No	No	No
Emilia Romagna	-decrease use of polluting	No	No	No
_	sustances			
	-increase the production of			
	positive environmental services			
	(landcsape/biodiversity)			
Brandenburg	-soil, water, biodiversity, habitat	No	No	No
	protection and landscape			

Czech Republic	-reduction of soil degradation	No	No	No
	-reduction of water			
	contamination			
	-renewal and preservation of			
	wildlife habitats and high			
	biodiversity			
	-development and preservation			
	of environmentally friendly			
	farming system			
North East England	-biodiversity	No	No	No
	-landscape			
	-historic features			
	-water quality			
Ireland	-biodiversity, soil protection,	No	No	No
	visual attractiveness of landscape			
	and protection of heritage,			
	production of food of very high			
	quality			
Finland	-water quality	No	No	No
	-biodiversity			
	-landscape			

Case-studies are ranked according to their answer on existence of contested priorities.

Comment:

In only three cases (Friesland, Flanders and Basse Normandie), AESs priorities are contested by experts or environmental representatives.

5.2 The expected environmental impacts

5.2–1 The baseline situation and the code of good farming practices

Table 19: existence and contents of the local good farming practices

Case studies	National level regulation which set-up the green line	Regional level regulation which set-up the green line	Main criteria
Basse Normandie	French PDRN	NUTS 3 and NUTS 2 "Good farming	-Farm management;
	National code of good Farming Practices	practices"	-Use of fertilisers;
			-Nitrogen fertilisers;
			-Livestock farming;
			-Irrigation;
			-Use of chemicals and pesticides;
			-Soil conservation.
			(national categories)
Veneto	MoA (=MIPAF) deal with its definition	GFP in compliance with regional RDP	Specific agroNomic prescriptionsfor the various crops
			of region
Emilia Romagna	National committe to ccordinate regional	GFP in compliance with the Regional RDP	Reduction of pest control input, decrease of
	codes	and regional law 28/99	inputs/fertilisers
North East England	National (DEFRA) code of good	Complies with national (DEFRA's) COGAP	There are seprate codes for water, air and soil (see
	agricultural practices (COGAP)		Defra website for details). Main aims;
			-minimise the risk of causing pollution
			-protection of natural resources
Finland	National guidelines since 2000, sent to all	During the control phase, check if well fit to	Depends on regions:
	farmers	the local conditions	national criterias: to take into account local conditions
			in farming
Brandenburg		The RDP Brandenburg	-general management
			-grassland management
			-management of arable land according
			-horticulture
Flanders		Code of flanders	-code on the use of plant protection products
			-code concerning the use of nutrients
			-code for manuring in the vulnerable area water and
			the actions taht can be taken to prevent erosion
			-code to improve the nature on and around the farm

Czech Republic	-GD No505/2000 for the pre-accession	-8 parts of objectives
	period	
	-Sapard has its own GFP code	
	-GFP's code in the HRDP	
Ireland	Drawn at national scale	-nutrient management
		-grassland management
		-protection of watercourses and wells
		-maintenance of wildlife habitats
		-maintenance of external farm boundaries
		-careful use of pesticides, chemicals and animal
		remedies
		-protection of features of historical interest
		-maintenance of visual appearance of the farm
Friesland	GFP are laid down into several laws	-manure spreading
	referring to the area of environment,	-agro-chemicals use
	animal welfare, and hygienic,(Manure,	-animal medicine
	agro-chemicals,)	-plant diseases

Case-studies are groupped according to the likeness in their level of regulation.

<u>Comment:</u> Code of good farming practices (GFP) is the baseline situation that farmers have to go further in order to be remunerated. Firstly, it is interesting to see that the GFP code is settled at a local level in the majority of case-studies: only Friesland and Czech Republic have to comply with a national GFP. Concerning the contents of GFP, when the details are available, we can notice that the main categories are: nutrient management, farm management, soil and grassland management. Anyway we can oppose two situations: one is constitued on the example of the French case, in which the GFP code is oriented towards limitation of negative externalities. And the other one is on the Irish example, for which the GFP code is oriented towards maintenance of farms (historical features and landscapes).

5.2-2 Relevance and specificities of AESs objectives and prescriptions

Case studies	Relevance:	
Basse Normandie	According to the uptake of the AES measures	
	(contracted area and payments to farmers)	
	the higher the uptake, the higher the relevance	
Veneto	According to the uptake of the AESs	
Emilia Romagna	Consistency with environmental priorities and budget relevance of related measure	
Czech Republic	Uptake of the Aes measures and opinions of experts	
Flanders	According to the uptake of the AES measures	
North East England	Based on objectives of AES and from the review of their impact	
Ireland	Benefits of REPS	
Brandenburg	Potential impacts and objectives of AES	
	(matrix of ecological effectiveness of measures)	
Finland	None data.: the table was Not given in the reports	
Friesland	None information found in WP3	

There is no special classification of case-studies.

<u>Comment:</u> Case-studies can be classified in two categories: in the first one there are case-studies for which relevance is assessed according to the uptakes of AESs (Basse Normandie, Italy, Czech republic, Flanders). And in the second onethere are case-studies for which relevance is assessed according to the potential impact on the environment. (Brandenburg, Ireland, and North East England)

5.2-3 Use of the knowledge about agrienvironmental technology in the design of AESs

Table 21: taking into account of the main limitations of AES evaluation in the disign of AESs

Case studies	Thresholds effects
Basse Normandie	in 1257 /99 AES :
	minimal rate of farm area contracted for measures 0301 and 0303AA
	minimum of 100 trees for hedge replanting
Veneto	
Emilia Romagna	Partially taken into account
	-in the agri-environmental agreements
	-in the bonus sum recognised to farmers located in the priority area
Brandenburg	Generally 'agriculture and forestry enterpises' can apply. The threshold important for qualifying for this definition is a minimum size of
	enterprise
Czech Republic	Erosion prevention AES took into account threshold effects (size of the grass strips etc.)! Buffer strips around the sink holes. Not in the
	others
	Whole farm approach in case of grassland management – at the same time limits to the fertilisers use on arable land.
	When part of grassland left un-mown (seeds spreading) there was minimum part of field required.
	Minimum percentage of arable land under cover crops required.
Flanders	-in elegibility of farmers, e.g manure production min of 300kg N, minimum of 50m hedges, minimum of 2ha UAA.
North East England	
Ireland	
Finland	-minimum farm area of 3ha for arable lands
	-minimum farm area of 0,5ha for horticultural farms
Friesland	-mini size of 100ha required for some contrates on
	-minimal number of species to enter in a SAN contract

There is no special classification of case-studies.

<u>Comment:</u> The issue of thresholds effects is not really discussed in the WP3 individual reports. However they often refer to minimum values (number of trees, minimum area) in the description of measures. But it does not seem that these minimum values are related to thresholds effects.

Other limitations, such as delayed response of agricultural change, equivocal causality of environmental outcomes and cost of environmental measurements (comparison with reference area), are not documented in the WP3 individual reports.

5.3 Environmental impacts

When it is not precised, there is no special order for case-studies in the following tables.

5.3-1 Result of mid term evaluation

Table 22: main new in	puts (methodolog	y) brought in the mid	term evaluation

Case studies	Point1	Point2
Basse Normandie	The impact indicators are set-up according to the environmental	
	stake areas	
Veneto	The indicators are analysed for the Regional territory and for	Indicators take into account altitude: A typology has been
	some specific areas	established (hills, mountains, and plains)
Emilia Romagna	The indicators are analysed for the Regional territory and for	Indicators take into account altitude: A typology has been
	some specific areas	established (hills, mountains, and plains)
Brandenburg	-Evaluation of each AES one to one	
_	-Cross sectional questions across all measures	
	-Comparison between objectives and achievements	
Czech Republic		
Flanders	-Comparison between evironmental problems	-use of environmental indicators proposed by EU
	and nature protection priorities	
North East England	ESA: systematic performance based on specific objectives and	CSS: at individual level, based on links between scheme
North East England	on performance indicators	
x x x		objectives, management prescriptions and participation.
Ireland		
Finland	Mathematical simulation of potential impact of changes in	
	cultivation practices:	
	About 10 variables are followed	
Friesland		

<u>Comments</u>: The different points are not ranked into a special order but according to the order as they were taken out of WP3 individual reports. Moreover, the above information are taken from the individual reports and not from the translation of the mid-term evaluation. The aim of this table is to bring out the eventual methodological contribution of the AESs environmental evaluation. The main methodological inputs are the reference to zoning stakes, and mathematical simulation of potential impact.

Table 23: main outcomes of the mid-term evaluation

Case studies	Positive outcomes		Negative outcomes	
Basse	wider awareness of farmers concerning		Low environmental effectiveness due to a low	The CTE programme
Normandie	environmental and territorial issues		targeting on environmental areas	sounds irrelevant in
				terms of effectiveness
Veneto	Satisfactory results for reudction of soil	Positive effects on biodiversity	Effects on soil and water qualiy do Not allow a	
	erosion.		final definitive assessment.	
Emilia	Significant results in term of number of	Significant reduction in the use of:	Uptaken surface does Not concentrate	
Romagna	birds, species and nests registred	-chemical fertilisers	significantly in	
		-pesticides	-the areas with the higher risk of erosion	
		but the surface is Not significant	-the most vulnerable to nitrates	
			-where rivers and basins are afeguarded	
Brandenburg	Areas with environmental restrictions:	Areas with environmental	KULAP: objectives met in many cases: soil	
	cooperation between protection of nature	restrictions: inflexibility in design	and water, but Not in the definition of nature	
	and agriculture.	and implementation of measures.	protection (sense of diversity of species and	
	Spreewald typical cultivation: inNovative		habitats) and also landscape	
	support programme			
Czech	-all sensitive fields, in term of soil erosion,	-schemes had highly relevant	The evaluation did Not focused on the	
Republic	were identified	impact to biodiversity and landscape		
	-significative introduction of grassland	appearance	from the Aes implementation	
	introduction			
Flanders	Water problems taken into consideration		Pollution problems: more measures for	Little or No attention to
	but can be enhanced		horticulture and fruit production than ohers.	energy problems
North East	Effectiveness of AES: priorities objectives	Biodiversity priorities met,		
England	reached for the main part	landscapes maintained within Esa,		
		water quality improved		

Ireland	-Positive impacts on environment and on	-Positive impacts on soil and water	-REPS largely supported by farming	-Failure to attract
	viability of farms	quality	organisations	intensive farmers.
		-Retention of wildlife habitats,		-high planning costs
		biodiversity enhanced en some areas		-relatively high
		- Restoration of degraded upland		transaction costs
		areas		-REPS does Not
				encourage pro-active
				farmer involvement
Finland	Issue in water protection: reduction of	Although the nutrient balances have	Use of herbicides has increased although	Contribution of MAEs
	nutrients ruNoffs (decrease of the use of	decreased, the level of	farmers are taking into account the	in maintenance of
	fertilisers and livestocks densities), but No	eutrophication has Not decreased in	environmental restrictions of pesticides	biodiversity
	changes on water quality	lakes and rivers		
Friesland*	Evaluation action and outputs are positive.		The RDP has a complex structure and	Difficult to see
			implementation	effectivenes

(*national evaluation, Not available at nuts2 level.)

<u>Comment:</u> Positive outcomes are more important than negative ones.

Among the positive outcomes, the reduction of negative externalities (fertilizers and pesticides) is the most mentioned. But among the negative ones, the low value of contracted areas implies a low environmental effectiveness of schemes, the complexity and the cost of schemes.

Table 24: conclusion and recommendation of the mid term evaluation

Case studies	conclusion	recommendation	Actual changes in the AES design or implementation (=capitalisation of experience)
Basse Normandie	No clear conclusion done	No clear recommendation done	Using of experience for CADs design.
Veneto			
Emilia Romagna			
Brandenburg	-Internal coherence of the measures in the RDP. The measures are well balanced and support and supplement each other -the complete spectrum of support measures is Not esaily grasped by participants due to its complexity	 -for KULAP: to further develop some existing measures. Suggest 2 new ones. Suggest to widen the scope of focussed measures for nature protection -for areas .: suggest to review the actors of design and implementation in order to adjust flexibility, to be closer to local needs -for spreewald: to take better account of peaks in the work demands of cultivation; introduce additional support measure to help improve income from Non-agricultural activities; question necessity of demand on organic cultivation 	
Czech Republic	 -difficult task to get appropriate balance bteween legislation and AE incentives -farmers engaged in small-scale and economic profits are low. -SAPARD plan has failed to link measure 2.3 with the promoting Natura 2000 	 -more information and higher awareness -improve training of administartive staff -rural development policy should pay attention to provide alternative options (Non-farm rural economies) -MAEs integrated by Natura 2000 support should play a central role in long-term development strategies for marginal rural areas -Ae policy should become a core element of rural development strategy -Rural development policy should also facilitate the successful implementation of environmental directices (Birds, Habitats,) 	
Flanders		 -Recalculations of compensation payments in order to improve and reinforce measures. -regional system to increase the efficiency -pay more attention to the prioritisation (order) -fix the level compensation taking into account measures initiated by other sectors -reformulation of indicators 	

		-to add some relevant environmenal problems to the RDP -better communication with public authorities -optimise the involvement of stakeholders	
North East England*			
Ireland	Implementation of the REPS has been efficient		REPS3: took into account some of conclusions of mid- term evaluation
Finland	The AE programme has developed the farming practices towards more environmentally sound practices		
Friesland*	× ,		

*: for these two cases, mid-term evaluation were not available at the regional nuts level, and therefore there is no recommandation at this nuts level.

<u>Comment:</u> It was filled only with informations given in the WP3 case-studies.

Because of the proximity of mid-term evaluation, its conclusions are difficult to take into account. It is likely to explain the few answers to this question. Anyway, except for Brandenburg, the Czech Republic and Flanders, where the recommendations are precise and tackle measures improvement, in the remaining cases, conclusion and recommendation seem quite unprecise.

5.3-2 AES effets on agricultural practices

Table 25: Classification of main measures uptaken according to their performance effects

Maintenance	effects:
-------------	----------

Improve	ment effects: (=	exterr	nality :	reduction	and	public g	good j	provision)	1

Case-studies	Measure 1	Mesure 2	Measure 3	Measure 4	Measure 5	Measure 6	Measure 7	Measure 8
Basse	0202A: introduction of	2001B: extensive	2001C:	2001A:	0301A: winter	0901A: reduce	0602A:	2100D:
Normandie	Non vegetable crops	management of	extensive	extensive	covering of	use	maintenance of	conversion to
		grassland through	management of	management of	arable land=	(-20) of	hedgerows.	organic
		cutting or	<mark>grassland,</mark>	grassland	inter-cropping.	nitrogen		farming, option
		grazing, option 1	option 2	through cutting		fertiliser.		<mark>3.</mark>
				or grazing				
Flanders	Reduced fertilizers	Organic farming	Soil cover	Botanical	Integrated fruit			
	compared to the			management	production			
	standard « vulnerable							
	area water »							
Emilia Romagna	Organic farming	Integrated	Recreation and					
		production	maintenance of					
			natural and					
			semi-natural species and					
			landscapes					
Friesland	Special rich grasslands	Meadow bird	Agriculture	Meadow bird	Rich hay	General		
FIICSIAIIU	margins	grassland delay	with natural	grassland delay	pastures	meadow bird		
	marginis	of first cut of	handicap	of first cut of	pustures	site		
		grass till 25 june.	nundroup	grass till 22		5100		
		B-111 - 11 - 11 - 1		june.				
Finland	5 basic mandatory	Additional					1	
	measures of the	measure of						
	General Scheme	General Scheme:						
		plant cover in						
		winter and reduce						
		tillage.						
Ireland	Basic package of	Supplementary						

	mandatory mesaures (11 measures)	measure SMA						
Veneto	Conservation and restoration of meadows and pastures in hills and mountains.	Integrated production	Conservation of permanent meadow in the plain and conversion of crops into permanent meadows	Organic farming				
Brandenburg	A1: extensive management of grasslands	B3: organic farming	A3: late or restricted grassland management	Soil erosion reducing measures.				
Czech Republic	Grassland maintenance with grazing	Organic farming	Conversion of arable land into grassland	Sapard (Pomoravi)	Sapard Bile Kaparty			
North East England	Management of grasslands under ESA	2-year conservation plan under ESA.	Arable reversion to grassland under CSS	Establishment and maintenance of grass margins under CSS	Management of moorlands and around under ESA	Management of lowlands pastures and hay meadows under CSS	Arable reversion to grassland under ESA	

Comment:

According to the prescription of measures, AES s are classified as follows :

negative externality reduction measures, public good provision measure, maintenance measure.

Most measures target the reduction of negative externalities.

Mandatory measures are limited to the reduction of negative externality in Finland while they simultaneously concern negative externality reduction and maintenance in Ireland.

In Ireland, Finland, Brandenbourg, North East England and Veneto the most uptaken measure is a maintenance one. These maintenance measures are mainly dedicated to maintance of grassland management. Most of enrolled farms are located in LFA.

This is a first attempt, due to limited information respect to precise prescription and reference level, it was not possible to achieve a comprehensive classification of all measures.

References

APPENDIXES:

Annex 1

<u>**Table A : overview of stakeholders involved in AES**</u> The groups of countries chosen to fill that table are the ones of the institutional classification

Note :- "dec. Moa" is used to notice that it deals with	organisation under MoA.
---	-------------------------

			Desription of embedd	ing in the AES	
Country :			France	Finland	Netherlands
Case			Basse Normandie	Finland	Fryslân
study :					
Nuts 4					
	Institutional actors and organisations				
		Local authorities			
		Agricultural public organisations			
		Agricultural semi-public organisations			
		Environmental public and semi-public			
		organisations			
		Others			
	NGOs				
		Farmers			
		Environmental associations			
	-	others			
	Forums				
	Cooperation between actors				
	Link between Nuts 3 and other				
Nuts 3	levels				
	Institutional actors and organisations				
		Local authorities			
		Agricultural public organisations	-DDAF, ADASEA	-Rural Departments of the	
			(dec.MoA)	Regional Employment and	

				E D I C (
				Economic Development Centres	
				(EEDC) (Dec.MoA)	
				-Rural advisory Centres	
		Agricultural semi-public	-CA (consular organism)		
		organisations	_		
		Environmental public and semi-		-Regional Environmental centres	
		public organisations		(Dec.MoE)	
		Others		(= ++++=)	
	NGOs				
		Farmers	Producers associations,		
		r ai mei s	syndicates FNSEA, farmers		
			unions		
		Environmental associations	WWF		
		others	CER		
	Forums		CDOA:		
	Cooperation between		CDOA: co-management by		
	actors		adm.and farmers		
	Link between Nuts 3 and			EEDC is part of IACS (nuts1)	
	other levels		DDAF		
			CRAE: nuts 2&3 actors		
Nuts 2					
Tuts 2	Institutional actors and				
	organisations	T 1 (1 1)			
		Local authorities	Regional councils		-Provincial administration of Fryslân
					(construction of regional plans)
		Agricultural public organisations			
		Agricultural semi-public	CNASEA (dec.MoA)		
		organisations			
			Natural Regional Park		
		Environmental public and semi-	(managed by an independant		
		public organisations	organism)		
		Others	· · · · · · · · · · · · · · · · · · ·		
	NGOs				
		Farmers	Syndicates FNSEA		-Farmers union: NLTO
					-environmental co-operatives of
					farmers
		1			141111015

	Forums Cooperation between actors Link between Nuts 2 and	Environmental associations others	CRAE (92-99) Ex of CRAE See above		-Sovon-Fryslân -Landscape Management Fryslân -Private Nature Conservation Organizations -BoerenNatuur Province work out regionally the
	other levels				national policy
Nuts 1	T (*) (* T (*) T				
	Institutional actors and organisations				
	organisations	Local authorities			
		Agricultural public organisations		MoA=MAF (Ministry of	
		rightenturin public organisations		agriculture and Forestry) -IACS	
		Agricultural semi-public organisations			
		Environmental public and semi- public organisations		-MoE	
-		Others			
	NGOs	_			
-		Farmers		Farmers'union:MTK	
		Environmental associations		Finnish association for nature conservation	
		others		-MTT and SYKE: government research institute	
	Forums			Committees, working groups	
	Cooperation between actors			Working groups: part of decision making process	
	Link between Nuts 1 and other levels				
National level					
	Institutional actors and organisations				

		Local authorities		
		Agricultural public organisations	MoA, MoE	-LNV: Dutch Ministry of Agriculture, Nature and Food quality -its agencies: AID, DLG, LASER
		Agricultural semi-public organisations		
		Environmental public and semi- public organisations		-Department of Nature -State forest commission
		Others		
NG	Os			
		Farmers		
		Environmental associations		
		others		
For	rums			-Governance group Wildlife Management (belong to LNV) -Technical working group Wildlife Management (belong to LNV)
Coc	operation between ors			Influence of stakeholders on decision making by administrations -IPO: (Association of Provincies)
· · · · · · · · · · · · · · · · · · ·	k between National l other levels		Decentralisation of MoA (DRAF and DDAF) and of MoE (DIREN)	National objectives have to be declined by the provinces (nuts2)

2d and 3d groups of countries: -Federal states -Unitary states

Desription of embedding in the AES (specify single measure if necessary) **Czech Republic** Belgium Country : Germany Ireland Case Flanders Brandenburg **Czech Republic** Ireland study : district Nuts 4 **Institutional actors** and organisations

		Local authorities			Local authorities	
		Local aution tiles			(nuts5) [self	
					government]	
					In environmental	
					protection, exist	
					since 2001	
		Agricultural public			District office of	
		organisations			MoA= AA	
		organisations			(in	
					implementation)	
					(LA SAPARD/	
					local sapard	
					agency)	
		Agricultural semi-				
		public organisations				
		Environmental				
		public and semi-				
		public organisations				
		Others				
	NGOs					
		Farmers				
		Environmental				
		associations				
		others				
	Forums					
	Cooperation between					
	actors					
	Link between Nuts 3					
	and other levels					
Nuts 3			districts	Counties=districts		
	Institutional actors					
	and organisations					

		Local authorities			Regional authorities [self	
					government] in	
					envir.protection,	
					exist since 2001	
		Agricultural public		-16 authorities for		
		organisations		agriculture		
		Agricultural semi-				
		public organisations				
		Environmental		- authorities for		
		public and semi-		environmental		
		public organisations		protection.		
		Others				
	NGOs					
		Farmers				
		Environmental				
		associations				
		others				
	Forums					
	Cooperation between					
	actors					
	Link between Nuts 3					
Nuts 2	and other levels				Region nuts	Design muta
Inuts 2	Institutional actors		provinces		Region nuts	Region nuts
	and organisations					
	una of Sumparions	Local authorities				-regional
						assemblies (2)
		Agricultural public	-autonomous decentralised public agency		-Regional officies	× /
		organisations	FLA=VLM: 5 provincial divisions		of MoA, ROs	
					-regional officies	

					of SAIF (=?)	
					-Regional	
					Development	
		Agricultural semi-			Agencies RDAs	
		public organisations				
		Environmental				
		public and semi-				
		public organisations				
		Others				
	NGOs					
		Farmers				
		Environmental				
		associations				
		others				
	Forums				Regional	
					Development	
					Agencies (RDAs) =association of	
					institutions	
	Cooperation between				RDAs supervised	
	actors				by Centre for	
	uctors				regional agencies	
	Link between Nuts 3					
	and other levels					
Nuts 1			Independent region	Land	=national level	=national level
	Institutional actors and organisations					
		Local authorities	-Ministry of the Flemish Comunity:	-Ministry for		government
			-Department Environment and Infrastructure	agriculture, enviro		
			-Dep. Economics	nmental,		
			-Flemish agrarian council	protection and		
				regional planning		

			(MLUR)=MoAE		
	Agricultural public organisations	Employment, Internal affairs and Agriculture administrations: ALT componed of 4 divisions included ALT- AMS and ALT-ADL (+programme office) ABKL-APO, which is also payment office) -directorate of FLA, decentralised public agency for implementation of AEss	-The regional authority for Consumer Protection and agriculture LVLF	-MoA, Moe and MoRD (of Rural Development): -Paying agency SAIF (MoA) -Centre for regional development (administration of MoRD)	-Department of Agriculture, MoA
	Agricultural semi- public organisations				-Teagasc
	Environmental public and semi- public organisations		LAGS, Land environmental Authority	-Agency for Nature Conservation and Landscape Protection (ANCLP) -National Parks NP -Protected Landscape Areas administration LPA -czech Inspection of environment (depend of MoE)	-Department of the Environment and Local Government -department of Marine and Natural Ressources -Protection Agency, EPA (semi-state body) -NPWS=national parks
	Others				The Heritage Council
NGOs			Fördergemeinscha ft ökologischer Landbau		

	Farmers	-Farmers union: Boerenbond -independant farmers organization: Flemish Agrarian Center	-distircts groups Landesbauern- verband Brandenburg -DVL:Federation for Landscape conservation	-3 important framers'unions: Agrarian Chamber, Agricultural Association, Unifying Corporate Farms -Association of Private Farmers	-Irish farmers' association IFA -Irish co-operative Oragnisation society
	Environmental associations	Natuurpunt, Bond Beter Leefmilieu	-districts groups of some of the environmental associations of Brandenburg -BUND -Die NaturFreunde (Federation for environmental protection, tourism, and culture. -Naturschutzbund Deutschlan (Nature protection Federation Germany) -WWF-Group Berlin Brandenburg	-Czech association of Nature Protectionnists -Czech Association of Ornithologists	-Irish Forest Industry chain -Irish Timber Growers'associati on -An taisce -Bird Watch Ireland -Coastwatch Ireland
	others				
Forums		-Management Committee,			-Comhar: forum

			-Monitoring Committee		on sustainable development -Monitoring Committe (management of Aes)
	Cooperation between		Programme office is a support for committees		-monitoring
	actors				committe
	Link between Nuts 1				
	and other levels				
National level				 =nuts1 see above	=nuts1 see above
	Institutional actors and organisations				
		Local authorities			
		Agricultural public organisations			
		Agricultural semi-public			
		organisations			
		Environmental public and			
		semi-public organisations			
		Others			
	NGOs	Farmers			
		Environmental associations			
		others			
	Forums				
	Cooperation between actors				
	Link between Nuts 3 and other levels				

			Desription of embeddin	easure if necessary)	
Country :			England	Italy	Italy
Case			North East	Emilia Romagna	Veneto
study :					
Nuts 4					
	Institutional actors and organisations				
		Local authorities		Comunita Montane	=Mountain Communities
		Agricultural public organisations			
		Agricultural semi-public organisations			
		Environmental public and semi- public organisations			
		Others			
	NGOs				
		Farmers			
		Environmental associations			
		others			
	Forums				
	Cooperation between actors				
	Link between Nuts 3 and other levels				
Nuts 3			Counties	Provinces (9)	
	Institutional actors				
	and organisations				

		Local authorities	Counties, local authorities	Province-provincial councillors in agriculture	Province
		Agricultural public organisations			
		Agricultural semi- public organisations			
		Environmental public and semi-public			
		organisations Others			
	NGOs	Farmers		Organizations of farmers	Oraganizations of farmers
		Environmental associations			
		others			
	Forums			Coordination Committee between Region and local authority	Coordination Committee between Region and local authorities
	Cooperation between actors				
	Link between Nuts 3 and other levels				
Nuts 2				Region	
	Institutional actors and organisations				
		Local authorities		Region Emilia Romagna	Region Veneto (Consiglio regionale, Giunta Regionale)
		Agricultural public organisations		Agency for agriculture AGREA: payment agency	AVEPA: agency for agricultural payments
		Agricultural semi- public organisations		CAA: Centri di assistenza agricola	

		Environmental public			ARPA
		and semi-public		(Ente Parco) ARPA (agenzia regionale	Natural parks institutions
		organisations		prevenzione e ambiente)	
-		Others			
	NGOs				
	1005	Farmers		-3 important	-3 important
		r ar mer s		organizations of farmers	oragnaizations of farmers
				-Producers organisations	-regional cooperatives
				-agricultural co-	-regional cooperatives
				operatives	
		Environmental		-Several NGOs	-most important are WWF
		associations			and LIPU
are		others			
	Forums			-Consulta agricola	
				regionale	
				-Coordination	
				Committee : regional and	
				local authorites	
	Cooperation			Working groups and	
	between actors			consultation on policies	
	Link between Nuts				
	2 and other levels				
Nuts 1			Region nuts		
	Institutional actors				
	and organisations				
		Local authorities	-Government Regional Offices		
			(GROs°) (devoluted by		
			DEFRA)		
		Agricultural public	-Regional Development		
		organisations	Agency-99		
			-Regional Programming		

			Groups, RPG)		
		Agricultural semi-			
		public organisations			
		Environmental public	-National Park authorities:		
		and semi-public	landscape protection, and public		
		organisations	access		
		Others			
	NGOs				
		Farmers			
		Environmental			
		associations			
		others			
	Forums		Regional ERDP Consultation		
			Group (RCG): consultation on		
			implementation		
	Cooperation		Recommandation of RCG to		
	between actors		RPG for implementation of		
			ERDP,		
	Link between Nuts		NSG-RPG		
	1 and other levels		RCG-NCG		
National level					
	Institutional actors		DEFRA=MoAE		
	and organisations				
	0	Local authorities	National Strategy Group		
		Agricultural public	-Countryside Agency*:	MoA	MoA=MIPAF
		organisations	-Rural Development Service,	INEA (instituto	
			RDS) on behalf of DEFRA	Nazionale di EcoNomia	
			-Rural Payments Agency	Agraria)	
		Agricultural semi-			

	public organisations			
	Environmental public	-English Nature*:	MoE	MoE
	and semi-public	-Environmental Agency*:		
	organisations	-Forestry Commission*: english		
		forest strategy		
		*funded by DEFRA		
	Others			
NGOs				
	Farmers			
	Environmental	NGOS: RSPB, CPRE, WWFN,		
	associations	wildlife trust, National Trust		
	others			
Forums		National ERDP Consultation		
		Group (NCG)		
Cooperation		Consultation groups		
between actors				
Link between Nuts				
3 and other levels				

Table B: Existence of Agri-environmental programs before 2078/92:

Case-studies	Existence of agri- environemental measure before 2078/92 (Y/N)	EU regulation	Horizontal/vertical	Eligibilty	duration	Link with following AESs
Basse Normandie	OGAF-environment	Art.19 of	Verticality		4 years	Yes, precursor of
	scheme in 4 pilots	Reg.797/85				CTEs
	areas and then					
	extended to 61					
	operations					

	(Sustainable Farm Development Plan). Stopped in 98					
Veneto	???					
Emilia Romagna	MiNor initiatives	Under reg797				
Brandenburg	(1)Contractual nature conservation (2)extensification measures	(1)since 91 but what Reg?(2)according to 2328/91	(1)vertical (2)horizontal	(1)Farms in nature reserves and biotopes(2)all farmers	(1)One year	(1)Still contractedin 2003(2) included inKULAP in 94
Czech Republic	Yes	Non EU member	horizontal			
Flanders	-AESs like voluntary land consolidation (preserv landscape) -Manure programs	-Not under EU reg -91/676/EEG translated in decrees	-depends on schemes -vertical	-Voluntary farmers -in targeted areas		
North East England	ESAs	Art.19 of Reg.797/85	vertical	Farmers of designated areas	10 years	Yes
Ireland	-Control of farmyard pollution CFP:89 -ESAs: 91 to 94 (till REPS)	-Art.19 of Reg.797/85 for CFP???	-CFP: horizontal? -ESA: vertical	-ESA:All farmers		Yes, learning experience for REPS
Finland	-set-aside Scheme, Fertiliser Tax, afforestation scheme - <u>national</u> <u>environmental</u> <u>programme</u> for <u>rural areas</u>	Not yet in EU, Entered in EU in 95	horizontal	Whole country, voluntary		First AE programme
Friesland	-"Green papers", 1975 -BBO 1983 -RBO 88 -RBO8 93	75/268/EC	vertical		-6years and then 5 years.	Yes, precursor of schemes on wildlife and landscapes.

Glossary

AES: Agri-environmental schemes AEM: Agri-environmental measures GFP: Good Farming Practice IACS: Integrated Administration and Control System LFA: Less Favoured Area MoA: Ministry in charge of Agriculture MoE: Ministry in charge of the Environment MoAE: Ministry in charge of both Agriculture and the Environment NGO: Non-governmental organisation RDP: Rural Development Plan (Reg. (EC) 1257/99) SAPARD: Special Action for Pre-Accession Measures for Agriculture and Rural Development

Belgium:

Administrations of the MoA: ABKL: Administration for Management and Quality of Agricultural Production ALT: Flemish Agriculture and Horticulture Administration ALT-AM&S: Division for Agricultural Policy Analysis ALT-ADL: Sustainable Agriculture Division VLM: Flemish Land Agency

Czech Republic: HRDP: Horizontal Rural Development Plan LAPLA: Landscape and Nature Protection Administration NP: National Parks PLA: Protected Landscape Area SAIF: State Agricultural Intervention Fund SFEP: State Fund for Environment Protection VUZE: Research Institute of Agricultural Economics

Finland:

EEDC: Employement and Economic Development Centres.

France:

ADASEA: Association départementale d'aménagement des structures des exploitations agricoles; Non-profit association whose members are farmers' unions, the body in charge of farm structures, experts (farm accountants, real estate and land value specialists) and the Ministry of Agriculture.

CAD: Contrats d'agriculture durable; Sustainable Farm Contract which replaces CTE scheme and which is simpler and focusing on major environmental issues.

CDOA: *Commission Départementale d'Orientation Agricole*; NUTS 3 level commission for agricultural guidance with representatives of administration, local communities, agricultural professional organisations, farmers' unions, farmers', producers, environmental and consumers' associations and relevant experts; advisory role for the Prefect

CNASEA: *Centre National d'aménagement des structures des exploitations agricoles*; National Agency of Farm Structure Improvement, a public body acting on behalf the Ministry of Agriculture with regional branches at the NUTS 2 level and EU-recognised paying agency CTE: *Contrat Territorial d'Exploitation*; Farming Territorial Contracts

DDAF: *Direction Départementale de l'Agriculture et de la Forêt*; decentralised service of the Ministry of Agriculture at the NUTS 3 level DRAF: *Direction Régionale de l'Agriculture et de la Forêt*; decentralised service of the Ministry of Agriculture at the NUTS 2 level

DIREN: Direction Régionale de l'Environnement; decentralised service of the Ministry of Environment at the NUTS 2 level

OGAF: *Opération Groupée d'Aménagement Foncier*; Equivalent to an integrated land management operation

OLAE: Opérations Locales agri-environnementales; Agri-environmental local operations

ONIC/ONIOL: Office national interprofessionnel des Céréales/ Des Oléoprotéagineux; Those institutes manage crops and CAP funding attributed to crops. They are the competent institutes to implement and pay rotational measure instead of the CNASEA.

PDRN: Plan de développement rural national; National Rural Development Programme

PHAE: *Prime herbagère Agro-environnementale*; The Grazing Agro-environmental Scheme has replaced in 2003 the grassland premium scheme (*i.e.* PMSEE).

PMSEE: Prime au Maintien des Systèmes d'Elevage Extensif; Grassland premium scheme (replaced in 2003 by the PHAE).

Germany:

GAK: Common Task "Improvement of Agricultural Structures and Costal Protection"
KULAP: *Kulturlandschaftsprogramm* / AEMs in Brandenburg
LUA: *Landesumweltamt* (Land environmental authority, NUTS 1)
LVL: *Landesamt für Verbraucherschutz und Landwirtschaft* (Land Authority for Consumer Protection and Agriculture, NUTS 1)
LVLF: *Landesamt für Verbraucherschutz, Landwirtschaft und Flurneuordnung* (Land Authority for Consumer Protection, Agriculture and Land Consolidation, NUTS 1)
MLUR: *Brandenburger Ministerium für Landwirtschaft, Umweltschutz und Raumordnung* (Ministry of Agriculture, Environmental Protection and Regional Planning of Brandenburg, NUTS1)
MLUV: *Brandenburger Ministerium für Ländliche Entwicklung, Umwelt und Verbraucherschutz* (Ministry of Rural Development, Environment and Consumer Protection of Brandenburg, NUTS 1)

Ireland:

ESA: Environmental Sensitive Area NHA: Natural Heritage Area NPWS: National Parks and Wildlife Service REPS: Rural Environment Protection Scheme SAC: Special Area of Conservation SPA: Special Protection Area

Italy:

AGEA: Agency for Agricultural Payments AGREA: Regional Payment Agency of Emilia-Romagna (*Agenzia Regionale per le Erogazioni in Agricoltura*) AVEPA: Veneto Region Agency for Agricultural Payments CAA: Centre of Agricultural Assistance provides procedural assisstance to AGREA with processing applications INEA: *Istituto Nazionale di Economia Agraria* LIPU= Lega Italiana Protezione Uccelli MIPAF= Ministry for Agriculture and Forest Policies

The Netherlands:

LNV: Ministry of Agriculture, Nature and Food SAN: Subsidy Agricultural Nature Management DLG: Governmental organisation/agency of LVN AIG: Governmental organisation/agency of LVN LASER: Governmental organisation/agency of LVN

UK:

CSS: Countryside Stewardship Scheme DEFRA: Department for Environment, Food and Rural Affaires ELS: Entry-Level Stewardship ERDP: English rural Development Programme ESA: Environmentally Sensitive Area ESS: Environmental Stewardship Scheme HLS: Higher-Level Stewardship NCG: National Consultation Groups NSG: National Strategy Group RCG: Regional Consultation Groups RDS: Rural Development Service RPG: Regional Programming Groups