

Holocene-scale fire dynamics of central European temperate spruce-beech forests

Vachel Carter, Alice Moravcová, Richard Chiverrell, Jennifer Clear, Walter Finsinger, Dagmar Dreslerová, Karen Halsall, Petr Kuneš

▶ To cite this version:

Vachel Carter, Alice Moravcová, Richard Chiverrell, Jennifer Clear, Walter Finsinger, et al.. Holocenescale fire dynamics of central European temperate spruce-beech forests. Quaternary Science Reviews, 2018, 191, pp.15 - 30. 10.1016/j.quascirev.2018.05.001 . hal-01813530

HAL Id: hal-01813530 https://hal.science/hal-01813530

Submitted on 30 Oct 2020

HAL is a multi-disciplinary open access archive for the deposit and dissemination of scientific research documents, whether they are published or not. The documents may come from teaching and research institutions in France or abroad, or from public or private research centers. L'archive ouverte pluridisciplinaire **HAL**, est destinée au dépôt et à la diffusion de documents scientifiques de niveau recherche, publiés ou non, émanant des établissements d'enseignement et de recherche français ou étrangers, des laboratoires publics ou privés.

1	Holocene-scale fire dynamics of central European temperate spruce-beech forests
2	
3	Vachel A. Carter ^{1*} , Alice Moravcová ¹ , Richard C. Chiverrell ² , Jennifer L. Clear ^{3,4} , Walter
4	Finsinger ⁵ , Dagmar Dreslerová ⁶ , Karen Halsall ² , Petr Kuneš ¹
5	
6	¹ Department of Botany, Faculty of Science, Charles University, Prague, Czech Republic
7	² Department of Geography and Planning, University of Liverpool, Liverpool, United Kingdom
8	³ Department of Geography and Environmental Science, Liverpool Hope University, Liverpool,
9	United Kingdom
10	⁴ Department of Forest Ecology, Faculty of Forestry and Wood Science, Czech University of
11	Life Science, Prague, Czech Republic
12	⁵ Palaeoecology, ISEM (UMR 5554 CNRS/UM/EPHE), University of Montpellier, Place E.
13	Bataillon, Montpellier, France
14	⁶ Institute of Archaeology of the Czech Academy of Sciences, Prague, Czech Republic
15	
16	Correspondence:
17	Dr. Vachel A. Carter
18	vachel.carter@gmail.com
19	Written for submission to Quaternary Science Reviews
20	
21	
22	

Abstract 24

25

This study investigated the long-term role and drivers of fire in the central European temperate spruce-beech forests from Prášilské jezero, Czech Republic. The results illustrate the complex 26 relationship between broad-scale climate, vegetation composition, and local human activities on 27 fire throughout the Holocene. Biomass burning was the highest (average 3 fires/1000 years) and 28 most severe during the early Holocene when fire resistant taxa (Pinus, Corvlus and Betula) 29 dominated. Using a Generalized Additive Model to assess the response of dominant canopy taxa 30 to changes in biomass burning and fire severity, response curves demonstrate a positive 31 relationship (p < 0.01) between fire resistant taxa and increases in biomass burning. Norway 32 33 spruce (*Picea abies*) established ~10,000 cal yr BP and expanded during peak biomass burning. Response curves show a slight negative relationship with *Picea* and increasing biomass burning, 34 and a positive relationship with increasing fire severity. This suggests that central European 35 36 spruce forests may not be significantly impacted by fire. Regional biomass burning dramatically decreased with the expansion of fire sensitive taxa (e.g. Fagus sylvatica) ~6500 cal yr BP, yet no 37 dramatic reduction in local fire frequency occurred. This suggests either human activities or rare 38 fire-promoting climatic events were important in shaping local fire regimes. Fire activity peaked 39 (6 fires/1000 years) ~2500 cal yr BP and paralleled increases in anthropogenic pollen indicators. 40 *Fagus* response curves illustrates a negative (p < 0.01) relationship with increasing biomass 41 burning and fire severity suggesting that natural Fagus forests may be increasingly vulnerable to 42 projected increases in wildfire occurrence. 43

44

Keywords 45

Climate; Fire; Holocene; Macrofossils; Paleoecology; Pollen; Sedimentary charcoal; 46

48	Highlights
49	• First high-resolution fire-history record to discuss fire frequency from natural spruce-
50	beech temperate forests in the Šumava Mountains, central Europe
51	• Fire has been an important disturbance agent in central Europe for the past 10,000 years
52	• Climate and vegetation were the primary drivers of fire in the early Holocene
53	• Humans activities were likely secondary drivers of fire throughout the Holocene
54	• Beech may be one of the most vulnerable species to projected increases in temperatures,
55	heat stress, and risk of wildfires in central Europe.
56	
57	1. Introduction
58	Fire is an important disturbance agent driving changes in vegetation composition, ecosystem
59	structure and function, and nutrient cycling (Boerner, 1983; Bowman et al., 2009; Carcaillet et
60	al., 2002; Whitlock et al., 2003). Paleoecological studies have documented the vital role of
61	climate, vegetation, and human activities on global fire activity over millennia (Marlon et al.,
62	2013; Power et al., 2008). Yet, knowledge gaps pertaining to the long-term role of fire in
63	particular regions, specifically central Europe, still exist (Feurdean et al., 2012; Feurdean and
64	Vannière, 2017). More important is the lack in understanding how forest canopy taxa will
65	respond to changing fire regimes as a result of anthropogenically-induced climate change.
66	Temperate forest fires in central Europe are often considered as a negligible ecosystem
67	disturbance (Adámek et al., 2015) because of the assumed low flammability of deciduous forests
68	(Ellenberg, 1982). Yet, over the past decade emerging literature has demonstrated that fires have
69	occurred for millennia in central European forested ecosystems (e.g. Clark et al., 1989; Bobek et

al. 2017; Niklasson et al., 2010; Novák et al. 2012). However, crucial parameters of fire regimes
i.e. fire frequency and drivers of biomass burning, are neither fully understood nor discussed
(Niklasson et al., 2010), specifically from central European Norway spruce (*Picea abies*) and
European beech (*Fagus sylvatica*) forests.

Climate models predict more frequent and extreme climatic events such as heat-waves and 74 droughts throughout Europe (Rajczak et al., 2013; Seneviratne et al. 2012), which can elevate fire 75 76 risk and impact on vegetation (Camia et al., 2017; Lavelle et al., 2014; Linder et al., 2014). For instance, as a result of increasing temperature and drought, the susceptibility of mountain plant 77 communities to mortality has increased (Allen et al., 2010). Because extreme climatic events also 78 79 contribute to an increase in fire risk, composition and structure of particular plant communities may adapt to include more thermophilic species (Gottfried et al., 2012), thus favoring more fire-80 prone ecosystems. As future projections suggest an increase in fire risk in central European 81 82 ecosystems by the end of the 21st century (Lung et al., 2013), it is important to understand longterm fire dynamics in order to determine how increasing wildfire activity may impact future 83 84 temperate forests.

Fire activity is determined by both top-down (e.g. climate) and bottom-up (e.g. 85 vegetation and human activities) drivers which combine to create different fire regimes across 86 varying spatial and temporal scales. Climate variability is considered to be the dominant top-87 down driver of fire through its influence on broad-scale energy budgets and variations in 88 moisture and temperature, which typically results in regional to continental-scale 89 synchronization of fire activity (Falk et al., 2011). Local factors such as topography (i.e. slope 90 and aspect) and fuel type (i.e. vegetation composition) typically create different mosaics of fire 91 severities (Falk et al., 2011). However, human land use also significantly influences local fire 92

regimes (Gill and Taylor, 2009), yet estimating the extent and magnitude of human-caused fires
and land-use activities on natural fire regimes has proven to be difficult (see Kaplan et al., 2016).
Because top-down and bottom-up factors vary spatially and temporally (Courtney-Mustaphi et
al., 2013; Gavin et al., 2003; Gedalof, 2011), long-term fire histories are necessary in order to
investigate the relationship between drivers of fire and their influence on local fire regimes
(Whitlock et al., 2010).

99 As the role of fire in central European temperate forests is often deemed unimportant, there is a clear lack of understanding in: i) the relative importance and role of fire in these 100 forests, and ii) the relationship between the dominant forest canopy taxa and changing fire 101 102 regimes (i.e. changes in biomass burning and fire severities). To fill these gaps, we present a ~11,500-year high-resolution paleoecological reconstruction of vegetation dynamics and fire 103 history from lacustrine sediments obtained from Prášilské jezero (Šumava Mountains, Czech 104 105 Republic). This record explores for the first time drivers of fire dynamics in these primary temperate spruce-beech forests. The main objectives are to: 1) identify the key drivers of 106 107 Holocene fire regimes; and 2) assess the response of the dominant forest canopy to changes in biomass burning and fire severities. 108

109

110 2. Study area

Prášilské jezero (49° 04′ 30.684" N, 13° 23′59.136" E, 1079 m a.s.l.) (Fig. 1) is located
within the unmanaged portion of Šumava National Park within a relatively steep glacial cirque,
which deglaciated ~14,000 years ago (Mentlík et al., 2010). Tree-covered flanks extend 200-300
m above the lake. It is a small oligotrophic lake (3.7 ha) with a relatively large (52 ha)
catchment, and a catchment area to lake volume ratio of 1.93 (Vrba et al., 1996, 2000). The

catchment bedrock is composed of metamorphic crystalline rocks with gneiss, migmatite, and
quartzite with local areas of granite (Mentlik et al., 2010; Pelc and Šebesta, 1994).

The surrounding vegetation is dominated by Norway spruce with minor components of
European beech, rowan (*Sorbus aucuparia* L.), silver birch (*Betula pendula* Roth), sycamore

120 maple (Acer pseudoplatanus L.), and silver fir (Abies alba Mill.). The understory is dominated

121 by common mountainous spruce forest vegetation such as grasses (Avenella flexuosa L.,

122 Calamagrostis villosa J.F. Gmel., Luzula sylvatica Huds.), herbs (Prenanthes purpurea L.,

123 Senecio ovatus Willd., Soldanella montana Willd., Trientalis europaea L.), and small shrubs

124 (Rubus idaeus L., Vaccinium myrtillus L., V. vitis-idaea L.). Sedges and shade-tolerant species

125 (Carex canescens L., C. echinata Murray, Juncus effusus L., J. filiformis L., Oxalis acetosella

126 L.) occur in shady and mesic areas along the inflowing stream, Jezerní potok. Ferns (Athyrium

127 distentifolium Tausch ex Opiz, Blechnum spicant L., Dryopteris dilatata Hoffm.) and ground

128 pine (*Lycopodium annotinum* L.) are also common in the understory vegetation.

Based on >50-year long meteorological data (Czech Hydrometeorological Institute) from the closest weather station, Churáňov (Fig. 1), the modern Šumava region is characterized as a semi-humid continental climate with wet and cold winters, and wet and mild summers with an interpolated mean annual temperature and precipitation of 4.5°C and 941 mm year⁻¹.

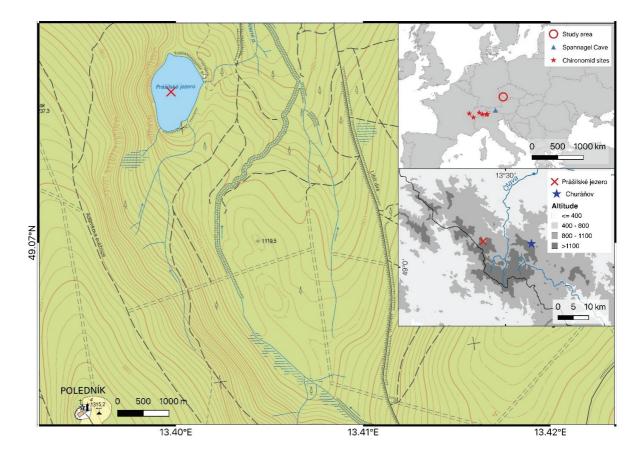


Fig. 1. Site map of Prášilské jezero (red 'x') located in the Šumava Mountains of south-western
Czech Republic (red circle). The red stars (Heiri et al., 2015) and blue triangle (Fohlmeister et

al., 2013) show the localities used to reconstruct central European Holocene-climate.

138 Meteorological data from Churáňov weather station (blue star), located approximately 20 km

139 from Prášilské jezero, were used in this study to create a local macrophysical climate model

140 (Bryson, 2005).

- 141
- 142 **3. Methods**

143 *3.1 Core retrieval, sediment limnology and radiocarbon dating*

In August 2015 a 2.18 m sediment profile comprising of one gravity core (PRA15-2GC)
and two parallel and overlapping long-cores (PRA 15–2–1 and PRA 15–2–2) were collected

from the deepest (14.8 m) part of Prášilské jezero from a floating platform. The sediment-water 146 interface was collected using a gravity corer (Boyle, 1995), and the longer profiles with a 147 Russian corer (1.5 x 0.075 m). Sediments were taken back to the University of Liverpool where 148 they were subsampled at high-resolution (contiguous 0.5 cm intervals). Samples were then 149 shipped to Charles University where the paleoecological analyses were conducted. 150 Age-depth relationships were established using ten ¹⁴C and a ²¹⁰Pb series (Appleby, 151 1978) (Table SI1). Age-depth relationships were modelled in a Bayesian framework using 152 153 'BACON' (Blaaw and Christen, 2011) using the ²¹⁰Pb and ¹⁴C dates. All ¹⁴C dates were calibrated with the IntCal13 dataset (Reimer et al., 2013), and a Student-t distribution was used 154 to account for scatter in the ¹⁴C measurements, and for statistical outliers (Blaauw and Christen, 155 2011). The weighted mean modelled ages against depth were smoothed using a 21-point moving 156 average (Fig. 2), and used to calculate sediment, pollen, and charcoal accumulation rates. 157

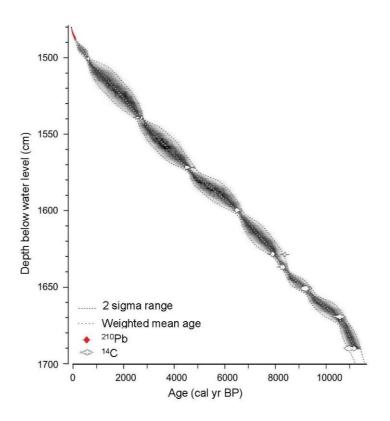




Fig. 2. Age-depth model for Prášilské jezero. Age-depth relationships were established using ten
¹⁴C and a ²¹⁰Pb series (Appleby, 1978). The ages were modelled in 'BACON' (Blaauw and
Christen, 2011) using the IntCal13 dataset for ¹⁴C ages (Reimer et al., 2013). A Student-*t*distribution was used to account for both scatter in the measurements and statistical outliers.

165 3.2 Plant macrofossils and pollen analysis

To investigate the connection between the local fire history and local vegetation development, plant macrofossils were analyzed at 1 - 2.5 cm resolution. Sample volume was measured by measuring the displacement of water (on average 6 cm³), and then washed through a 100-µm sieve following Birks (2007). Plant macrofossils (needles, seeds, buds, bud scales, etc.) were counted under a stereomicroscope at 15 - 45 x magnification and identified with the aid of identification keys (Cappers et al., 2006; Bojňanský and Fargašová, 2007; Katz et al., 172 1965; Tomlinson, 1985), and by comparing macrofossils with the reference material stored in the 173 Herbarium at Charles University. Identifiable charred macrofossil particles >1 mm were counted 174 in order to support the reconstruction of the local fire history (see section 3.3). Concentrations of 175 plant macrofossils were adjusted to a constant volume of 10 cm³. Seeds from terrestrial herbs and 176 small shrubs (Asteraceae, *Epilobium angustifolium, Epilobium* sp., Poaceae, *Rubus* agg.) were 177 summed together to estimate landscape openness.

178 Pollen analysis was conducted at 1 - 2 cm resolution to reconstruct the vegetation history. For each sample, 0.5 cm³ was processed using standard procedures (Faegri et al., 1989). 179 Prior-to pollen processing, a *Lycopodium* tablet was added to each sample as an exotic tracer to 180 181 estimate pollen concentration and pollen accumulation rates (PAR; grains cm⁻² yr⁻¹) (Stockmarr, 1972). A minimum of 500 pollen grains were counted in each sample with the aid of reference 182 material and identification keys (Beug, 2004; Punt 1976 - 1996). Pollen counts were converted 183 184 into pollen percentages based on the abundance of each pollen type relative to the sum of all identified terrestrial pollen. Total herb percentages were used to estimate landscape openness, 185 while the summed percentages of *Plantago lanceolata*, *Plantago.sp., Triticum*-type, *Secale*-type, 186 and Cerealia-type were used as traditional human indicator species. The pollen profile was 187 divided into statistically significant pollen assemblage zones based on optimal splitting the sum-188 of-squares using the broken-stick model (Bennett, 1996). The plant macrofossil and pollen 189 records were visualized against the calibrated age-depth model using Tilia 2.0.41 software 190 (Grimm, 2004). 191

192

193 *3.3 Charcoal analysis*

194 *3.3.1. Sample treatment and microscope analysis*

Microscopic and macroscopic charcoal particles were used to reconstruct both regional 195 and local fire histories. Microscopic charcoal has been shown to be indicative of regional fire 196 activity within a radius of 20 – 100 km of a site (MacDonald et al., 1991; Tinner et al., 1998; 197 Whitlock and Larsen, 2001). Theoretical calibrations between fire and charcoal deposition 198 suggest that macroscopic charcoal peaks most accurately reflect local fires (<3 km from coring 199 site), while variations of total macroscopic charcoal abundance reflect regional biomass burning 200 201 trends (~50 km from coring site) (Higuera et al., 2007, 2010; Peters and Higuera, 2007; Adolf et al., 2017). 202

Microscopic charcoal was counted on pollen slides and was identified as being black, 203 opaque, and angular in shape (Clark, 1988), while macroscopic charcoal was prepared (after 204 Mooney and Tinner, 2011) by disaggregating contiguous 0.4 - 1 cm³ samples in a 20 ml solution 205 of dilute sodium hexametaphosphate and 10 ml potassium hydroxide (5%). Macroscopic 206 207 charcoal samples were washed gently through a 250-um sieve and then bleached using 1 - 2 ml of sodium hypochlorite (8%: NaOCl) for the minimum time (up to 12 hours) necessary to 208 achieve a consistent bleaching effect. The bleaching process was carefully monitored as bleach 209 digests charcoal particles that are not fully charred, thus potentially reducing their size, 210 particularly if the sample contains little organic material (Schlachter and Horn, 2010). The 211 samples were then washed gently through a 125-µm sieve, and macroscopic charcoal particle 212 counts were recorded with the use of a low power binocular microscope. Charcoal area 213 measurements were made using digital greyscale images using a 137 - 255 greyscale threshold 214 in ImageJ software (https://imagej.nih.gov/ij/). Macroscopic charcoal counts and area 215 measurements were transformed to concentrations (particles cm⁻³) and accumulation rates 216

(particles cm⁻² yr⁻¹; mm² cm⁻³). Macroscopic charcoal accumulation rate will be denoted as
 CHAR_C (the number of particles cm⁻² yr⁻¹) and CHAR_A (the area of particles mm² cm⁻² yr⁻¹).

220 *3.3.2. Fire episode detection and change point analysis*

To determine the regional fire history, the macroscopic charcoal records (CHAR_C and 221 CHAR_A) were first interpolated to a constant temporal resolution (median: 28 years sample⁻¹), 222 and then broken into a low-frequency component (charcoal background (BCHAR)) and a peak 223 component (CHAR_{peak}) using the CharAnalysis software (Higuera et al., 2009). The BCHAR 224 component was determined using a robust LOWESS regression with a moving-window width of 225 600 years which resulted in a robust signal-to-noise index (SNI) >3.0 (Kelly et al., 2011). 226 CHAR_{peak} values were calculated as residuals from BCHAR, and CHAR_{peaks} were evaluated 227 228 using the 99th percentile of a Gaussian mixture model that aimed at separating peak samples representing actual fire events from surrounding noise in the CHAR_{peak} series. The identified 229 CHAR_{peakC} were further screened with the minimum count peak-screening test (Gavin et al., 230 2006; Higuera et al., 2010). CHAR_{peakA} were screened with the method proposed by Finsinger et 231 al. (2014) using the software, ARCO ('charcoal ARea-COunts.') v.1.0 (available at 232 github.com/wfinsinger/ARCO). Fire frequencies (fires kyr⁻¹) and fire-return intervals (FRI; the 233 total number of years between adjacent fire episodes) were smoothed using a 1000-year window. 234 Lastly, peak magnitude (the total charcoal abundance associated with each fire episode) was used 235 as a qualitative measure of fire severity (Colombaroli et al., 2010; Feurdean et al., 2017; Keeley, 236 2009; Minckley and Long, 2016; Robichaud, 2000). 237

Change point analysis was used to determine significant changes in biomass burningbased on variations in both the mean and variance of the total CHAR records (Killick et al.,

240 2012) using the 'change point' v2.2.2 package (Finsinger et al., 2016; Killick et al., 2014; R Core
241 Development Team, 2012). We also tested the potential effect of sedimentation-rate change on
242 change point detection following Finsinger et al. (2016).

243

244 3.5 Regression analysis

In order to describe the relationship between the dominant forest canopy taxa and 245 changes in fire regimes at Prášilské jezero, a Generalized Additive Model was used (GAM; 246 Hastie and Tibshirani, 1986) using the 'mgcv' v1.8-12 package (Wood, 2006). A GAM is a 247 semi-parametric extension of a generalized linear model that uses a link function to establish a 248 249 relationship between the mean response variable (i.e. the dependent variable; PAR of the six dominant forest canopy taxa; Abies, Betula, Corylus, Fagus, Picea, and Pinus) and a smoothed 250 predictor variable(s) (i.e. the independent variable; CHAR_A and peak magnitude) (Birks, 2012). 251 252 The default setting for GAMs, a Gaussian error distribution and an identity link function, were used in this study. Both the response variables and the predicator variables were logged to 253 stabilize the variance between the two datasets. P-values were implemented in the function 254 summary.gam of the 'mgcv' R package, v1.8-12. 255

256

257 3.4 Climate model

Locally derived paleoclimate proxies are scarce in central Europe making it difficult to
interpret macro-scale changes in climate and their influences on fuel and fire occurrence.
However, previous paleoecological studies have demonstrated the effectiveness of
macrophysical climate models (MCM) as independent climate data sources (Dreslerová, 2012;
Higgins and MacFadden, 2009; Jamrichová et al., 2014; Kuneš et al., 2015; Riehl et al., 2009).

The MCM is an alternative to iterative general circulation models (GCMs) and uses a top-down 263 approach rather than a bottom-up approach to model building. While MCMs are simpler than 264 GCMs, MCMs illustrate the main trends in site-specific climatic changes. Essentially the MCM 265 is a heat-budget model derived from the basic principles of synoptic climatology, and variations 266 in atmospheric transparency, as well as orbital forcing (Bryson, 2005). The model calculates 267 monthly values in 100-year intervals using modules that consist of internal boundary conditions 268 (i.e., subtropical highs, jet streams and Intertropical convergence), external orbital forcing, and 269 volcanic eruptions for the past 40,000 years. The modules are then assembled into a site-specific 270 model that is calibrated by using a locally derived time series of meteorological data (here, the 271 272 Churáňov weather station record).

In addition, we compared the MCM model with independent paleoclimate records obtained from public repositories; a stacked reconstruction of July temperature from multiple sites across central Europe (Heiri et al., 2015), and a reconstruction of winter temperature from Spannagel Cave, Austria (Fohlmeister et al., 2013) (Fig. 1).

277

278 **4. Results**

279 4.1 Reconstructed fire history

Macroscopic CHAR_c and CHAR_A are strongly correlated (Pearson's *r* coefficient = 0.74, p-value < 0.001). CHAR_c and CHAR_A records show similar trends in biomass burning with the highest BCHAR values occurring during the early Holocene between 11,000 and ~6500 cal yr BP when CHAR abruptly decreased (Fig. 3). CHAR_A values increase again briefly ~6000 cal yr BP, between 4600 and ~3300 cal yr BP, and over the past ~1800 years. These periods of increased biomass burning correspond to the significant zones detected by change point analysis (Fig. 4). Micro-CHAR similarly captures this general trend of increased values between 11,500
and ~8500 cal yr BP, minimum values between 8000 and 500 cal yr BP, and increasing values
over the past 500 years.

The SNI generally exceeded the critical threshold of 3.0 suggesting the records are both 289 suitable for peak-detection analysis during most periods of time (Kelly et al., 2011) (see 290 Appendix Fig. 1). Overall, CHAR_C identified 30 fire episodes, while CHAR_A identified 24 fire 291 292 episodes. Both CHAR_C and CHAR_A records show high fire frequencies centered in the early-to mid-Holocene (10,000 – 7000 cal yr BP) and late Holocene (past c. 1,000 years) (Fig. 3a and c), 293 reflecting the regional biomass burning trends derived from the BCHAR record. However, the 294 295 fire frequency records based on $CHAR_C$ and $CHAR_A$ differ between 7000 – ~1000 cal yr BP; whereas CHAR_C-inferred fire frequency is low, CHAR_A-inferred fire frequency is stable with the 296 highest values around 2500 cal yr BP. Reconstructed fire frequency based on CHARA suggests 297 298 an average of c. 3 fires/1000 years (FRI = \sim 333 years) between 10,000 - 7000 cal yr BP. CHAR_A fire frequencies were slightly lower (average of 2 fires/1000 years (FRI = \sim 500 years)) between 299 6000 cal yr BP and present, except around ~2500 cal yr BP when CHAR_A fire frequency 300 increased to an average of 6 fires/1000 years (FRI = \sim 166 years). 301 While peak magnitudes varied in size (CHAR_C ranged between 0 and 15 particles cm⁻² 302 peak⁻¹; CHAR_A ranged between 0 and 3.9 particles cm⁻² peak⁻¹), the records show similar trends 303 of higher peak magnitudes in the early- to mid-Holocene, and lower peak magnitudes after 304 ~6500 cal yr BP. 305

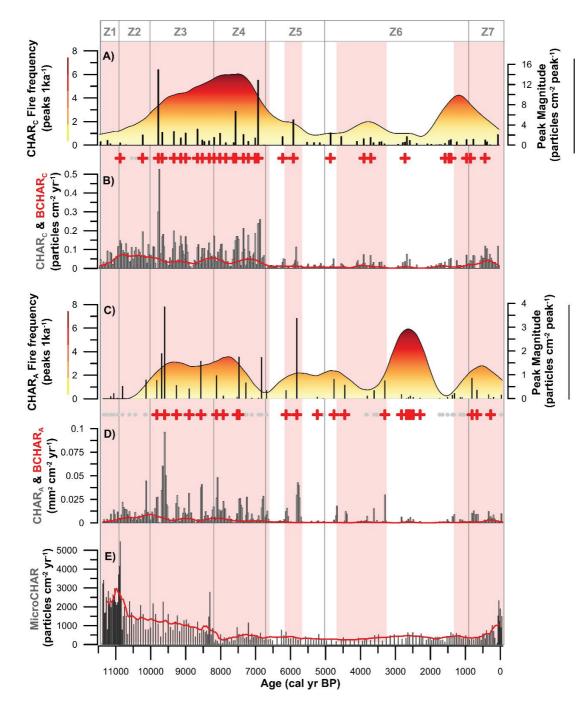




Fig. 3. Reconstructed fire history for Prášilské jezero based on macroscopic charcoal counts
(CHAR_C: A-B), macroscopic charcoal areas (CHAR_A: C-D), and microscopic charcoal counts
(MicroCHAR: E). A) and C): smoothed fire-frequency records (yellow-red shading), peakmagnitude records (black vertical bars), and significant fire episodes (red crosses) and non-

significant fire episodes (grey dots); B) and D): macroscopic charcoal accumulation rate (dark grey vertical bars), and the charcoal background records (BCHAR; red continuous line); E): MicroCHAR (dark grey vertical bars) values with a loess smoother using a window width of 11 (red line). Pink vertical bands highlight periods of higher CHAR_A values as detected by change point analysis (see Fig. 4). Grey vertical lines are associated with the statistically significant pollen zones detected by broken stick analysis (labelled Z1 - Z7).

318

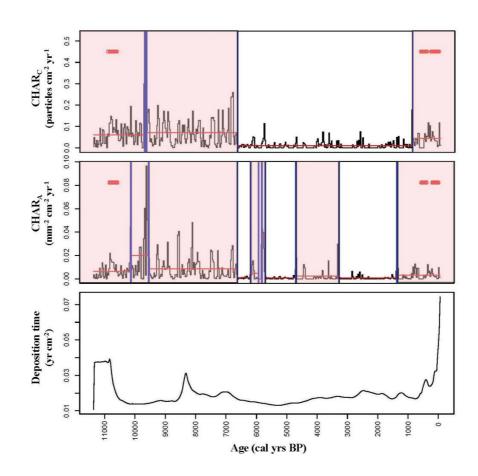


Fig. 4. Comparison between change point analysis based on macroscopic charcoal counts
 (CHAR_C; top), macroscopic charcoal area (CHAR_A; middle), and sample deposition time

322 (bottom) for Prášilské jezero. Vertical blue lines indicate change points in the CHAR records.
323 Primary zones of elevated biomass burning are depicted by the areas shaded in pink.

324

4.2 Reconstructed vegetation history

325 The pollen percentage profile was divided into seven statistically significant pollenassemblage zones. Zones 1 - 4 (11,500 - 6700 cal yr BP) are characterized by high percentages 326 of Pinus, Corylus, Betula and herbs (Fig. 5). High concentrations of Pinus, Betula, herbs, and 327 charred macrofossil remains (> 1 mm) were also found throughout Zones 1 - 4 (Fig. 5). High 328 concentrations of Juncus macrofossil remains were also present during Zones 1 - 4 (See 329 Appendix Fig. 2). During Zone 3 (10,000 - 8300 cal yr BP), Picea pollen percentages increased, 330 as did Picea macrofossil concentrations and the appearance of Picea stomata, suggesting the 331 local establishment and rise to dominance of Picea. Zone 4 (8300 - 6700 cal yr BP) illustrates 332 the dominance of Picea when Corvlus was still abundant (Fig. 5), and when biomass burning 333 was at its highest (Fig. 3). Fagus pollen percentages increase towards the end of Zone 4 (~7000 334 cal yr BP) suggesting the local establishment of beech. The boundary between Zones 4 and 5 (c. 335 6700 cal yr BP) marks the transition of *Fagus* becoming a secondary component of the canopy 336 cover (comprising ~>20% of the canopy). Towards the end of Zone 5, Abies pollen percentages 337 338 increase, yet Abies macrofossil concentrations do not appear until Zone 6. The earliest findings of human pollen indicator species occur in Zone 5. Around 2500 cal yr BP (middle of Zone 6; 339 5100 - 1000 cal yr BP), human pollen indicator species increase briefly, then decrease, and then 340 dramatically increase again starting ~1000 cal yr BP (onset of Zone 7). The latter half of Zone 6, 341 as well as Zone 7 are characterized by the decline in Fagus and Abies pollen percentages, and the 342 increase in herb pollen percentages and herb macrofossil concentrations (i.e. landscape 343 openness). 344

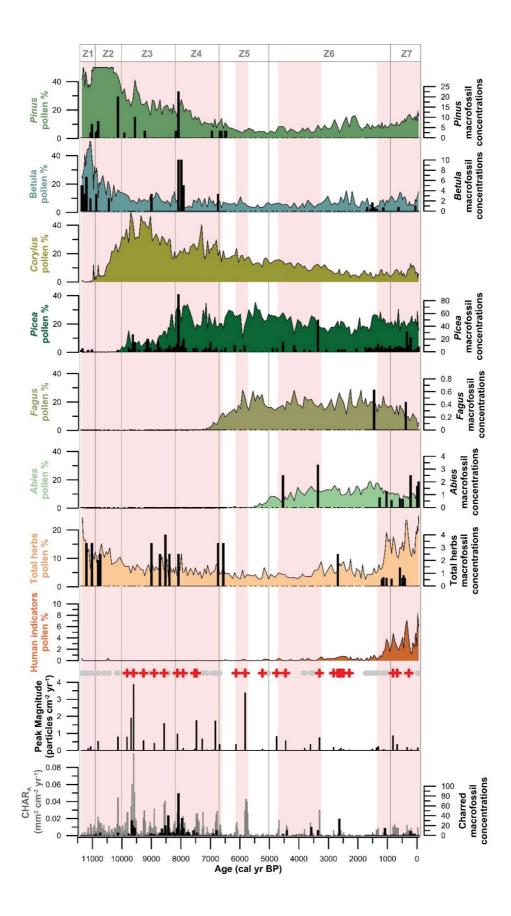


Fig. 5. Reconstructed vegetation history of the dominant forest canopy taxa at Prášilské jezero 346 using pollen percentages (filled coloured lines), and macrofossil data (black bars). Vegetation 347 data are compared to significant fire episodes (red crosses), non-significant fire episodes (grey 348 dots), peak magnitude (black vertical bars), $CHAR_{A}$ (grey vertical bars), and the concentration of 349 charred macrofossil remains (black vertical bars). All y-axes were clipped at 50%. Pink vertical 350 bands highlight periods of higher CHAR_A values as detected by change point analysis (see Fig. 351 4). Grey lines are associated with the statistically significant pollen zones detected by broken 352 stick analysis (labelled Z1 - Z7). 353

354

355 4.3 Regression analysis

Response curves show that Betula, Corylus and Pinus have a statistically significant 356 positive relationship (e.g. at the 95% confidence interval) with increased biomass burning (i.e. 357 CHAR_A), whereas *Fagus* has a statistically significant negative relationship (Fig. 6a; Table 1). 358 While not statistically significant, Corvlys illustrates a positive relationship with increasing fire 359 severities, while Betula, Fagus, and Pinus all have a negative relationship (Fig. 6b). Picea has a 360 slightly negative relationship with increased biomass burning, and a slight positive relationship 361 with increasing fire severities (Fig 6b), but these trends are not statistically significant. While 362 Abies shows a relatively positive relationship to both increased biomass burning and fire 363 severities, these relationship are too weak to make inferences about the species relationship with 364 365 fire in this study (Fig. 6a).

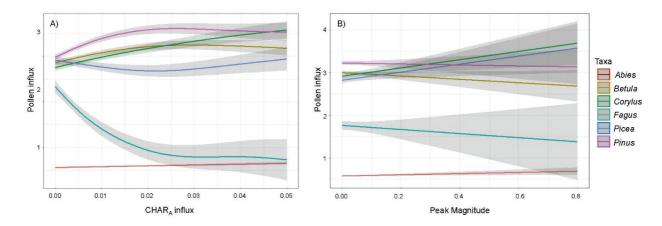




Fig. 6. Taxa response curves illustrating the relationship between pollen accumulation rates of
the six dominant forest canopy species and increases in biomass burning (i.e. CHAR_A)(A), and
fire severity (i.e. peak magnitudes) (B). A) Response curves illustrate three different responses to
changing fire regimes at Prášilské jezero, which correspond to fire resistance (*Betula, Corylus,*and *Pinus*), avoidance (*Picea*), and sensitive/intolerance (*Fagus*). B) Only Corylus and Picea
illustrate a positive relationship with increasing fire severity.

Species	CHARA	CHARA	CHARA	Peak Magnitude	Peak Magnitude	Peak Magnitude
names	r2 adj.	p-value	df	r2 adj.	p-value	df
Abies	0.03	0.009	2	0.0155	0.348	4.675
Betula	0.056	0.009	3.575	-0.003	0.623	2
Corylus	0.77	< 0.001	2.742	0.0354	0.116	5.372
Fagus	0.162	< 0.001	4.387	-0.002	0.508	2
Picea	0.008	0.419	3.342	0.003	0.191	2
Pinus	0.132	< 0.001	4.38	-0.005	0.867	2

375

376

Table 1. Correlation between the dominant forest canopy taxa and macroscopic charcoal area

378 (CHAR_A) and peak magnitudes at Prášilské jezero, as determined by a Generalized Additive

379 Model.

381 *4.4 Reconstructed climate*

The MCM model provided monthly means of temperature and evaporation in 100-year 382 intervals (Fig. 7C, D, G). Specifically, we selected averages of monthly means for winter (DJF) 383 and summer (JJA) temperature, and summer potential evaporation (AE/PE) in order to compare 384 with regional climate data. Two main climatic phases are present in the MCM model after the 385 386 postglacial warming from 11,500 to ~9500 cal yr BP. The first phase between 9500 and ~5500 387 cal yr BP was characterized by relatively low winter temperatures, higher-than-present summer temperatures, and higher-than-present potential evaporation during the summer (i.e. warmer and 388 389 drier-than-present summer conditions). The second phase between ~5500 cal yr BP and present was characterized by gradually increasing winter temperatures, decreasing summer temperatures, 390 and decreasing potential evaporation during the summer (i.e. gradually cooler and wetter-than-391 392 previous summer conditions). Overall, the MCM outputs reflect the long-term millennial-scale trends in winter and summer temperatures derived from regional proxy records (Fig. 7E, F). 393

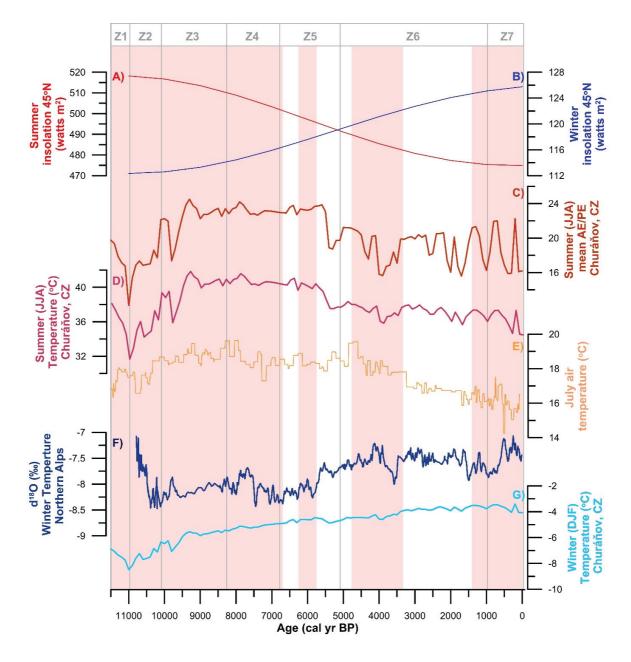




Fig. 7. Reconstructed climate from central Europe. A) summer and B) winter insolation curves for 45°N (Berger and Loutre, 1991); C) reconstructed summer AE/PE based on the MCM model, (this study); D) reconstructed summer temperature based on the MCM model (this study); E) reconstructed July temperature based on a stacked chironomid record from multiple sites across central Europe (Heiri et al., 2015); F) reconstructed winter temperature based on δ^{18} O isotopes from Spannagel Cave, Austria (Fohlmeister et al., 2013); G) reconstructed winter temperature

based on the MCM model (this study). Pink vertical bands highlight periods of higher $CHAR_A$ values as detected by change point analysis (see Fig. 4). Grey vertical lines are associated with the statistically significant pollen zones detected by broken stick analysis (labelled Z1 - Z7).

405

406 **5. Discussion**

407 5.1. Using charcoal area to infer the local fire history

Reconstructed CHAR_C and CHAR_A from Prášilské jezero illustrate similar long-term
patterns of higher biomass burning in the early-to mid-Holocene, and lower biomass burning
after 6500 cal yr BP (Fig. 3). The similarity supports previous studies reporting a strong
correlation between macroscopic charcoal count and area data (Finsinger et al. 2014; Tinner and
Hu, 2003).

413 Unlike the similarities in CHAR_C and CHAR_A, there appears to be differences in the 414 reconstructed fire episodes and fire frequency using both macroscopic charcoal counts versus area. These differences could be associated with lab treatment and/or different user-defined 415 416 parameters within the software used (e.g. CharAnalysis and ARCO). For example, low count sums in proxy data have been shown to reduce strongly the accuracy of palaeoecological 417 reconstructions (Finsinger and Tinner, 2005; Heiri and Lotter, 2001; Maher, 1972; Maher et al., 418 2012). Charcoal counts were consistently low at Prášilské jezero and did not meet the preferred 419 rule of thumb that non-peak samples have >10 charcoal pieces and peak samples have at least 20 420 charcoal particles (Higuera et al., 2010). This likely made the identification of statistically 421 significant peaks difficult. Patterns of fire frequencies have been shown to vary little based on 422 charcoal counts and area data both without peak-screening tests (Ali et al., 2009), and with peak-423 screening tests (Finsinger et al., 2014). By contrast, here we demonstrate that patterns of fire 424

frequencies and detected peak episodes differ substantially between charcoal counts and area 425 data. We suggest that low charcoal counts could have contributed to the different reconstructed 426 fire frequencies and detected fire episodes. Despite these limitations, here we infer relationships 427 between vegetation-dynamics and fire-frequency changes based on charcoal area rather than 428 charcoal counts. While it might be difficult to determine the spatial scales of fire frequency and 429 fire return interval (FRI) with CHAR records comprising particles >150 µm as in our study 430 431 (Adolf et al., 2017), support for this comes from the area-based screening-peak test (Finsinger et al., 2014), which should reduce the influence of small charcoal particles derived from regional 432 background of CHAR (Tinner et al., 1998; Adolf et al., 2017). 433

434

435 5.2 Drivers of fire regimes in central European montane spruce-beech forests

The history of fire in Europe is a complex product of top-down (i.e. climate) and bottom-436 437 up (i.e. vegetation dynamics and human activities) drivers (Pyne, 2000). The Prášilské jezero fire history reflects how these drivers facilitated in changing fire regimes over time. In the early 438 Holocene, broad-scale climatic forces such as the high contrast between colder-than-present 439 winters and warmer-than-present summers (Per in oiu et al., 2017), and high summer insolation 440 induced warmer- and drier-than-present conditions (Fig. 7; Davis et al., 2003, Heiri et al., 2003, 441 Litt et al., 2009), resulted in fuel type more conducive for high and regionally synchronous 442 biomass burning. Fuel composition at Prášilské jezero was dominated by Pinus and Corylus in 443 addition to continuous fire-promoting fuels in the form of understory herbs in the early Holocene 444 (Fig. 5). While pollen and macrofossil analysis were unable to conclude whether P. mugo or P. 445 sylvestris dominated in the early Holocene, both P. mugo and P. sylvestris are favored by 446 frequent, low-intensity surface fires (Zackrisson, 1977; Delcourt and Delcourt, 1987; Engelmark 447

et al. 1994; Adámek et al., 2015). Thus either species would have benefited from the frequent 448 fire activity documented in the early Holocene. Corylus avellana is also known to colonize early 449 and spread quickly after fires (Delarze et al., 1992). However, because Corylus maxima also 450 occurred during previous Interglacials when conditions were drier-than-present (Wright, 1977), 451 the high abundance of Corylus in the early Holocene further supports that conditions were drier-452 than-present. We thus interpret causality between relatively high fire frequency, high Corvlus 453 abundance, and drier-than-present conditions at Prášilské jezero in the early Holocene, 454 supporting earlier formulated hypotheses (Huntley, 1993; Finsinger et al., 2006). High fire 455 activity and increased abundances of Corylus and Pinus have also been observed throughout 456 457 central Europe during this time (Feurdean et al., 2013; 2017; Finsinger et al 2006; Tinner et al., 1999). 458

Picea abies established and expanded during the early Holocene when regional biomass 459 460 burning and local fire severity were the highest of the entire record. Regionally, Picea abies persisted throughout the Holocene in the Carpathians, enduring a low-to-moderate fire regime 461 and a variable FRI of 200 - 300 years (Feurdean et al., 2017), and 1000 - 4000 years (Finsinger 462 et al. 2016), which agrees with the estimated fire reoccurrence period in central European 463 mountain spruce forests (Tinner et al., 1999; Beer and Tinner, 2008). Previous paleoecological 464 studies documenting the expansion of *Picea abies* during periods of increasing fire activity 465 (Brown and Giesecke, 2014; Carcaillet et al., 2007) suggest that the combined effect of increased 466 fuel loads and periodic summer drought resulted in dry surface layers suitable for combustion 467 468 (Brown and Gisecke, 2014). Thus, the drier-than-present climatic conditions could have supported the high biomass burning when *Picea abies* dominated in the early Holocene. Our 469 results support the findings of Feurdean et al. (2017) and Finsinger et al. (2016) in that Picea was 470

471 able to expand and persist in the early Holocene because climate conditions were dry enough

472 (high summer AE/PE ration; Fig. 7C) to sustain high regional biomass burning with a relatively

473 high fire frequency and moderate-scale fire severity.

High biomass burning may have also been a result of Upper Paleolithic and Mesolithic 474 hunter and gatherers and their land-use activities, whom occupied the Šumava Mountains 475 between 13,950 - 7500 cal yr BP (Čuláková et.al., 2012b; Vencl, 2006; Fröhlich, 2009; Šida et 476 477 al., 2011; Eigner et al., 2017). Mesolithic finds have been connected with the seasonal exploitation of food resources, such as fishing and hunting, and the late summer source of berries 478 e.g. Vaccinium and Oxycoccus (Oliver, 2007), which mature later at higher elevations >500 m 479 480 a.s.l. Additionally, they would have exploited the high abundances of Corylus nuts (Divišová and Šída, 2015), which was one of the dominant canopy species found regionally in the early 481 Holocene (Svobodová et al., 1996; 2000; 2002). While estimating the extent and magnitude of 482 483 fires caused by hunters and gatherers is difficult, Kaplan et al. (2016) suggest that huntergatherers had mastered fire as a tool for landscape management, and for improving hunting and 484 foraging opportunities during the Last Glacial Maximum (LGM). However, increased burn area 485 during the LGM generally resulted in large reductions in forest cover (Kaplan et al., 2016). 486 However, in the early Holocene, there was no significant reduction in forest cover, nor any 487 significant increase in herbaceous pollen (i.e. landscape openness) (Carter et al., 2018), or 488 traditional anthropogenic pollen indicators at Prášilské jezero (Fig. 5). Additionally, Corylus 489 maxima also occurred during previous Interglacials (Wright, 1977) when human activities were 490 unlikely to have been a factor (Finsinger et al., 2006). Thus, despite the archeological evidence 491 suggesting humans occupied the region during the early Holocene, we conclude that because the 492 trend in biomass burning was similar to other records across Europe (Feurdean et al., 2012; 493

Finsinger et al., 2006; Olsson et al., 2010; Vanniére et al., 2016), as well as with global biomass 494 burning syntheses (Marlon et al. 2013; Power et al. 2008), climate and type of fuel were the 495 primary drivers of biomass burning at the regional-to-subcontinental-scale, but acknowledge that 496 local-scale human activities could have influenced the local fire regime (see Valese et al., 2014). 497 During the mid-Holocene, broad-scale changes in climate resulted in major shifts in 498 vegetation composition, and subsequently a decline in global biomass burning (Marlon et al., 499 500 2013; Power et al., 2008). As summer insolation decreased, winter insolation increased resulting in the long-term trend of increasing winter temperature (Fig. 7F, G). This led to the decline in the 501 strength of the westerlies inducing wetter and milder-than-previous winter conditions across 502 503 Europe (Benito et al., 2015). Pollen-based climate reconstructions highlight winter temperature as the most important driver of mid-to late-Holocene warming in Europe (Mauri et al., 2015). 504 505 Because Fagus sylvatica is sensitive to cold winter temperatures and spring frost (Cheddadi et 506 al., 2017), it is likely that the spread of *Fagus* across Europe during the mid-Holocene, while not spatially synchronous, may have been limited by colder-than-present winter temperatures (Fig. 507 7F, G). Feurdean et al. (2017) attributed the expansion of Fagus to either climate or a 508 combination of climate, fire, and human disturbances. Yet, Giesecke et al. (2007; 2017) suggest 509 that no single variable, such as climate, disturbances, or intrinsic biological factors can explain 510 the changes in Fagus distribution and abundance. Regardless of the causes leading to the 511 expansion of Fagus on regional to subcontinental-scales, the reconstructed CHAR_C and CHAR_A 512 corroborate the notion that once beech established as one of the main canopy species, regional 513 514 biomass burning declined illustrating bottom-up controls on biomass burning (Fig. 5). Because regional biomass burning decreased with the expansion of beech forests, it can 515 be assumed that the local fire frequency would also decrease, yet the local fire frequency 516

remained relatively similar to that seen during the early Holocene (Fig. 3). Submontane beech 517 forests in central Europe are considered to have a low frequency fire regime with few fires 518 occurring under extreme climatic conditions (Xanthopolous et al., 2012). For example, beech 519 forests in the Southern Alps experienced numerous, large fires under hot and dry weather during 520 the extremely dry summer of 2003 (Ascoli et al., 2013). Thus, the relatively stable local fire 521 frequency may be explained by complex interactions between climate and local human activities. 522 523 Chironomid- and pollen-based temperature reconstructions from Europe illustrate that summer temperatures reached a maximum between ~6500 cal yr BP (Heiri et al., 2003) and 6000 cal yr 524 BP (Davis et al., 2003), which would have led to an increase in fire potential as a result of drier 525 526 fuel loads (Daniau et al., 2012). Coincidentally, between 6500 and 6000 cal yr BP, two local fire events occurred simultaneous with a brief increase in regional biomass burning (Fig. 3). We 527 therefore suggest that the increase in biomass burning and two local fire events between 6500 528 529 and 6000 cal vr BP may be explained by fire conducive climatic conditions, despite the change in more mesic fuel type during the mid-Holocene. 530

However, climate alone cannot explain the relatively stable local fire frequency, as the 531 continuous presence of human pollen indicators beginning ~6500 cal yr BP could also suggest 532 Neolithic human-induced influences on the fire regime in the region (Fig. 5). Despite the fact 533 that there is no direct evidence of human activities ca. 35 - 40 km from Prášilské jezero ~6500 534 535 cal yr BP (Dreslerová, 2016; Sommer, 2006), the timing of human indicators from Prášilské jezero agrees with other records from the region suggesting Neolithic presence (Svobodová et 536 al., 2001; Svobodová 2002; 2004). Moreover, the appearance of hill-forts and hill-top settlements 537 in the region, as well as archaeological evidence from two sites ~5 km from Prášilské jezero 538 suggests the local settlement and occupation of humans during the Bronze and Iron Ages ~3000 539

and at ~2200 cal yr BP (Čuláková et al. 2012a; unpublished data; Dreslerová, D. unpublished 540 data), which correlates with the increases in human indicator pollen types (Fig. 5). Thus, the 541 increase in local fire frequency and fire occurrence ~2500 cal yr BP can be explained by the 542 presence of local Iron Age activities (Fig. 3). Cooler and wetter-than-previous summer 543 conditions likely inhibited regional fire occurrence (Fig. 7C, D, E), which is why this time period 544 was not identified as a statistically significant zone according to change-point analysis (Fig.4), 545 546 and why fires were of low severity as suggested by peak magnitudes (Fig. 3). However, fire 547 frequency was sufficiently high to trigger landscape openness and alter the forest canopy composition with a slight decrease in spruce and brief increases in early-successional species 548 549 (i.e. Pinus and Betula) around 2500 cal yr BP (Fig. 5). As suggested by Kaplan et al. (2016), the 550 reductions in forest canopy in combination with increases in fire frequency ~ 2500 cal yr BP further support human presence. Human activities over the last 500 years have significantly 551 552 altered the local forest composition, as shown by the general decline in *Fagus* and *Abies*, and subsequent increase in landscape openness (Fig. 5). The decline in these two species over the 553 past 500 years is the result of intensive deforestation related to the glass industry and expansion 554 of pasture-land (Beneš, 1996). 555

556

557 5.3 Dominant forest canopy responses to varying fire regimes in central Europe

Fire parameters such as fire frequency, severity, and drivers of biomass burning are not fully understood in central European primary spruce-beech forests. Vegetation composition and their species-level morphological traits significantly influenced the fire regime at Prášilské jezero throughout the Holocene by creating mosaics of different fire regenerative strategies.

562 Specifically, we found three types of fire regenerative strategies; taxa that are classified as either

fire resistant, avoidant, or sensitive/intolerant (Fig. 6). Fire resistant taxa typically have thick 563 bark which protects the cambium and increases the species' chance of survival (Nikolov and 564 Helmisaari, 1992; Richardson and Rundel, 1998). Fires are typically more frequent when fire 565 resistant taxa dominate because of their low fire-induced mortality rates (Wooster and Zhang, 566 2004; Rogers et al., 2015). Not surprising, during the early Holocene when biomass burning was 567 the highest and fire severity was of moderate-scale, fire resistant taxa (Pinus, Betula, and 568 569 Corvlus) dominated the landscape (Fig. 5). Modeled fire resistant taxa response curves clearly 570 demonstrate a positive response (p < 0.01) to increasing biomass burning (Table 1). *Pinus* sylvestris is currently widespread throughout northern and central Europe (Fernandes, 2009), and 571 572 was the dominant tree species in Europe during the early Holocene (Giesecke et al., 2017). We infer the species was likely present at Prášilské jezero in the early Holocene. P. sylvestris 573 responds favorably to fire as it possesses fire resistant morphological traits that enabled it to 574 575 survive the low-to-moderate fire intensities (Zackrisson, 1977) documented in the early Holocene (Fig. 3). Pinus response curves demonstrate a negative relationship with increasing fire 576 severity (Fig. 6), further supporting that this species dominated in the early Holocene because of 577 the moderate-scale fire regime. Betula and Corylus are also considered fire resistant taxa because 578 of their morphological traits which allow the species to quickly colonize post-disturbance soils 579 and resprout vegetatively (Bradshaw et al. 2010; Delarze et al., 1992; Niklasson & Granström 580 2000; Feurdean et al., 2017). Betula is able to outcompete other species on freshly exposed 581 mineral soil (Clark et al., 1989), and *Corvlus* is considered a fire-enhanced shrub (Tinner et al., 582 2000). Interestingly, while not significant the Corylus response curve suggest a positive 583 relationship with increasing fire severity (Fig. 6). Together, the fire resistant morphological traits 584

described above support the recruitment and dominance of *Pinus* (likely *P. sylvestris*), *Betula*,
and *Corylus* during the early Holocene.

Fire avoidant taxa typically lack fire-adapted traits such as thick bark, and are usually 587 found in mesic environments where fires are infrequent (Rogers et al., 2015). Picea abies is 588 considered a fire avoider because it lacks morphological traits that allow it to survive or 589 recolonize guickly after a fire (Feurdean et al., 2017; Zackrisson, 1977; Pennanen, 2002). 590 591 Specifically, *Picea abies* has thin bark and shallow roots making it susceptible to both drought and fire (Zackrisson, 1977). However, its low hanging branches create ladder fuels conducive for 592 crown fires during extreme climatic events (Grooth et al., 2013; Rogers et al., 2015; Feurdean et 593 594 al., 2017). Because of these morphological traits, we would expect a drastic change in biomass burning with the arrival and expansion of Picea. Yet, the establishment and expansion of Picea 595 occurred when fire resistant taxa were still abundant (Fig. 5), and when biomass burning was at 596 597 its highest and most severe of the entire record (Fig. 3). Our results agree with other paleoecological records that also document an increase in Picea during a period of high fire 598 activity (Carcaillet et al., 2007; Brown and Gisecke, 2014; Clear et al., 2015). However, there 599 appears to be some discrepancy regarding spruces' relationship with fire. For example, both 600 Clear et al. (2015) and Finsinger et al. (2016) documented the subsequent decline in fire activity 601 once *Picea* established as the dominant canopy, which differs from our findings. Feurdean et al. 602 (2017) also documented the decline in Picea abies abundance during times of increased fire 603 severity/area burned in the Carpathians Mountains. Lastly, Ohlson et al. (2011) synthesized 75 604 macroscopic charcoal records throughout Scandinavia and found that the expansion of Picea in 605 the late Holocene caused the decline in fire activity across the region by altering microclimate 606 conditions. While not statistically significant, the modeled response curve for Picea abies does 607

not show a dramatic decrease to increasing biomass burning (Fig. 6; Table 1). Rather, response 608 curves illustrate a positive relationship between *Picea* and increasing fire severity (Fig. 6). 609 Rogers et al. (2015) found that fire avoidant forests in Eurasian boreal forests exhibit 610 significantly higher severity metrics than fire resistant forests, highlighting the contradictions in 611 fire-related traits of *Picea abies*. The modeled response of *Picea* may suggest that central 612 European temperate spruce forests may not be as severely impacted by high levels of biomass 613 burning, and may benefit from infrequent high-severity fires. However, additional research is 614 needed to validate this relationship. 615

Lastly, similar to fire avoidant taxa, fire sensitive/intolerant taxa do not have fire-adaptive 616 617 traits. Fagus sylvatica is considered to be fire sensitive because of its morphological traits such as relatively thin bark and shallow root systems, and the lack of persistent resprouting 618 capabilities (Peters, 1997; Packham et al., 2012). Not surprising, the greatest change in regional 619 620 biomass burning occurred when Fagus expanded ~6500 cal yr BP. The modeled Fagus response clearly illustrates this statistically significant negative relationship with increases in biomass 621 burning, as well as with increasing fire severity (Table 1). These modeled results are similar to 622 those made by Tinner et al. (2000) who demonstrated a negative relationship with Fagus pollen 623 and increasing charcoal influxes. The authors classified Fagus as fire sensitive because fires 624 typically result in considerable decreases in the species, but surprisingly does not result in local 625 extinction (Tinner et al., 2000). Recent field observations demonstrate the potential of beech in 626 taking advantage of newly exposed soils after a single, mixed severity fire event (van Gils et al. 627 2010; Maringer et al., 2012; Ascoli et al., 2013), by favoring seed germination and seedling 628 emergence, and promoting diffuse light conditions via canopy openings (Ascoli et al., 2015). 629 Several paleoecological records from central Europe also demonstrate the benefit of mixed 630

severity fire regimes in beech forests (Tinner et al., 1999; Tinner and Lotter, 2006; Giesecke et 631 al., 2007). Beech can persist in a mixed severity fire regime as long as the fire return interval are 632 >50 years, which allows for trees to reach reproductive maturity (Ascoli et al., 2015). High 633 severity fires result in low seed production (Ascoli et al., 2015), which is supported by the 634 modeled response curve (Fig. 6b), and support existing literature that suggest that high-severity 635 fires are detrimental to the species. However, the modeled response curve does not support the 636 637 notion that mixed severity fires are beneficial for beech propagation. This could be explained by 638 the fact that our results are from a relatively high-elevation lake where spruce has been the dominant forest canopy taxa for the past ~9000 years (Carter et al., 2018). Thus, these results 639 640 may not be representative of true beech-fire dynamics. Additional long-term research is needed from pure beech and/or beech dominated forests to determine whether infrequent mixed severity 641 642 fires are beneficial in these forested systems.

643 Pollen and charcoal-based taxa response curves offer a deeper insight into the full suite of ecological responses that may occur under future climate change. For instance, climate models 644 project a 3°C increase in temperatures in central Europe (Christensen et al., 2007), which may 645 increase the likelihood of more frequent and intense summer droughts across central and 646 southern Europe (Gao and Giorgi, 2008; Feyen and Dankers, 2009). As a result, the risk of fire 647 across central Europe is predicted to increase (Lung et al., 2013). Together, increased summer 648 droughts and fire risk may be detrimental for primary spruce and beech forests. Spruce is likely 649 to be the species most impacted by climate change (Bolte et al., 2009), with projections 650 predicting the loss of available habitat for spruce (Hanewinkel et al., 2012). Since 1920, reduced 651 rates of disturbance have contributed to the increase in disturbance susceptibility among primary 652 spruce forests across central and eastern Europe (Schurman et al., 2018) highlighting the species' 653

vulnerability to increasing exposure to extreme climatic events. Where beech naturally
predominates will also likely be threatened with increasing temperatures (Cheddadi et al., 2016).
Response curves demonstrate the fragility of primary beech forests to increased biomass burning,
while spruce forests may benefit from increased biomass burning. However, additional long-term
fire history research is strongly encouraged from central European primary spruce-beech forests
to determine how sensitive these forests may be as a result of changing fire regimes.

660

661 6. Conclusions

Currently, fire is considered a negligible disturbance agent in central European temperate 662 663 forests. Yet, the results of this study support emerging literature demonstrating that fires have been an important disturbance agent throughout the Holocene in temperate forests (e.g. Clark et 664 al., 1989; Bobek et al. 2017; Niklasson et al., 2010; Novák et al. 2012). The results of this study 665 666 also illustrate the complex relationship between the primary drivers of fire (i.e. climate, vegetation type, and human activities) in influencing the long-term fire regime. Climate and 667 vegetation type were likely the dominant drivers responsible for synchronizing regional biomass 668 burning in central Europe in the early Holocene. However, we acknowledge that human 669 occupation beginning as early as the Upper Palaeolithic/Mesolithic period may have contributed 670 to the local fire regime, but likely did not override climate as the dominant driver in the early 671 Holocene. When climatic conditions became more favorable for the more fire sensitive species 672 Fagus beginning ~ 6500 cal yr BP, regional biomass burning decreased. However, local fire 673 frequency only slightly decreased to an average of 2 fires/1000 years suggesting the relative 674 importance of either humans and/or rare fire-promoting climatic events post 6500 cal yr BP. 675 Human activities had a clear impact on the local fire regime ~2500 cal yr BP when the local fire 676

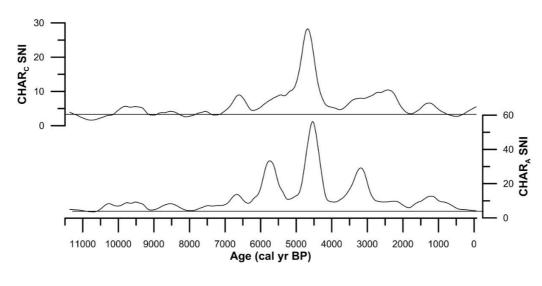
677 frequency increased to 6 fires/1000 years simultaneous to small increases in human pollen
678 indicators and small-scale changes in the forest canopy. Drastic changes in forest canopy
679 occurred over the past 1000 years as a result of human land-use activities, resulting in increases
680 in regional biomass burning and landscape openness.

Vegetation composition significantly influenced the local fire regime at Prášilské jezero, 681 creating mosaics of different fire regenerative strategies; taxa that are classified as either fire 682 683 resistant, avoidant, or sensitive/intolerant. Response curves demonstrate that fire resistant taxa 684 Pinus, Betula, and Corvlus thrived under high biomass burning, and a relatively frequent fire regime comprised of moderate-scale fire severities during the early Holocene. *Picea*, established 685 686 ~10,000 cal yr BP and became the dominant canopy species by ~9000 cal yr BP. The rise of Picea occurred when biomass burning and fire severities were the highest of the entire record. 687 While not statistically significant, response curves for this fire avoidant taxa suggest that Picea 688 689 may be less impacted by fire than conventionally thought. Finally, response curves for the fire sensitive taxon, Fagus demonstrate the species intolerance to increased biomass burning and fire 690 severities. These modeled response curves disagree with emerging literature suggesting beech 691 forests may benefit from an infrequent (>50 years/fire) and mixed severity fire regime (Ascoli et 692 al., 2015). Rather, response curves demonstrate the fragility of primary beech forests to increased 693 biomass burning, while response curves suggest that primary spruce forests may benefit from 694 increased biomass burning. However, additional research is necessary from central European 695 spruce-beech forests to determine whether these modeled response curves are valid. 696 As climate projections forecast a 3°C increase in temperatures in central Europe 697 (Christensen et al., 2007), as well as the increased likelihood in extreme climate events such as 698

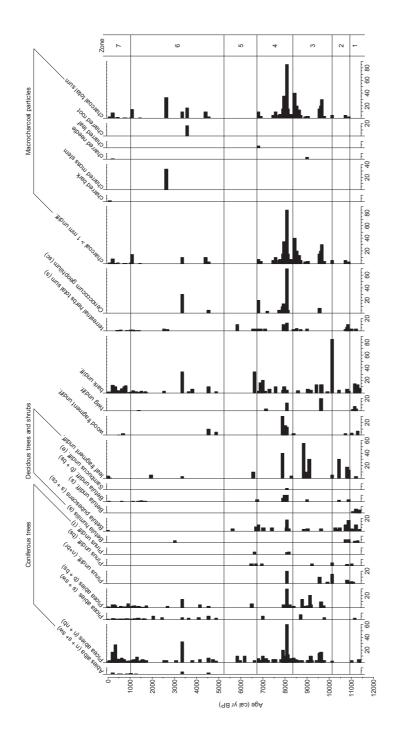
more frequent and intense heat-waves and drought (Gao and Giorgi, 2008; Feyen and Dankers,

2009; Rajczak et al., 2013; Seneviratne et al. 2012), these variables will likely lead to the
increased risk of wildfire in central Europe. With an increase in temperatures, heat stress, and
increased risk of wildfires (Lung et al., 2013), primary spruce and beech forests may be the one
of the most vulnerable forested ecosystems to climate change. Additional long-term fire histories
from central European temperate forests are crucial to determine how vulnerable spruce-beech
forests are to anthropogenically-induced climate change and increasing fire risk.

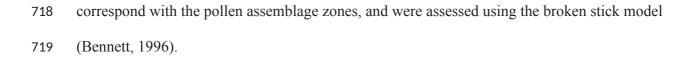
707 Supplementary Information

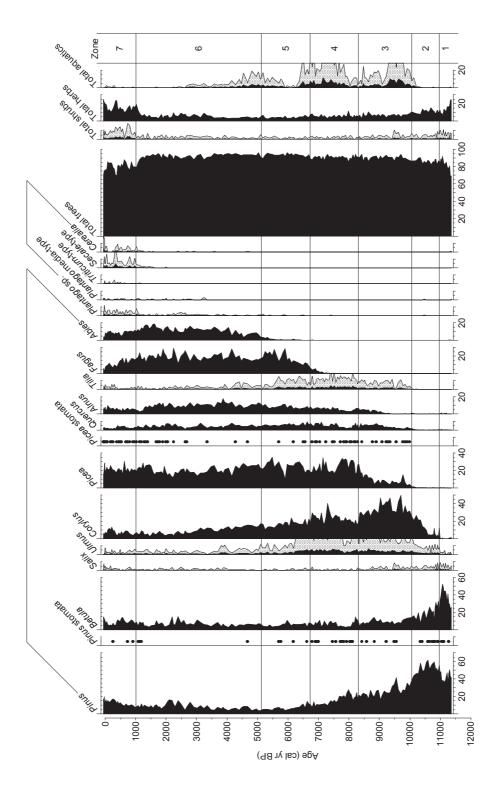


Appendix Fig. 1. Signal-to-noise (SNI) information for both CHAR_c and CHAR_A for Prášilské
jezero. Horizontal black line indicates robust signal-to-noise index threshold level of 3.0 (Kelly
et al., 2011).



Appendix Fig. 2. Full macrofossil concentration diagram for Prášilské jezero. Abbreviations: b =
bud, br = brachyblast, bs = bud scale, cs = catkin scale, e = endocarp, n = needle, nb = needle
base, s = seed, sc = sclerotium, sw = seed wing, t = twig. Vegetation assemblage zones





Appendix Fig. 3. Condensed pollen percentage diagram for Prášilské jezero. Pollen vegetation
assemblage zones were assessed using the broken stick model (Bennett, 1996).

Depth below	Core	¹⁴ C Age ±	²¹⁰ Pb age	Age (cal yr	Material	Lab ID
water level	ID	2σb	(Year AD)	BP)	Dated	number
(cm)						
1480	PRA 15-		2015 ± 1	-65		Surface
	2GC					
1480.5	PRA 15-		1995 ± 2	-55		Pb210-1
	2GC					
1481.5	PRA 15-		1986 ± 3	-36		Pb210-2
	2GC					
1482.5	PRA 15-		1976 ± 4	-26		Pb210-3
	2GC					
1483.5	PRA 15-		1963 ± 4	-13		Pb210-4
	2GC					
1484.5	PRA 15-		1943 ± 5	7		Pb210-5
	2GC					
1485.5	PRA 15-		1918 ± 7	32		Pb210-6
	2GC					
1486.6	PRA 15-		1889 ± 9	61		Pb210-7
	2GC					

1487.5	PRA 15-		1861 ± 12	89		Pb210-8
	2GC					
1500.5	PRA 15-	590 ± 30			Bulk	Poz-84783
	2-1				sediment	
1539.2	PRA 15-	2545 ± 30			Picea abies	Poz-81580
	2-1				needle	
1571.75	PRA 15-	4040 ± 35			Picea abies	Poz-81582
	2-2				needles	
1599.75	PRA 15-	5700 ± 40			Picea abies	Poz-81583
	2-2				needle	
1628.5	PRA 15-	7055 ± 40			Picea abies	Poz-87722
	2-1				needle, and	
					wood	
					fragment	
1628.5	PRA 15-	7550 ± 40			Picea abies	Poz-80182
	2-2				needles	
1637	PRA 15-	7460 ± 40			Picea abies	Poz-87724
	2-2				needles	
1651	PRA 15-	8210 ± 50			Picea abies	Poz-84781
	2-2				needle and	
					Picea abies	
					bud scale	

1669.5	PRA 15-	9330 ± 60		Picea abies	Poz-81780
	2-2			needles,	
				<i>Betula</i> bud	
				scales, and	
				leaf	
				fragments	
1690.25	PRA 15-	9620 ± 50		Picea abies	Poz-80183
	2-2			seed	

Supplementary Table 1. Summary of geochronological data (¹⁴C and ²¹⁰Pb measurements) for
Prášilské jezero.

726

727 Acknowledgements

We would like to thank Oliver Heiri for graciously allowing us to use his stacked record of July 728 air temperature, and acknowledge Simon Brewer for his assistance with R code used to generate 729 the Generalized Additive Model. We want to thank John Boyle, Daniel Schillereff, Fiona 730 Russell, Daniel Vondrák, Tereza Opravilová, and Jolana Tátosová who all helped during coring 731 and material processing. We would also like to thank the Šumava National Forest authorities for 732 allowing us to core Prášilské jezero. Thanks to Michal Jeníček who kindly provided the 733 hydrometeorological data from Churáňov, purchased by Charles University. Lastly, we would 734 like to thank the two anonymous reviewers for their comments and suggestions which greatly 735 736 improved the manuscript. Datasets used in this study were obtained from the World Data Center

737	for	Paleoclimatology, Boulder and NOAA Paleoclimatology Program (available online at
738	<u>htt</u>	ps://www.ncdc.noaa.gov/data-access/paleoclimatology-data/datasets).
739		
740	Fu	nding: This work was supported by the Czech Science Foundation [EUROPIA project no.
741	16	-06915S].
742		
743	Re	ferences
744	1.	Adolf, C., Wunderle, S., Colombaroli, D., Weber, H., Gobet, E., Heiri, O., van Leeuwen,
745		J.F.N., Bigler, C., Connor, S.E., Gałka, M., La Mantia, T., Makhortykh, S., Svitavská-
746		Svobodová, H., Vannière, B., Tinner, W., 2017. The sedimentary and remote-sensing
747		reflection of biomass burning in Europe. Global Ecology and Biogeography 27, 199-212.
748		doi: 10.1111/geb.12682.
749	2.	Allen, C.D., Macalady, A.K., Chenchouni H., Bachelet, D., McDowell, N., Vennetier, M.,
750		Kitzberger, T., Rigling, A., Breshears, D. D., Hogg, E.H., Gonzalez, P., 2010. A global
751		overview of drought and heat-inducted tree mortality reveals emerging climate change risks
752		for forests. Forest Ecology and Management 259, 660-684,
753		doi:10.1016/j.foreco.2009.09.001, 2010.
754	3.	Appleby, P.G., 1978. The calculation of lead-210 dates assuming a constant rate of supply of
755		unsupported ²¹⁰ Pb to the sediment. Catena 5, 1–8. doi:10.1016/S0341-8162(78)80002-2.
756	4.	Adámek, M., Bobek, P., Hadincová, V., Wild, J., Kopecký, M., 2015. Forest fires within a
757		temperate landscape: A decadal and millennial perspective from a sandstone region in
758		Central Europe. Forest Ecology and Management 336, 81-90.
759		doi:10.1016/j.foreco.2014.10.014.

760	5. Ali, A.A., Higuera, P.E., Bergeron, Y., Carcaillet, C., 2009. Comparing fire-l	nistory
761	interpretations based on area, number and estimated volume of macroscopic charcoal	in lake
762	sediments. Quaternary Research 72, 462-468. doi:10.1016/j.yqres.2009.07.002.	
763	6. Ascoli, D., Castagneri, D., Valsecchi, C., Conedera, M., Bovio, G., 2013. Post-fire	
764	restoration of beech stands in the Southern Alps by natural regeneration. Ecological	
765	Engineering 54, 210-217. doi:10.1016/j.ecoleng.2013.01.032.	
766	7. Beneš, J., 1996. The synantropic landscape history of the Šumava Mountains (Czech si	de).
767	Silva Gabreta 1, 237-241.	
768	8. Benito, G., Macklin, M.G., Panin, A., Rossato, S., Fontana, A., Jones, A.F., Machado, I	M.J.,
769	Matlakhova, E., Mozzi, P., Zielhofer, C., 2015. Recurring flood distribution patterns re-	lated
770	to short-term Holocene climate variability. Nature Scientific Reports 5, 1-8,	
771	doi:10.1038/srep16398.	
772	9. Bennett, K.D., 1996. Determination of the number of zones in a biostratigraphical sequ	ence.
773	New Phytologist 132(1), 155-170. doi:10.1111/j.1469-8137.1996.tb04521.x.	
774	10. Berger, A., and Loutre, M.F., 1991. Insolation value for the climate of the last 10 millio	on
775	years. Quaternary Science Reviews 10, 297-317. doi: 10.1023/A:1006579708292.	
776	11. Birks, H.H., 2007. Plant macrofossil introduction. In: Elias, S.A. (ed.) Encyclope	dia of
777	Quaternary Science, Volume 3. Elsevier, Amsterdam, 2266-2288.	
778	12. Blaauw, M., and Christen, J.A., 2011. Flexible paleoclimate age-depth models us	ing an
779	autoregressive gamma process. Bayesian Analysis 6, 457-474. doi:10.1214/11-BA618.	
780	13. Bobek, P., Svobodová-Svitavská, H., Werchan, B., Švarcová, M.G., Kuneš, P., 2017. H	uman-
781	induced changes in fire regime and subsequent alteration of the sandstone landsca	ape of
782	Northern Bohemia (Czech Republic). The Holocene, 1-17. doi:10.1177/095968361772	9443.

- 14. Boerner, R.E.J., 1983. Fire and nutrient cycling in Temperate Ecosystems. BioScience 32(3),
 198-192. doi:10.2307/1308941.
- 15. Bojňanský, V., and Fargašová, A., 2007. Atlas of Seeds and Fruits of Central and EastEuropean Flora. The Carpathian Mountains Region. Springer, Dordrecht.
- 16. Bowman, D.M.J., Balch, J.K., Artaxo, P., Bond, W.J., Carlson, J.M., Cochrane, M.A.,
- 788 D'Antonio, C.M., DeFries, R.S., Doyle, J.C., Harrison, S.P., Johnston, F.H., Keeley, J.E.,
- 789 Krawchuk, M.A., Kull, C.A., Marston, J.B., Moritz, M.A., Prentice, I.C., Roos, C. I., Scott,
- A.C., Swetnam, T.W., van der Werf, G.R., Pyne, S.J., 2009. Fire in the Earth System. Science,
- 791 324, 481–484. doi: 10.1126/science.1163886.
- 17. Boyle, J.F., 1995. A simple closure mechanism for a compact, large-diameter, gravity corer.
 Journal of Paleolimnology 13(1), 85–87. doi:10.1007/BF00678113.
- 18. Bradshaw, R. H. W., Lindbladh, M., Hannon, G.E., 2010. The role of fire in southern
 Scandinavian forests during the late Holocene. International Journal of Wildland Fire 19,
 1040–1049. doi: 10.1071/WF09108.
- 19. Brown, K.J., and Giesecke, T., 2014. Holocene fire disturbance in the boreal forest of central
 Sweden. Boreas 43(3), 639-651. doi: 10.1111/bor.12056.
- 799 20. Bryson, R., 2005. Archeoclimatology. Encyclopedia of World Climatology, Springer,
 800 Netherlands, p. 58-63.
- 801 21. Beug, H.-J. 2004. Leitfaden der Pollenbestimmung für Mitte leuropa und angrenzende Gebiete.
 802 Verlag Dr Friedrich Pfeil, Munich.
- 803 22. Camia, A., Liberta, G., San-Miguel-Ayanz, J., 2017. Modeling the impacts of climate change
- on forest fire danger in Europe. EU JRC Technical Report. pp. 1-22. doi:10.2760/768481.

805	23. Cappers, R.T.J., Bekker, R.M., Jans, J.E.A., 2006. Digitale Zadenatlas van Nederland,
806	Groningen Archaeological Studies, vol. 4. Barkhuis Publishing & Groningen University
807	Library, Groningen.
808	24. Carcaillet, C., Almquist, H., Asnong, H., Bradshaw, R.H.W., Carrión, J.S., Gaillard, MJ.,
809	Gajewski, K., Haas, J.N., Haberle, S.G., Hadorn, P., Müller, S.D., Richard, P.J.H., Richoz, I.,
810	Rösch, M., Sánchez Goñi, M.F., von Stendingk, H., Stevenson, A.C., Talon, B., Tardy, C.,
811	Tinner, W., Tryterud, E., Wick, L., Willis, K.J., 2002. Holocene biomass burning and global
812	dynamics of the carbon cycle. Chemosphere 49, 845-863. doi:10.1016/S0045-
813	6535(02)00385-5.
814	25. Carcaillet, C., Bergman, I., Delorme, S., Hornberg, G., Zackrisson, O., 2007. Long-term fire
815	frequency not linked to prehistoric occupation in northern Swedish boreal forest. Ecology 88,
816	465-477. doi:10.1890/0012-9658(2007)88[465:LFFNLT]2.0.CO;2.
817	26. Carter, V.A., Chiverrell, R.C., Clear, J.L., Kuosmanen, N., Moravcová, A., Svoboda, M.,
818	Svobodová-Svitavská, H., van Leeuwen, J.F.N., van der Knaap, W.O., Kuneš, P., 2018.
819	Quantitative palynology informing conservation ecology in the Bohemian/Bavarian Forests
820	of Central Europe. Frontiers in Plant Science 8, 1-14. doi:10.3389/fpls.2017.02268.
821	27. Colombaroli, D., Henne, P.D., Kaltenrieder, P., Gobet, E., Tinner, W., 2010. Species
822	responses to fire, climate and human impact at tree line in the Alps as evidenced by palaeo-
823	environmental records and a dynamic simulation model. Journal of Ecology 98, 1346–1357.
824	doi: 10.1111/j.1365-2745.2010.01723.x.
825	28. Cheddadi, R., Araújo, M.B., Maiorano, L., Edwards, M., Guisan, A., Carré, M., Chevalier,
826	M., Pearman, P.B., 2016. Temperature range shifts for three European tree species over the
827	last 10,000 years. Frontiers in Plant Science 7, 1–13. doi:10.3389/fpls.2016.01581.

828	29. Christensen, J.H., B. Hewitson, A. Busuioc, A. Chen, X. Gao, I. Held, R. Jones, R.K. Kolli,
829	WT. Kwon, R. Laprise, V. Magaña Rueda, L. Mearns, C.G. Menéndez, J. Räisänen, A.
830	Rinke, A. Sarr and P. Whetton, 2007: Regional Climate Projections. In: Climate Change
831	2007: The Physical Science Basis. Contribution of Working Group I to the Fourth
832	Assessment Report of the Intergovernmental Panel on Climate Change [Solomon, S., D. Qin,
833	M. Manning, Z. Chen, M. Marquis, K.B. Averyt, M. Tignor and H.L. Miller (eds.)].
834	Cambridge University Press, Cambridge, United Kingdom and New York, NY, USA.
835	30. Clark, J.S., 1988. Particle motion and the theory of charcoal analysis: source area, transport,
836	deposition, and sampling. Quaternary Research, 30, 67-80. doi: 10.1016/0033-
837	5894(88)90088-9.
838	31. Clark, J.S., Merkt, J., Müller, H., 1989. Post-glacial fire, vegetation, and human history on
839	the Northern Alpine Forelands, southwestern Germany. Journal of Ecology 77, 897–925.
840	DOI: 10.2307/2260813.
841	32. Clear, J.L., Seppä, H., Kuosmanen, N., Bradshaw, R.H.W., 2015. Holocene stand-scale
842	vegetation dynamics and fire history of an old-growth spruce forest in southern Finland.
843	Vegetation History Archaeobotany 24, 731-741. doi:10.1007/s00334-015-0533-z.
844	33. Courtney-Mustaphi, C.J, and Pisaric, M.F.J., 2013. Varying influence of climate and aspect
845	as controls of montane forest fire regimes during the late Holocene, south-eastern British
846	Columbia, Canada. Journal of Biogeography 40, 1983-1996. doi:10.1111/jbi.12143.
847	34. Čuláková, K., Eigner, J., Fröhlich, J., Metlička, M., Řezáč, M., 2012a: Horské laténské
848	sídliště na Šumavě. Prášily – Sklářské údolí, okr. Klatovy [Eine Latènezeitliche Bergsiedlung
849	im Böhmerwald. Prášily – Sklářské údolí, Kr. Klatovy]. Archeologické výzkumy v jižních
850	Čechách 25, 97–115.

851	35. Čuláková, K., Eigner, J., Fröhlich, J., Metlička, M., Řezáč, M., 2012b. Horské laténské
852	sídliště na Šumavě. Prášily – Sklářské údolí, okr. Klatovy. Archeology výzkumy v jižních
853	Čechách 25, 97–117.
854	36. Daniau, A.L., Bartlein, P.J., Harrison, S.P., Prentice, I.C., Brewer, S., Friedlingstein, P.,
855	Harrison-Prentice, T.I., Inoue, J., Marlon, J.R., Mooney, S., Power, M.J., Stevenson, J.,
856	Tinner, W., Andric, M., Atanassova, J., Behling, H., Black, M., Blarquez, O., Brown, K.J.,
857	Carcaillet, C., Colhoun, E.A., Colombaroli, D., Davis, B.A.S., D'Costa, D., Dodson, J.,
858	Dupont, L., Eshetu, A., Gavin, D.G., Genries, A., Gebru, T., Haberle, S., Hallett, D.J., Horn,
859	S., Hope, G., Katamura. F., Kennedy, L., Kershaw, P., Krivonogov, S., Long, C., Magri, D.,
860	Marinova, E., McKenzie, G.M., Moreno, P.I., Moss, P., Neumann, F.H., Norström, E., Paitre,
861	C., Rius, D., Roberts, N., Robinson, G., Sasaki, N., Scott, L., Takahara, H., Terwilliger, V.,
862	Thevenon, F., Turner, R.B., Valsecchi, V.G., Vannière, B., Walsh, M., Williams, N., Zhang,
863	Y., 2012. Predictability of biomass burning in response to climate changes. Global
864	Biogeochemical Cycles 26, GB4007. doi:10.1029/2011GB004249.
865	37. Davis, B.A.S., Brewer, S., Stevenson, A.C., Guiot, J., 2003. The temperature of Europe
866	during the Holocene reconstructed from pollen data. Quaternary Science Reviews 22, 1701-
867	1716. doi:10.1016/S0277-3791(03)00173-2.
868	38. Delarze, R., Calderari, D., Hainard, P., 1992. Effects of fire on forest dynamics in southern
869	Switzerland. Journal of Vegetation Science 3, 55-60. doi:10.2307/3235998.

- 870 39. Delcourt, P.A., and Delcourt, H.R., 1987. Long-term forest dynamics of the temperate zone:
- A case study of late-Quaternary forests in eastern North America. New York: Springer.

- 40. Divišová, M. and Šída, P. 2015. Plant use in the Mesolithic period: archaeobotanical data
- 873 from the Czech Republic in a European context: a review. Interdisciplinaria archaeologica:
- natural sciences in archaeology, 6, 95-106.
- 41. Dreslerová, D., 2012. Human Response to Potential Robust Climate Change around 5500 cal
- BP in the Territory of Bohemia (the Czech Republic). Interdisciplinaria Archaeologica
 Natural Sciences in Archaeology 3, 43-55.
- 42. Dreslerová, D., 2016. 'Salaš': summer farming and transhumance in the Czech
- 879 Republic from a (pre)historic, and environmental perspective. In: Collis, J., Mark
- 880 Pearce, M., Nicolis, F. (eds.): Summer farms. Seasonal exploitation of the uplands
- from prehistory to the present. Sheffield Archaeological Monographs 16 J.R. CollisPublications, Sheffield.
- 43. Eigner, J., Kapustka, K., Parkman, M., Řezáč, M., 2017. Mezolitické osídlení Šumavy
 podledem studia surovin kamenných artefaktů z lokalit Javoží Pila 1 a Nová Pec. Silva
 Gabreta 23, 33–44.
- 44. Ellenberg, H., 1982. Vegetation Mitteleuropas mit den Alpen in ökologischer Sicht. Eugen
 Ulmer GmbH, Stuttgart.
- 45. Engelmark, O., Kullman, L., Bergeron, Y., 1994. Fire and age structure of Scots pine and
 Norway spruce in northern Sweden during the past 700 years. New Phytologist 126, 163–
 168. doi:10.1111/j.1469-8137.1994.tb07542.x.
- 46. Faegri, K., Kaland, P.E., Krzywinski, K., 1989. Textbook of Pollen Analysis. Wiley, New
 York.
- 47. Falk, D.A., Heyerdahl, E.K., Brown, P.M., Farris, C., Fulé, P.Z., McKenzie, D., Swetnam,
- 894 T.W., Taylor, A.H., Van Horne, M.L., 2011. Multi-scale controls of historical forest-fire

- regimes: new insights from fire-scar networks. Frontiers in Ecology and the Environment
 9(8), 446-454. doi:10.1890/100052.
- 48. Fernandes, P.M., 2009. Combining forest structure data and fuel modelling to assess fire
- hazard in Portugal. Annals of Forest Science 66, 415-419. doi:10.1051/forest/2009013.
- 49. Feurdean, A., Spessa, A., Magyari, E.K., Willis, K.J., Veres, D., Hickler, T., 2012. Trends in
- biomass burning in the Carpathian region over the past 15,000 years. Quaternary Science
 Reviews 45, 111-125. doi:10.1016/j.quascirev.2012.04.001.
- 50. Feurdean, A., Liakka, J., Vannière, B., Marinova, E., Hutchinson, S.M., Mosburgger, V.,
- Hickler, T., 2013. 12,000-Years of fire regime drivers in the lowlands of Transylvania
- 904 (Central-Eastern Europe): a data-model approach. Quaternary Science Reviews 81, 48-61.

905 doi:10.1016/j.quascirev.2013.09.014.

- 51. Feurdean, A., Florescu, G., Vannière, B., Tanțău, I., O'Hara, R.B., Pfeiffer, M., Hutchinson,
- 907 S.M., Galka, M., Moskal-del Hoyo, M., Hickler, T., 2017. Fire has been an important driver
- 908 of forest dynamics in the Carpathian Mountains during the Holocene. Forest Ecology
- 909 Management 389, 15-26. doi:10.1016/j.foreco.2016.11.046.
- 910 52. Feurdean, A., and Vannière, B., 2017. Natural and human-driven fire regime and land-cover
- changes in Central and Eastern Europe. Workshop Report, PAGES Magazine 25(2), 115.
- 912 doi:10.22498/pages.25.2.115.
- 53. Feyen, L., and Dankers, R., 2009. Impact of global warming on streamflow drought in
- Europe. Journal of Geophysical Research 114:D17116. doi: 10.1029/2008JD011438.
- 54. Finsinger, W. and Tinner, W., 2005. Minimum count sums for charcoal-concentration
- estimates in pollen slides: Reliability and potential errors. The Holocene 15: 293–297.
- 917 doi:10.1191/0959683605hl808rr.

- 918 55. Finsinger, W, Tinner, W., van der Knaap, W.O., Ammann, B., 2006. The expansion of hazel
- 919 (Corylus avellana L.) in the southern Alps: a key for understanding its early Holocene
- history in Europe? Quaternary Science Reviews 25, 612-631.
- 921 doi:10.1016/j.quascirev.2005.05.006.
- 56. Finsinger, W., Kelly, R., Fevre, J., Magyari, E.K., 2014. A guide to screening charcoal peaks
- in macrocharcoal-area records for fire-episode reconstructions. The Holocene 24(8), 10021008. doi:10.1177/0959683614534737.
- 925 57. Finsinger, W., Fevre, J., Orbán, I., Pál, I., Vincze, I., Hubay, K., Birks, H.H., Braun, M.,
- 726 Tóth, M., Magyari, E.K., 2016. Holocene fire-regime changes near the treeline in the Retezat
- 927 Mts. (Southern Carpathians, Romania). Quaternary International *in press*,
- 928 doi:10.1016/j.quaint.2016.04.029.
- 58. Fohlmeister, J., Vollweiler, N., Spötl, C., Mangini, A., 2013. COMNISPA II: Update of a
- mid-European isotope climate record, 11 ka to present. The Holocene 23(5), 749-754. doi:
- 931 10.1177/0959683612465446.
- 932 59. Fröhlich, J., 2009. Pravěké osídlení v horských a dalších vysokých polohách v jižních
- 933 Čechách. (Prehistoric settlement in the mountainous and higher-altitude locations of southern
- Bohemia). Časopis Společnosti přátel starožitností 117, 150–156.
- 935 60. Gao, X., and Giorgi, F., 2008. Increased aridity in the Mediterranean region under
- greenhouse gas forcing estimated from high resolution simulations with a regional climate
- 937 model. Global Planetary Change 62, 195–209. doi: 10.1016/j.gloplacha.2008.02.002.
- 938 61. Gavin, D.G., Brubaker, L.B., Lertzman, K.P., 2003. Holocene fire history of a coastal
- temperate rain forest based on soil charcoal radiocarbon dates. Ecology 84, 186–201.
- 940 doi:10.1890/0012-9658(2003)084[0186:HFHOAC]2.0.CO;2.

- 941 62. Gavin, D.G., Hu, F.S., Lertzman, K., Corbett, P., 2006. Weak climatic control of standscale
- fire history during the late Holocene. Ecology 87, 1722–1732. doi:10.1890/0012-
- 943 9658(2006)87[1722:WCCOSF]2.0.CO;2.
- 63. Gedalof, Z., 2011. Climate and spatial patterns of wildfire. The landscape ecology of fire (ed.
- by D. McKenzie, C. Miller and D. Falk), Springer, Dordrecht. pp. 89–115.
- 64. Giesecke, T., Hickler, T., Kunkel, T., Sykes, M.T., Bradshaw, R.H.W., 2007. Towards an
- 947 understanding of the Holocene distribution of *Fagus sylvatica* L. Journal of Biogeography
- 948 34, 118-131. doi:10.1111/j.1365-2699.2006.01580.x.
- 949 65. Giesecke, T, Brewer, S., Finsinger, W., Leydet, M., Bradshaw, R.H.W., 2017. Patterns and
- dynamics of European vegetation change over the last 15,000 years. Journal of Biogeography
 44, 1441-1456. doi:10.1111/jbi.12974.
- 952 66. Gottfried, M., Pauli, H., Futschik, A., Akhalkatsi, M., Barančok, P., Benito Alonso, J.L.,
- 953 Coldea, G., Dick, J., Erschbamer, B., Fernández Calzado, M.R., Kazakis, G., Krajči, J.,
- Larsson, P., Mallaun, M., Michelsen, O., Moiseev, D., Moiseev, P., Molau, U., Merzouki, A.,
- 955 Nagy, L., Nakhutsrishvili, G., Pedersen, B., Pelino, G., Puscas, M., Rossi, G., Stanisci, A.,
- 956 Theurillat, J.-P., Tomaselli, M., Villar, L., Vittoz, P., Vogiatzakis, I., Grabherr, G., 2012.
- 957 Continent-wide response of mountain vegetation to climate change. Nature Climate Change 2,
- 958 111-115. doi:10.1038/nclimate1329.
- 67. Grimm, E., 2004 Tilia Software version 2.0.41 (Computer Software). Springfield, Illinois State
 Museum, Research and Collections Center.
- 961 68. Hanewinkel, M., Cullmann, D. A., Schelhaas, M.-J., Nabuurs, G.J., and Zimmermann, K. E.,
- 962 2012. Climate change may cause severe loss in the economic value of European forest land.
- 963 Nature Climate Change 3, 203–207. doi: 10.1038/nclimate1687.

- 69. Hastie, T.J. and Tibshirani, R.J., 1986. Generalized Additive Models. Statistical Science 1(3),
 297-318.
- 966 70. Heiri, O. and Lotter, A.F., 2001. Effect of low count sums on quantitative environmental
- reconstructions: An example using subfossil chironomids. Journal of Paleolimnology 26, 343–
- 968 350. doi:10.1023/A:1017568913302.
- 969 71. Heiri, O., Lotter, A.F., Hausmann, S., Kienast F., 2003. A chironomid-based Holocene
- summer air temperature reconstruction from the Swiss Alps. The Holocene 13, 477-484.
- 971 doi:10.1191/0959683603hl640ft.
- 72. Heiri, O., Ilyashuk, B., Millet, L., Samartin, S., Lotter, A.F., 2015. Stacking of discontinuous
 regional paleoclimate records: Chironomid-based summer temperatures from the Alpine
 region. The Holocene 25(1), 137-149. doi:10.1177/0959683614556382.
- 73. Higgins, P., and MacFadden, B.J., 2009. Seasonal and geographic climate variabilities during
- the Last Glacial Maximum in North America: Applying isotopic analysis and macrophysical
- climate models. Palaeogeography Palaeoclimatology Palaeoecology, 283, 15–27.
- 978 doi:10.1016/j.palaeo.2009.08.015.
- 979 74. Higuera, P.E., Peters, M.E., Brubaker, L.B., Gavin, D.G., 2007. Understanding the origin and
- 980 analysis of sediment–charcoal records with a simulation model. Quaternary Science Reviews

981 26, 1790–1809. doi:10.1016/ J.QUASCIREV.2007.03.010.

- 982 75. Higuera, P.E., Brubaker, L.B., Anderson, P.M., Hu, F.S., Brown, T.A., 2009. Vegetation
- 983 mediated the impacts of postglacial climate change on fire regimes in the south-central
- Brooks Range, Alaska. Ecological Monographs 79, 201–219. doi:10.1890/07-2019.1.

985	76. Higuera, P.E., Gavin, D.G., Bartlein, P.J., Hallet, D.J., 2010. Peak detection in sediment-
986	charcoal records: impacts of alternative data analysis methods on fire-history interpretation.
987	International Journal of Wildland Fire, 19, 996–1014. doi:10.1071/WF09134.
988	77. Huntley, B., 1993. Rapid early-Holocene migration and high abundance of hazel (Corylus
989	avellana L.): alternative hypotheses, in: Chambers, F.M. (Ed.), Climate Change and Human
990	Impact on the Landscape. Chapman & Hall, London, pp. 205–215.
991	78. Jamrichová, E., Potůčková, A., Horsák, M., Hajnalová, M., Barta, P., Tóth, P., Kuneš, P.,
992	2014. Early occurrence of temperate oak-dominated forest in the northern part of the Little
993	Hungarian Plain, SW Slovakia. The Holocene 24, 1810–1824.
994	doi:10.1177/0959683614551225.
995	79. Kaplan, J.O., Pfeiffer, M., Kolen, J.C.A., Davis, B.A.S., 2016. Large Scale Anthropogenic
996	Reduction of Forest Cover in Last Glacial Maximum Europe. PLoS ONE 11(11), e0166726.
997	doi:10.1371/journal.pone.0166726.
998	80. Keeley, J.E., 2009. Fire intensity, fire severity and burn severity: a brief review and
999	suggested usage. International Journal of Wildland Fire 18, 116–126. doi:10.1071/WF07049.
1000	81. Kuneš, P., Svobodová-Svitavská, H., Kolář, J., Hajnalová, M., Abraham, V., Macek, M.,
1001	Tkáč, P., Szabó, P., 2015. The origin of grasslands in the temperate forest zone of east-
1002	central Europe: long-term legacy of climate and human impact. Quaternary Science Reviews
1003	116, 15-27. doi:10.1016/j.quascirev.2015.03.014.
1004	82. Katz, N.J., Katz, S.V., Skobeeva, E.I., 1977. Atlas of Plant Remains in Peat. Nedra, Moscow.
1005	83. Kelly, R., Higuera, P.E., Barrett, C.M., Hu, F.S., 2011. A signal-to-noise index to quantify the
1006	potential for peak detection in sediment-charcoal records. Quaternary Research, 75, 11-17.
1007	doi:10.1016/j.yqres.2010.07.011.

- 1008 84. Killick, R., and Eckley, I.A., 2014. Change point: an R Package for Change point Analysis.
 1009 Journal of Statistical Software 58(3). doi: 10.18637/jss.v058.i03.
- 1010 85. Lavalle, C., Micale, F., Houston, T.D., Camia, A., Hiederer, R., Lazar, C., Conte, C., Amatulli,
- 1011 G., Genovese, G., 2009. Climate change in Europe. 3. Impact on agriculture and forestry. A
- review. Agronomy for Sustainable Development 29, 433–446. doi:10.1051/agro/2008068.
- 1013 86. Linder, M., Fitzgerald, J.B., Zimmermann, N., Reyer, C., Delzon, S., van der Maaten, E.,
- 1014 Schelhaas, M-J., Lasch, P., Eggers, J., van der Maaten-Theunissen, M., Suckow, F., Psomas,
- 1015 A., Poulter, B., Hanewinkel, M., 2014. Climate Change and European forests: What do we
- 1016 know, what are the uncertainties, and what are the implications for forest management? Journal
- 1017 of Environmental Management 146, 69-83. doi:10.1016/j.jenvman.2014.07.030.
- 1018 87. Litt, T., Scholzel, C., Kuhl, N., Brauer, A., 2009. Vegetation and climate history in the
 1019 Westeifel volcanic field (Germany) during the past 11,000 years based on annually laminated
 1020 lacustrine maar sediments. Boreas 38, 679-690. doi:10.1111/j.1502-3885.2009.00096.x.
- 1021 88. Lung, T., Lavelle, C., Hiederer, R., Dosio, A., Bouwer, L.M., 2013. A multi-hazard regional
 1022 level impact assessment for Europe combining indicators of climatic and non-climatic change.
 1023 Global Environmental Change 23, 522-536. doi:10.1016/j.gloenvcha.2012.11.009.
- 1024 89. MacDonald, G.M., Larsen, C.P.S., Szcicz, J.M., Moser, K.A., 1991. The reconstruction of
 1025 boreal forest fire history from lake sediments: a comparison of charcoal, pollen,
 1026 sedimentological, and geochemical indices. Quaternary Science Reviews 10, 53-71.
 1027 doi:10.1016/0277-3791(91)90030-X.
- 90. Maher, L.J., 1972. Nomograms for counting 0.95 confidence limits of pollen data. Review of
 Palaeobotany and Palynology 13, 85–93.

- 1030 91. Maher, L.J., Heiri, O., and Lotter, A.F., 2012. Assessment of uncertainties associated with
- 1031 palaeolimnological laboratory methods and microfossil analysis, in: Birks, H.J.B., Lotter, A.F.,
- Juggins, S., Smol, J.P. (Eds). Tracking Environmental Change Using Lake Sediments, Vol. 5:
- 1033 Data Handling and Numerical Techniques. Springer, Dordrecht, pp. 143–166.
- 1034 92. Marlon, J.R., Bartlein, P.J., Daniau, A-L., Harrison, S.P., Maezumi, S.Y., Power, M.J.,
- Tinner, W., Vannière, B., 2013. Global biomass burning: a synthesis and review of Holocene
 paleofire records and their controls. Quaternary Science Reviews 65, 5-25.
- 1037 doi:10.1016/j.quascirev.2012.11.029.
- 1038 93. Mauri, A., Davis, B.A.S., Collins, P.M., Kaplan, J.O., 2015. The Climate of Europe during
- 1039 the Holocene: a gridded pollen-based reconstruction and its multiproxy evaluation,
- 1040 Quaternary Science Reviews 112, 109–127. doi:10.1016/j.quascirev.2015.01.013.
- 94. Mentlík, P., Minár, J., Břízová, E., Lisá, L., Tábořík, P., Stacke, V., 2010. Glaciation in the
 surroundings of Prásilské Lake (Bohemian Forest, Czech Republic). Geomorphology 117,
 181-194.
- 1044 95. Minckley, T.A., and Long, C.J., 2016. Paleofire severity and vegetation change in the
- 1045 Cascade Range, Oregon, USA. Quaternary Research 85, 211–217.
- doi:10.1016/j.yqres.2015.12.010.
- 1047 96. Mooney, S.D. and Tinner, W., 2011. The analysis of charcoal in peat and organic sediments.
 1048 Mires and Peat 7, 1–18.
- 1049 97. Niklasson, M. and Granström, A., 2000. Numbers and sizes of fires: long-term spatially
- 1050 explicit fire history in a Swedish boreal landscape. Ecology 81, 1484–1499.
- doi:10.1890/0012-9658(2000)081[1484:NASOFL]2.0.CO;2.

- 1052 98. Niklasson, M., 2002. A comparison of three age determination methods for suppressed
- 1053 Norway spruce: implication for age structure analysis. Forest Ecology and Management 161,

1054 279–288. Doi:10.1016/S0378-1127(01)00500-X.

- 1055 99. Niklasson, M., Zin, E., Zielonka, T., Feijen, M., Korczyk, A.F., Churski, M., Samojlik, T.,
- 1056 Jędrzejewska, B., Gutowski, J.M., Brzeziecki, B., 2010. A 350-year tree-ring fire record from
- 1057 Białowieża Primeval Forest, Poland: implications for Central European lowland fire history.

1058 Journal of Ecology 98, 1319-1329. doi:10.1111/j.1365-2745.2010.01710.x.

- 1059 100. Novák, J., Sádlo, J., Svobodová-Svitavská, H., 2012. Unusual vegetation stability in a
- lowland pine forest area (Doksy region, Czech Republic). The Holocene 22, 947-955.
- doi:10.1177/0959683611434219.
- 1062 101. Ohlson, M., Brown, K.J., Birks, H.J.B., Grytnes, J-A., Hörnberg, G., Niklasson, M.,
- 1063 Seppä, H., Bradshaw, R.H.W., 2011. Invasion of Norway spruce diversifies the fire regime in
- boreal European forests. Journal of Ecology 99, 395-403. doi:10.1111/j.1365-
- 1065 2745.2010.01780.x.
- 1066 102. Pelc, Z. and Šebesta, J., 1994: Geologická mapa ČR. List 22–33 Kašperské Hory.
 1067 1:50,000. Český geologický ústav Praha.
- 1068 103. Per i, A., Onac, B.P., Wynn, J.G., Blaauw, M., Ionita, M., Hansson, M., 2017.
- Holocene winter climate variability in Central and Eastern Europe. Nature 7, 1–8.
- 1070 doi:10.1038/s41598-017-01397-w.
- 1071 104. Power, M.J., Marlon, J., Ortiz, N., Bartlein, P.J., Harrison, S.P., Mayle, F.E., Ballouche,
- 1072 A., Bradshaw, R.H.W., Carcaillet, C., Cordova, C., Mooney, S., Moreno, P.I., Prentice, I.C.,
- 1073 Thonicke, K., Tinner, W., Whitlock, C., Zhang, Y., Zhao, Y., Ali, A.A., Anderson, R.S., Beer,
- 1074 R., Behling, H., Briles, C., Brown, K.J., Brunelle, A., Bush, M., Camill, P., Chu, G.Q., Clark,

- J., Colombaroli, D., Connor, S., Daniau, A.-L., Daniels, M., Dodson, J., Doughty, E., Edwards, 1075 M.E., Finsinger, W., Foster, D., Frechette, J., Gaillard, M.-J., Gavin, D.G., Gobet, E., Haberle, 1076 S., Hallett, D.J., Higuera, P., Hope, G., Horn, S., Inoue, J., Kaltenrieder, P., Kennedy, L., Kong, 1077 Z.C., Larsen, C., Long, C.J., Lynch, J., Lynch, E.A., McGlone, M., Meeks, S., Mensing, S., 1078 Meyer, G., Minckley, T., Mohr, J., Nelson, D.M., New, J., Newnham, R., Noti, R., Oswald, 1079 W., Pierce, J., Richard, P.J.H., Rowe, C., Sanchez Goñi, M.F., Shuman, B.N., Takahara, H., 1080 1081 Toney, J., Turney, C., Urrego-Sanchez, D.H., Umbanhowar, C., Vandergoes, M., Vannière, B., Vescovi, E., Walsh, M., Wang, X., Williams, N., Wilmshurst, J., Zhang, J.H., 2008. 1082 Changes in fire regimes since the Last Glacial Maximum: an assessment based on a global 1083 1084 synthesis and analysis of charcoal data. Climate Dynamics 30, 887-907. doi:10.1007/s00382-007-0334-x. 1085
- 1086 105. Punt, W. 1976-1996. The northwest European pollen flora 1-7. Elsevier, Amsterdam.
- 1087 106. R Core Development Team, 2012. R: a Language and Environment for Statistical
 1088 Computing, Reference Index Version 2.14. R Foundation for Statistical Computing, Vienna,
 1089 Austria.
- 1090 107. Reimer, P.J., Bard, E., Bayliss, A., Beck, J.W., Blackwell, P.G., Ramsey, C.B., Buck, C.E.,
- 1091 Cheng, H., Edwards, R.L., Friedrich, M., Grootes, P.M., Guilderson, T.P., Haflidason, H.,
- 1092 Hajdas, I., Hatté, C., Heaton, T.J., Hoffmann, D.L., Hogg, A.G., Hughen, K.A., Kaiser, K.F.,
- 1093 Kromer, B., Manning, S.W., Niu, M., Reimer, R.W., Richards, D.A., Scott, E.M., Southon,
- J.R., Staff, R.A., Turney, C.S.M., van der Plicht, J., 2013. IntCal13 and Marine13 radiocarbon
- age calibration curves 0–50,000 years cal BP. Radiocarbon 55(4), 1869-1887.
 doi:10.2458/azu js rc.55.16947.

- 1097 108. Rejczak, J., Pall, P., Schär, C., 2013. Projections of extreme precipitation events in regional
 1098 climate simulations for Europe and the Alpine Region. Journal of Geophysical Research
 1099 118(9), 3610-3626. doi:10.1002/jgrd.50297,
- 100 109. Riehl, S., Pustovoytov, K.E., Hotchkiss, S., Bryson, R.A., 2009. Local Holocene
 environmental indicators in Upper Mesopotamia: Pedogenic carbonate record vs.
 archaeobotanical data and archaeoclimatological models. Quaternary International 209, 154–
 162. doi:10.1016/j.quaint.2008.06.012.
- 1104 110. Robichaud, P.R., 2000. Fire effects on infiltration rates after prescribed fire in Northern
 1105 Rocky Mountain forests, USA. Journal of Hydrology 231, 220–229. doi:10.1016/S00221106 1694(00)00196-7.
- 1107 111. Seneviratne, S.I., N. Nicholls, D. Easterling, C.M. Goodess, S. Kanae, J. Kossin, Y. Luo,
- 1108 J. Marengo, K. McInnes, M. Rahimi, M. Reichstein, A. Sorteberg, C. Vera, and X. Zhang,
- 1109 2012: Changes in climate extremes and their impacts on the natural physical environment. In:
- 1110 Managing the Risks of Extreme Events and Disasters to Advance Climate Change Adaptation
- 1111 [Field, C.B., V. Barros, T.F. Stocker, D. Qin, D.J. Dokken, K.L. Ebi, M.D. Mastrandrea, K.J.
- 1112 Mach, G.-K. Plattner, S.K. Allen, M. Tignor, and P.M. Midgley (eds.)]. A Special Report of
- 1113 Working Groups I and II of the Intergovernmental Panel on Climate Change (IPCC).
- 1114 Cambridge University Press, Cambridge, UK, and New York, NY, USA, pp. 109-230.
- 1115 112. Šída P., Eigner J., Fröhlich J., Moravcová M. & Franzeová D., 2011: Doba kamenná v
- 1116 povodí horní Otavy [Stone Age of the Upper Otava River region]. Archeologické výzkumy v
- 1117 jižních Čechách Supplementum 7, České Budějovice–Plzeň, 184 pp.
- 1118 113. Sommer, C. S., ed., 2006, Archäologie in Bayern: Fenster zur Vergangenheit. Regensburg.

- 1119 114. Stockmarr, J., 1972. Tablets with spores used in absolute pollen analysis. Pollen and Spores
 1120 13, 614–621.
- 1121 115. Tinner, W., Conedera, M., Ammann, B., Gaggeler, H.W., Gedye, S., Junes, R., Sagesser,
- B., 1998. Pollen and charcoal in lake sediments compared with historically documented forest
- 1123 fires in southern Switzerland since AD 1920. The Holocene 8, 31-42.
 1124 doi:10.1191/095968398667205430.
- 1125 116. Tinner, W., Hubschmid, P., Wehrli, M., Ammann, B., Conedera, M., 1999. Long-term fire
 1126 ecology and dynamics in southern Switzerland. Journal of Ecology 87, 273-289.
 1127 doi:10.1046/j.1365-2745.1999.00346.x.
- 1128 117. Tinner, W., Conedera, M., Gobet, E., Hubschmid, P., Wehrli, M., Ammann, B., 2000. A
 palaeoecological attempt to classify fire sensitivity of trees in the southern Alps. The Holocene
 10, 565–574. doi:10.1191/095968300674242447.
- 1131 118. Tinner, W. and Hu, F.S., 2003. Size parameters, size-class distribution and area-number
 relationship of microscopic charcoal: Relevance for fire reconstruction. The Holocene 13, 499–
 505. doi:10.1191/0959683603hl615rp.
- 1134 119. Tomlinson, P., 1985. An aid to the identification of fossil buds, bud-scales and catkin1135 bracts of British trees and shrubs. Circaea 3, 45–130.
- 1136 120. Valese, E., Conedera, M., Held, A.C., Ascoli, D., 2014. Fire, humans and landscape in
- the European Alpine region during the Holocene. Anthropocene 6, 63-74.
- doi:10.1016/j.ancene.2014.06.006.
- 1139 121. Vannière, B., Blarquez, O., Rius, D., Doyen, E., Brücher, T., Colomaroli, D., Connor, S.,
- 1140 Feurdean, A., Hickler, T., Kaltenrieder, P., Lemmen, C., Leys, B., Massa, C., Olofsson, J.,

- 11412016. 7000-year human legacy of elevation-dependent European fire regimes. Quaternary
- 1142 Science Reviews 132, 206-212. doi:10.1016/j.quascirev.2015.11.012.
- 1143 122. Vencl S. (ed.), Fröhlich J., Horáček I., Michálek J., Pokorný P., Přichystal A., 2006.
- 1144 Nejstarší osídlení jižních Čech. Paleolit a mesolit [The earliest settlement of South Bohemia.
- 1145 Palaeolithic and Mesolithic]. Institute of Archaeology CAS, Prague, 475 pp.
- 1146 123. Vrba, J., Kopáček, J., Straškrabová, V., Hejzlar, J., Šimek, K., 1996. Limnological
- 1147 research of acidified lakes in Czech part of the Šumava Mountains: trophic status and
- dominance of microbial food webs. Silva Gabreta 1, 151-164.
- 1149 124. Vrba, J., Kopáček, J., and Fott, J., 2000. Long-term limnological research of the
 Bohemian Forest lakes and their recent status. Silva Gabreta 4, 7-28.
- 1151 125. Whitlock, C., and Larsen, C., 2001. Charcoal as a fire proxy, in: Smol, J.P., Birks, H.J.B.,
- Last, W.M. (Eds.), Tracking Environmental Change Using Lake Sediments. Springer,
 Dordrecht, 75-97.
- 1154 126. Whitlock, C., Shafer, S.L., Marlon, J., 2003. The role of climate and vegetation change in
- shaping past and future fire regimes in the northwestern US and the implications for
- ecosystem management. Forest Ecology and Management 178, 5-21. doi:10.1016/S0378-
- 1157 1127(03)00051-3.
- 1158 127. Whitlock, C., Higuera, P.E., McWethy, D.B., Briles, C.E., 2010. Paleoecological
- 1159 perspectives on fire ecology: revisiting the fire-regime concept. The Open Ecology Journal,
- 1160 3, 6–23. doi:10.2174/1874213001003020006.
- 1161 128. Wood, S.N., 2006. *Generalized Additive Models: an introduction with R*. Boca Raton:
 1162 CRC/Chapman & Hall

- 1163 129. Xanthopoulos, G., Calfapietra, C., Fernandes, P., 2012. Fire Hazard and Flammability of
- European Forest Types, in: Moreira, F., Arianoutsou, M., Corona, P., De las Heras, J. (Eds.),
- 1165 Post-Fire Management and Restoration of Southern European Forests, Managing Forest
- 1166 Ecosystems, vol 24. Springer, Dordrecht, 79-92.
- 1167 130. Zackrisson, O., 1977. Influence of forest fires on north Swedish boreal forest. Oikos 29,
- 1168 22-32.
- 1169