

Deciphering the Late Cretaceous-Cenozoic structural evolution of the North Peruvian forearc system

N. Espurt, S. Brusset, P. Baby, P Henry, M. Vega, Y. Calderon, L. Ramirez,

M. Saillard

► To cite this version:

N. Espurt, S. Brusset, P. Baby, P Henry, M. Vega, et al.. Deciphering the Late Cretaceous-Cenozoic structural evolution of the North Peruvian forearc system. Tectonics, 2018, 37 (1), pp.251-282. 10.1002/2017TC004536 . hal-01792862

HAL Id: hal-01792862 https://hal.science/hal-01792862

Submitted on 15 May 2018 $\,$

HAL is a multi-disciplinary open access archive for the deposit and dissemination of scientific research documents, whether they are published or not. The documents may come from teaching and research institutions in France or abroad, or from public or private research centers. L'archive ouverte pluridisciplinaire **HAL**, est destinée au dépôt et à la diffusion de documents scientifiques de niveau recherche, publiés ou non, émanant des établissements d'enseignement et de recherche français ou étrangers, des laboratoires publics ou privés.

1 Deciphering the Late Cretaceous-Cenozoic structural evolution of the

2 North Peruvian forearc system

3

N. Espurt¹, S. Brusset², P. Baby², P. Henry¹, M. Vega³, Y. Calderon⁴, L. Ramirez⁴ and M. Saillard⁵

- ⁶ ¹Aix-Marseille Univ, CNRS, IRD, Coll de France, CEREGE, Aix en Provence, France
- ⁷ ²Géosciences Environnement Toulouse (GET), Université de Toulouse, CNRS UMR 5563 /
- 8 UR 234 IRD / UPS Toulouse / CNES, 14 Avenue Edouard Belin, 31400 Toulouse, France
- 9 ³Universidad Nacional de San Antonio Abad del Cusco, Cusco, Peru
- ⁴PERUPETRO S.A., Avenida Luis Aldana, 320 San Borja, Lima 41, Peru
- ⁵Université Côte d'Azur, IRD, CNRS, Observatoire de la Côte d'Azur, Géoazur, Valbonne,
- 12 France
- 13 Corresponding author: Nicolas Espurt (espurt@cerege.fr)
- 14

15 Key Points:

- The North Peruvian forearc system structure is driven by buried imbricate thrust
 systems bounding thrust-top sedimentary depocenters
- The Late Cretaceous-Cenozoic accretion and uplift of the forearc system was
 punctuated by zones of crustal normal to strike-slip faulting
- The forearc system evolution was controlled by subduction dynamics, thick sediment
 accumulation, and bathymetric asperities
- 22

23 Abstract

The link between plate tectonics and the evolution of active margins is still an ongoing task to 24 challenge since the acceptance of plate tectonic paradigm. This paper aims at deciphering the 25 structural architecture and uplift history of the North Peruvian forearc system to better 26 understand the evolution and the mechanics that govern the Late Cretaceous-Cenozoic 27 building of this active margin. In this study, we report surface structural geology data, 28 interpretation of seismic reflection profiles, apatite fission-track data, and the construction of 29 two offshore-onshore crustal-scale balanced cross sections. The structure of the North 30 31 Peruvian forearc system is dominated by an accretionary style with northwestward propagation of thrust-related structural highs involving continental/oceanic basement rocks, 32 and off-scrapped sediments. The thrust systems bound thick thrust-top forearc depocenters 33 34 mainly deformed by crustal normal to strike-slip faults and thin-skinned gravitational 35 instabilities. The sequential restoration of the margin calibrated with apatite fission-track data suggests a correlation between uplift, shortening and plate convergence velocity during Late 36 37 Cretaceous and Miocene. Pliocene-Quaternary shortening and uplift of the coastal zone is rather related to the subduction of asperities during convergence rate decrease. The 38 development of crustal normal to strike-slip faulting and subsidence zones might be the 39 consequence of slab flexure, local basal erosion along subduction fault, and/or oblique 40 subduction associated with sediment loading control. We conclude that the evolution of the 41 North Peruvian forearc system was controlled by subduction dynamics, strong sediment 42 accumulation and recent ridge subduction, and it recorded the orogenic loading evolution of 43

44 the Andes over the Cenozoic.

45 **1 Introduction**

46 Forearc systems develop on the subducting oceanic lithosphere ahead of the overriding orogenic wedge/magmatic arc [Dickinson and Seelv, 1979; Dickinson, 1995]. From sea to 47 land, these systems are classically composed of: a distal trench basin, an outer subduction 48 49 wedge, including a frontal accretionary prism and a middle prism (structural high) overlapped by trench-slope basins, and an inner crustal wedge corresponding to the orogenic 50 wedge/magmatic arc overlapped by a forearc depocenter [Bailleul et al., 2007; Noda, 2016]. 51 52 Modern forearc systems are tectonically active and associated with faulting, vertical motions and volcanism, and they are the site of largest and most destructive earthquakes and tsunamis 53 [e.g., Bilek, 2010; Schurr et al., 2012; Hall et al., 2012; Villegas-Lanza et al., 2016; Saillard 54 55 et al., 2017; Benavente et al., 2017]. Although it is widely accepted that forearc deformation is the product of both compressional and extensional tectonics [Noda, 2016], the temporal and 56 spatial variations as well as the origin of these tectonics mechanisms are still poorly 57 understood. As well as, the deep large-scale structural architecture of these systems remains 58 poorly defined [e.g., Shiki and Misawa, 1982; Chanier et al., 1999; Barnes et al., 2002; 59 Laursen et al., 2002; Melnick et al., 2006; López et al., 2008; Saura et al., 2008; Mukti et al., 60 2012; Moore et al., 2015; Mora-Bohórquez et al., 2017]. Several studies pointed out that the 61 dynamics of the subduction (direction, velocity, flexure), subducting plate relief (roughness, 62 seamount, ridge), degrees of sediment influx at the trench, plate contact conditions, overriding 63 plate tectonics and magmatic arc history might exert a strong control on the structural style 64 65 (accretion or erosion), and development of many forearc systems on Earth [e.g., Royden, 1993; Le Pichon et al., 1993; Lallemand et al., 1994; Dickinson, 1995; Von Huene and 66 Lallemand, 1990; Clift and Vannucchi, 2004; Fuller et al., 2006; Regalla et al., 2013; Takano 67 et al., 2013; Carminati et al., 2014; Tsuji et al., 2015; Martinod et al., 2016; Noda, 2016; 68

69 *Collot et al.*, 2017].

Forearc regions have been generally discarded by petroleum industry mostly because 70 of their high structural and stratigraphic complexities, polyphase tectonic histories, active 71 72 tectonics and their inferred low petroleum potential. The giant Talara petroleum province of the North Peruvian forearc system ($\sim 4^{\circ}$ S) is one of the striking exceptions to this generally 73 held idea [Moberly et al., 1982; Carozzi and Palomino, 1993; Higley, 2004; Fildani et al., 74 75 2005] (Figure 1). This frontier zone represents a challenge for future georesource explorations and strategies in forearc areas. Apart from stratigraphic and provenance data [Fildani et al., 76 2008; Hessler and Fildani, 2015; Witt et al., 2017], the Cenozoic tectonic evolution of this 77 forearc system has never been documented in terms of structural reconstruction of different 78 episodes of its deformation. 79

The active Andean margin of Ecuador, Peru and northern Chile (1°N-33°S) is 80 described as a type example of modern erosion margin [e.g., Von Huene and Lallemand, 81 1990; Collot et al., 2002; Clift et al., 2003; Hoffmann-Rothe et al., 2006]. However, the 82 results presented here show that the tectonic style of the northern Peruvian margin is mostly 83 dominated by accretion of crustal and sedimentary rocks during the Cenozoic. Contrary to 84 other forearc basins of the Peruvian Andes, the North Peruvian margin is characterized by a 85 thick Cretaceous to Quaternary siliciclastic succession up to ~11 km-thick that extends 86 onshore and offshore [Gutscher et al., 1999a; Collot et al., 2002; Fernández et al., 2005]. The 87 modern margin receives large clastic sedimentary influx from the Guayas River in Ecuador, 88 and Tumbes and Chira Rivers in Peru [Salomons et al., 2005]. Numerous and high quality 89 90 2D-3D onshore-offshore seismic reflection data indicate that the structure of the basin is complex with extensional tectonic regime and gravitational sliding at surface [Shepherd and 91 92 Moberly, 1981; Moberly et al., 1982; Deniaud et al., 1999; Witt et al., 2006; Witt and 93 Bourgois, 2010; Bourgois, 2013], probably controlled by strong sediment accumulation, together with offshore strike-slip systems, and prominent structural imbricates of continental 94 and/or oceanic material [Séranne, 1987]. This study integrates a multi-disciplinary approach, 95 96 including structural geology, interpretation of seismic reflection profiles, cross section balancing and apatite fission-track data in order to decipher the structure of the North 97 Peruvian forearc system, and provide a complete subduction-scale evolutionary scenario 98 99 during the Late Cretaceous and Cenozoic. We provide new insights into the comprehension and quantification of the tectonics and geodynamics processes of the subduction zone and 100 associated forearc system. 101

- 102 2 Geological background
- 103 2.1 Tectonic context

The Nazca (Farallon)-South American plate convergence system is characterized by a 104 rapid westward displacement of the continental South American plate above the oceanic 105 Nazca (Farallon) plate since the Upper Cretaceous [Frutos, 1981; Marrett and Strecker, 106 2000]. In northern Peru, the subduction of the Nazca plate beneath the South American plate 107 is N83°E trending, oblique to the N30-40°E trend of the Northern Andes [Villegas-Lanza et 108 al., 2016]. The Nazca and South American plates move at an absolute rate of 22 mm/yr and 109 47 mm/yr, respectively [Gripp and Gordon, 2002]. Somoza and Ghidella [2012] showed that 110 the westward motion of the South American plate may have been constant (between ~30 and 111 112 ~40 mm/yr) during the last 40 Ma whereas the eastward motion of the Nazca (Farallon) plate has changed over this period. Plate reconstructions of Somoza and Ghidella [2012] suggest 113 that the Late Cretaceous-Cenozoic convergence history between the Nazca and South 114 American plate is characterized by an increase of the convergence rate between Paleocene to 115 Late Oligocene (from 4 to 14 cm/yr) including two accelerations at ~56-43 Ma and ~32-24 116 Ma, followed by a global decrease between Miocene to present day. The Late Oligocene-117

118 Early Miocene convergence peak coincides approximately with the breakup of the Farallon

- 119 plate and creation of Cocos and Nazca plates [Londsale, 2005; Somoza and Ghidella, 2012].
- 120 In northern Peru and Ecuador the variations in the convergence rate are more or less
- 121 correlated with deformational stages in the forearc zones [e.g., *Daly*, 1989; *Jaillard and Soler*,
- 122 1996; *Jaillard et al.*, 1997] and pronounced arc magmatic productivity [*Schütte et al.*, 2010].
- 123 The Ecuadorian margin suffers the collision of Cretaceous oceanic terranes during the Late 124 Paleocene-Early Eocene [*Jaillard et al.*, 1997]. There is no evidence for oceanic terranes
- 125 along the northern Peruvian margin, except in the Paita area (Figure 1a), where oceanic
- boulders are found in the Early Eocene conglomerates of the Mogollon Formation [*Pecora et*
- *al.*, 1999]. In addition, plate model reconstructions [e.g., *Sdrolias and Müller*, 2006] show that
- the age of the subducting oceanic lithosphere under the northern Peruvian margin varied
- through the Cenozoic from ~60-70 Ma (Paleocene) to ~20-30 Ma (present).

Nazca (Farallon)-South America plate convergence system has been associated with 130 subduction of numerous topographic asperities during the Cenozoic times [e.g. Gutscher et 131 al., 2002; Espurt et al., 2008]. For instance, in Ecuador, the subduction of the broad Carnegie 132 ridge began ~8-15 Ma ago [Daly, 1989; Gutscher et al., 1999a; Schütte et al., 2010], ~3-5 Ma 133 ago [Michaud et al., 2009; Collot et al., 2009], or ~1-2 Ma ago [Lonsdale and Klitgord, 1978] 134 and is uplifting the Ecuadorian forearc zone [Pedoja et al., 2006]. In northern Peru, the 135 enigmatic Inca Plateau subducted in the Middle Miocene [Gutscher et al., 1999b] or 136 somewhat earlier [Skinner and Clayton, 2013] and would be responsible for slab flattening 137 138 (northern edge of the Peruvian flat slab segment). Currently, N50–55°E trending aseismic ridges/scaps (Sarmiento, Alvarado and Grijalva) are being subducted obliquely beneath the 139 140 northern Peruvian margin and southern Ecuadorian margin (Figure 1). These 1-2 km-high and 141 20-40 km-wide asperities migrate southward along the margin [Lonsdale, 2005].

The study area belongs in the Huancabamba deflection zone where the structural strike 142 143 of the Andes shows a significant rotation (Figure 1a). North of the Huancabamba deflection, the North Peruvian forearc system is part of the NNE-trending Northern Andes, overprinting a 144 Triassic-Jurassic rift well defined in Ecuador [Spikings et al., 2016]. The post-Oligocene 145 rotations are $\sim 25^{\circ}$ clockwise north of the deflection, in the Lanconces basin [*Mitouard et al.*, 146 1990] (Figure 1b). Recent large-scale analyses of GPS data in Peru and Ecuador [Nocquet et 147 al., 2014; Chlieh et al., 2014; Villegas-Lanza et al., 2016] suggest that the North Peruvian 148 forearc system currently belongs to the rigid forearc Inca Sliver that encompasses the 149 southernmost Ecuador and Peru. This sliver moves at 4-5 mm/yr southeastwards (Figure 1a). 150

151 The North Peruvian forearc system extends 200-km-wide onshore and offshore between the Peru trench and the Western Cordillera volcanic arc (Figure 1a). It is a 152 tectonically active system related to the post-Jurassic geodynamics of the Nazca (Farallon) 153 and South American convergence plate system [Jaillard et al., 1990]. The North Peruvian 154 forearc system displays a complex structural architecture with a southeastern onshore domain 155 including basement highs, such as the Amotape High and subsurface Carpitas-Zorritos High, 156 and a northwestern offshore domain characterized by a shallow-water (120 mbsl) flat-topped 157 158 high so-called Banco Peru [Fernández et al., 2005; Auguy et al., 2017; Calvès et al., 2017], located ~50 km seaward from the coastline (Figure 1b). These NE-trending structural highs 159 delimit four major depocenters of Cretaceous and Cenozoic siliciclatic strata (Lancones, 160 Talara, Tumbes and Trench-Slope forearc depocenters) reaching locally more than 9 km in 161 thickness (Figure 1b). These depocenters are deformed by numerous normal growth faults and 162 gravitational instabilities, and strike-slip faults in the offshore Tumbes depocenter [Séranne, 163 1987; Witt and Bourgois, 2010]. The offshore Tumbes depocenter connects northward with 164 the Guayaquil basin, which is described as a pull-apart basin [Travis et al., 1974; Shepherd 165 and Moberly, 1981; Deniaud et al., 1999; Witt and Bourgois, 2010] (Figure 1a). 166

Exhumation history of the North Peruvian margin is poorly constrained by geochronological and thermochronological data. Some apatite and zircon fission-track, and apatite (U-Th)/He studies in the Ecuadorian and North Peruvian forearc zones suggest that the exhumation may have started in Late Cretaceous-Paleogene (65-45 Ma) and Eocene (45-39

171 Ma) [Spikings et al., 2005; Wipf, 2006; Spikings et al., 2010]. Stratigraphic and provenance

data of *Fildani et al.* [2008] and *Hessler and Fildani* [2015] in the Talara depocenter suggest
that the relief of the Amotape High was in place since the Early Eocene with transverse and

- 174 longitudinal drainage systems.
- 175 2.2 Stratigraphy

The tectono-stratigraphy of the North Peruvian forearc system is summarized inFigure 2 and described hereafter.

178 2.2.1 Paleozoic-Triassic Amotape continental basement

Continental basement rocks (named the Amotape basement) form the large Paleozoic 179 outcrops of the Amotape High and La Brea (Figures 1b and 3). They are composed of highly 180 deformed Mississippian, Devonian and older (Ordovician?) metasediments, schists and 181 gneisses (Figure 4a) [e.g., Witt et al., 2017]. Metamorphic rocks are locally covered by 182 Pennsylvanian turbidites of the Chaleco de Paño Formation and Permian limestones (Figure 183 184 4b). Paleozoic rocks are intruded by Triassic granite with ages ranging from 230 Ma to 220 Ma [Sánchez et al., 2006; Witt et al., 2017]. Subsurface and field data provide evidence for 185 metamorphic and granitic basement below the Talara depocenter and the Carpitas-Zorritos 186 High [Fernández et al., 2005] (Figures 1b and 3). 187

The Amotape basement corresponds to the southward prolongation of the Ecuadorian 188 Eastern Cordillera (so-called Cordillera Real), and it connects southward with the Coastal 189 Cordillera of Peru (Paita and Illescas Highs; Figure 1a). To the south, the Amotape basement 190 connects to the outer shelf high of Trujillo and Salaverry basins [Romero et al., 2013; Witt et 191 al., 2017]. The Amotape basement is interpreted to form a continental block accreted onto the 192 South American margin in the Early Permian [Ramos, 2009] or Early Cretaceous [Mourier et 193 al., 1988; Winter et al., 2010]. It is also interpreted as a rifted fragment of South America 194 (western Pangaea) within a back-arc setting in the Triassic [Riel et al., 2014; Spikings et al., 195 2015; Witt et al., 2017]. 196

197 2.2.2 Cretaceous series of the Lancones depocenter

The Lancones depocenter exhibits a ~4 km-thick Albian to Campanian sedimentary succession deposited in forearc basin settings associated with small intrusive bodies [*Jaillard et al.*, 1999; *Valencia and Uyen*, 2002; *Winter et al.*, 2010] (Figures 2 and 3). The series are connected eastward with the Celica continental arc [*Lebras et al.*, 1987; *Jaillard et al.*, 1999], and pinchout northwestward onto the Amotape High.

203 The basal Albian series consist of massive conglomerates of the Gigantal Formation and conglomerate channels, grainstones and shales of the Pananga Formation. These series 204 are mainly exposed along the southeastern flank of the Amotape High. The conglomerates 205 206 contain clasts exclusively sourced from the Amotape basement and the Celica arc. The upper Albian Muerto Formation consists of oil-bearing limestones and black shales. Southeastward, 207 the Muerto Formation shows volcanoclastics and breccias intercalations corresponding to the 208 Lancones Formation. The overlying Cenomanian and Turonian rocks consists of turbidites, 209 shallow marine volcanoclastic sandstones and grey to black shales of the Huasimal, Jahuay 210 Negra and Encuentros Formations. This package is unconformably overlain by Campanian 211

coarse-grained sandstones of the Tablones Formation. The Cretaceous succession is topped byshallow marine black shales and sandstones of the Pazul/Redondo Formation.

South of the Huaypirá fault, Cretaceous series are unconformably overlain by Eocene
strata of Chocan, Verdun and Chira Formations, and Late Eocene or Oligocene Mirador
Formation particularly developed in the Sechura basin [*Valencia and Uyen*, 2002] (Figures 1
and 2). No evidence of Cretaceous strata has been described in the northern part of the Talara
depocenter. However, Cretaceous series are known in subsurface from exploration wells south
of Mancora city [*Fernández et al.*, 2005] (Figure 1b).

220 2.2.3 Cenozoic series of the Talara and Tumbes depocenters

Detrital U-Pb zircon ages suggest that Cenozoic sediments of the onshore Talara 221 222 depocenter are mainly sourced from the Paleozoic basement of the Western Cordillera of Peru and Amotape High [Hessler and Fildani, 2015; Witt et al., 2017] (Figure 1). Paleocene-223 224 Eocene series correspond to fluvial to deep-marine strata, reaching up to 3.5 km-thick in the 225 northern Talara depocenter, and more than 9 km-thick to the south [Séranne, 1987; Higley, 2004; Fernández et al., 2005]. Paleocene series are only known in exploration wells south of 226 the study area. In the study area, the Amotape basement is unconformably covered by Early 227 228 Eocene alluvial-fluvial series simplified as Mogollon-Salinas Formation (Figures 4a,b) [Higley, 2004; Fernández et al., 2005; Fildani et al., 2008]. It is composed of massive 229 conglomerates, grainstones including wood and vertebrate remains, and upper grey to red 230 shales [Fildani et al., 2008; Antoine et al., 2015]. Locally, the basal part of the Mogollon 231 Formation is formed by quartz conglomerate and grey shales of the San Cristobal Formation. 232 The Middle Eocene series are simplified as basal Talara Formation and upper Verdun 233 Formation deposited in deepwater environment [see details in Fildani et al., 2008]. The 234 Talara Formation consists of dark brown shales and grainstones intercalated with turbiditic 235 channels, breccias, mudstones and tuff layers. The Verdun Formation is interpreted as a 236 turbiditic system of thick conglomerate and sandstone intervals interbedded with thin-bedded 237 sandstone and mudstone. The Late Eocene Chira Formation consists of marine mudstone 238 deposited in a shallow marine environment. Subsurface data suggest that thinner 239 Paleocene(?)-Eocene series are also present at the base of the onshore Tumbes depocenter 240

241 [*Fernández et al.*, 2005].

Latest Eocene(?)-Oligocene sequences are characterized in the field and subsurface by 242 the appearance of coarse-grained fluviodeltaic sequences above a subaerial erosional surface 243 [Fernández et al., 2005]. The sequences consist of the massive Gilbert delta sytem of the 244 Latest Eocene or Oligocene Mirador Formation (Figure 4c) followed by prograding 245 fluviodeltaic sequences of the Oligocene Mancora Formation intercalated with white to pink 246 akosic and quartzitic sandstone, tuff, and conglomerate sequences of the Plateritos Formation 247 (Figure 4d) [Pozo, 2002; Vega, 2009]. Although Oligocene strata are cut by normal faults, 248 subtle (compressional?) growth strata geometries are locally recognized in the Plateritos and 249 Mancora sequences along the Bocapan River (Figure 4e). The Late Oligocene-Early Miocene 250 Heath formation consists of organic-rich dark brown to light grey lutites, siltstones and some 251 limestones and marls deposited in deepwater environment (more than 1 km depth). The Early 252 Miocene Zorritos Formation consists of aggradational to prograding marine-terrigenous and 253 subordinated varicolored shales sequences deposited within a flood to marine influenced 254 coastal plain setting. The Middle Miocene begins with a regional unconformity produced by 255 the erosion of the former platform and generation of valleys filled and covered by the 256 marginal marine and deltaic Middle Miocene Cardalitos and Late Miocene Tumbes 257 258 Formations and Latest Miocene-Pliocene Mal Pelo Formation [Fernández et al., 2005]. The uppermost Late Pliocene-Pleistocene La Cruz Formation and more recent sequences 259

260 unconformably overlay the underlying Mal Pelo sequences. Deposits consist of regional grey-

261 green claystone, some sandy interbeds with common shell fragments and dolomitized262 limestones.

Onshore, Pliocene-Pleistocene deposits correspond to marine terraces (including socalled Tablazos) along the coastline of the Talara depocenter [*Bosworth*, 1922; *DeVries*,
1988; *Macharé and Ortlieb*, 1994; *Pedoja et al.*, 2006; *Darrioulat*, 2011] and alluvial terraces
including well-rounded blocks of granite close to the Amotape High.

267 **3 Surface and subsurface structural architecture**

The northern Peruvian margin is characterized by a coastal desert [Garreaud, 2009] 268 providing an extremely good cross-sectional exposure of sedimentary units and geological 269 270 structures (Figures 4 and 5). To constrain the structural architecture of the North Peruvian forearc system, we used new field structural data, ten seismic reflection profiles (RIB93-01, 271 272 VMX09-01, VMX09-23, AIP92-15, PC99-11, BPZ23-16, PXII99-02, and L1, L2 and L3 273 extracted from 3D seismic cubes), and wells provided by PERUPETRO S.A. (see Figures 1b 274 and 3 for location). New onshore geological mapping (Figure 3) was performed using preexisting 1:100.000 INGEMMET (Instituto Nacional Geológico, Minero y Metalúrgico del 275 276 Perú) geological maps, field data and satellite images. Seismic profiles were depth-converted using the Move software and seismic velocities of sedimentary intervals (e.g., Etrys et al., 277 2002; Totake et al., 2017) from exploration wells (supporting information Table S1). 278

The morphostructure of the North Peruvian forearc system includes seven structural 279 units according to the geological map, field and subsurface data, and the cross sections which 280 are presented in this study. From arc to sea, these units are: the Lancones forearc depocenters, 281 the Amotape High, the Talara forearc depocenter, the Carpitas-Zorritos High, the Tumbes 282 forearc depocenter, the Banco Peru and frontal prism, and the subducting Nazca plate (Figure 283 1b). In the following, the structural architecture and kinematics of the North Peruvian forearc 284 system is presented along two N137°E- to N93°E-trending cross sections: a northeastern 285 transect A and a southwestern transect B (Figures 1b, 3 and 5). 286

287 3.1 The Lancones forearc depocenter

The southeastern edge of the North Peruvian forearc system is formed by the 288 Lancones forearc depocenter involving Cretaceous strata. Cretaceous strata are deformed by 289 290 NW-verging thrust-related anticlines (e.g., Totoras, Gallinazos, Jabonillos and Jahuaycito anticline) locally reactivating the onlap surface of the Cretaceous strata against the Amotapes 291 basement (Figures 5 and 6). Field data and interpretation of seismic line PXII99-02 indicate 292 293 that thrust faults may correspond to reactivated basement normal faults inherited from an 294 Early Cretaceous extensional period (Figures 7a and 8) as suggested by Jaillard et al. [1999] and Winter et al. [2010]. Inversion and thrusting was recorded by Late Cretaceous growth 295 strata in the Encuentros Formation [Jaillard et al., 1999; Andamayo, 2008]. 296

The Lancones depocenter shows NE- to E-trending Cenozoic normal faults that cut the pre-structured folds and thrusts (Figures 1b, 3 and 5). A major N35°E-trending 40-50°SEdipping fault corresponds to the Cuzco-Angolo normal fault which separates the Amotape High from the Lancones depocenter. South of the study area, E-trending S-dipping La Encanada and Huaypirá normal fault zones cut obliquely across compressional structures and Amotape High [*Valencia and Uyen*, 2002; *Andamayo*, 2008].

303 3.2 The Amotape High

The Amotape High represents a prominent range located between the Lancones and 304 Talara depocenters, reaching elevations of ~1500 masl and exposing Paleozoic rocks and 305 306 Triassic intrusions (Figures 1b, 3 and 5). It forms a ~140-km-long with a maximum width of ~20 km bulge onlapped by tilted Cretaceous and Cenozoic strata. The backlimb of this 307 anticline is formed by 10°SE-dipping Early Cretaceous strata while the forelimb is formed by 308 12°NW-dipping Early Eocene (Figures 4a and 5). Paleozoic strata of the forelimb are strongly 309 deformed by a NNE-trending SE-dipping fault zone (Figure 3). South of cross section A, 310 metamorphic and igneous rocks are thrust onto Paleozoic metasediments. Northward, the 311 mapping suggests that the thrust zone is unconformably overlain by Early Eocene strata 312 (Figure 3). This thrust fault may explain the high structural relief of the Amotape High in 313 comparison to the lower topography (~250 masl) of the Talara depocenter (Figure 5). 314

315 3.3 The Talara forearc depocenter

The Talara forearc depocenter develops between the Amotape and subsurface 316 Carpitas-Zorritos High (Figures 3 and 5). Its structure consists of a ~5-10°W-dipping 317 318 homocline of Eocene to Miocene strata bounded northwestward by a major NE-trending SEdipping listric normal faults system, the Carpitas-Trigal fault system, associated with 319 antithetic normal faults (e.g., Cabeza de Vaca fault; Figures 5 and 9) [Séranne, 1987]. Surface 320 data indicate that Early-Middle Eocene strata are in unconformable or in normal fault contact 321 with the Amotape basement rocks at the southeastern edge of the Talara depocenter (Figures 322 3, 4a,b and 5). 323

The interpretation of seismic profile BPZ23-16 shows the overall unconformity of the Early Eocene series on the Amotape basement (Figure 10). No Cretaceous-Paleocene strata in this part of the Talara depocenter are found. Field and subsurface data show evidence for rapid change in thickness in Eocene sediments associated with growth normal faulting. No major thrusts emerge into the Talara depocenter [*Quispe Alcalá*, 2010]. However, we found numerous kinematic indicators for thrusting occurring before and after normal faulting in the Early-Middle Eocene series (Figures 7b,c).

At depth, the interpretation of the seismic profile BPZ23-16 suggests that basement normal faults are associated with low-angle SE-dipping décollements (Figure 10). We interpret these décollements as NW-verging thrust slices that extend below the Amotape High. This suggests that the structure and uplift of the Amotape High and inner Talara depocenter could be controlled by basement thrust imbrications at depth. Erosional surface and suspected growth strata geometry (see 2.2.3) observed in western flank of the Amotape High may provide an Early Eocene-Oligocene record for basement shortening.

338 3.4 The Carpitas-Zorritos High

The coastal Carpitas-Zorritos High separates the Talara and Tumbes forearc 339 depocenters (Figure 1b). This structural high constitutes a major petroleum play where 340 numerous exploration wells reached metamorphic/granitic rocks of the Amotape basement 341 (Figures 3 and 5). Subsurface data indicate that this structural feature forms a relay system of 342 343 two basement culminations at shallow-depth level beneath relatively thinner Eocene-Miocene sedimentary cover (~500 m) in comparison to the forearc depocenters [Fernández et al., 344 2005]. The southeastern Carpitas High is separated from the northwestern Zorritos High by 345 the Tronco Mocho SE-dipping normal fault system (Figure 5; section A). Landward, the 346 Carpitas High is bounded by the Carpitas-Trigal fault system. Along section A, the 347 northwestern flank of the Carpitas High shows spectacular detachments, roll-overs and raft 348 structures in the Heath Formation [Vega, 2009] (Figure 11). These structures are interpreted 349 as gravitational instabilities on the seaward-dipping paleo-slope of the Carpitas High. 350

Whereas the Carpitas High basement is unconformably overlain by Early Eocene 351 strata of the Mogollon-Salinas Formation, the interpretation of seismic profile L1 (Figure 12) 352 and well data show that the Zorritos High basement (granite) is unconformably overlain by 353 Oligocene fluvial-deltaic sequences of the Plateritos and Mancora Formations. Subsurface 354 data also suggest that the Tronco Mocho normal faults are connected with the Amotape 355 basement. This fault system was probably active during the sedimentation of the Late 356 Oligocene-Early Miocene Heath Formation and somewhat sealed by the Early Miocene 357 Zorritos Formation (Figure 12). At depth, the interpretation of the seismic profile L1 also 358 shows evidence for small compressional reactivation of the Tronco Mocho fault system. Here, 359 we suspect that the footwalls of the normal faults are deformed by small NW-verging thrusts 360 propagating with short-cut trajectories and intercutaneous prism (Figure 12). Numerous Plio-361 Pleistocene perched marine terrace sequences (Tablazos) along the coastal area at more than 362 300 masl indicate recent uplift of the Carpitas-Zorritos High [DeVries, 1988; Séranne, 1987; 363 Pedoja et al., 2006; Darrioulat, 2011]. 364

365 3.5 The Tumbes Forearc depocenter

The offshore Tumbes depocenter develops ~50 km ahead of the coastline between the 366 Carpitas-Zorritos High and Banco Peru (Figure 1b). The synthetic seismic profiles of Figures 367 13 and 14 show that this depocenter depicts two stacked progradational sedimentary wedge 368 systems of Eocene to Holocene series up to 11 km-thick along section B. The lower wedge 369 consists of a seaward prograding wedge of Eocene-Early Oligocene series. In the western side 370 of the Carpitas and Zorritos highs, the subsurface data show the pinchout of the inferred Early 371 Eocene series onto a steep dip basement paleo-slope. Eocene series depict deep thrust-related 372 anticline structures unconformably overlain by Early Oligocene series of the Mancora 373 Formation (at the distance of ~60 km in Figure 13 and ~37 km in Figure 14). The upper 374 wedge is formed by Late Oligocene to Holocene series deformed by numerous Miocene to 375 present syn-depositional growth faults and rollovers. The upper wedge is gravitationally 376 detached seaward from the underlying wedge above Late Oligocene-Early Miocene ductile 377 shales of the Heath Formation as regionally observed in the field (Figure 11). The 378 décollement has a dip of about 12°. In the seaward side of the basin, the sliding of the upper 379 wedge is linked to compressional structures and mud diapirism related to the Heath Formation 380 [Fernández et al., 2005; Vega, 2009]. More seaward, the series of the Tumbes depocenter 381 pinch out onto the Banco Peru and are cut by the NNE-trending Banco Peru fault zone. 382

The Tumbes depocenter also shows NE-trending extension including NE- and SWdipping listric normal faults [*Fernández et al.*, 2005; *Auguy et al.*, 2017] (Figure 1b). Strikeslip behavior may have also occurred along the Banco Peru fault zone. This geodynamic change is interpreted as the Neogene(?) to present pull-apart basin evolution of the Tumbes depocenter as a result of the northern escape of the North Andean block [*Witt and Bourgois*, 2010].

389 3.6 The Banco Peru and frontal structures

The offshore structural architecture is dominated by the broad structural high of the 390 Banco Peru located between the Tumbes depocenter and the trench axis (Figure 1b). Along-391 strike, this structure extends from the onshore Talara depocenter to the Gulf of Guayaquil 392 [e.g., Collot et al., 2002; Auguy et al., 2017; Calvès et al., 2017] (Figure 1). The structural 393 interpretation of seismic profiles VMX09-23 and RIB93-01 of section B (Figure 13) suggests 394 395 that this major structure was generated by imbrication of three or more thrust sheets made of off-scrapped sediments (distal equivalents of the Eocene, Oligocene, and Miocene strata 396 observed onshore) including oceanic mafic bodies (intrusives and volcanic) [Shepherd and 397

Moberly, 1981; *Fernández et al.*, 2005]. It is covered by Oligocene to Plio-Pleistocene series
 strongly affected by normal faulting and gravitational sliding. The flat-topped geometry of the
 Banco Peru could be interpreted as a wave-cut platform [*Calvès et al.*, 2017].

The landward side of the Banco Peru imbricate is characterized by SE-dipping normal 401 402 to strike-slip faults of the Banco Peru fault zone. The faults branch onto a major ~20-25° SEdipping fault (Figures 13 and 14). The interpretation of the seismic profiles suggests that the 403 fault connects at depth onto the subduction plane rather than in the shallower ductile shales of 404 405 the Heath Formation. This structural configuration has been previously proposed for strikeslip forearc model [Noda and Miyakawa, 2017] and described in the Ecuador forearc [Collot 406 et al., 2004], Cascadia forearc [McNeill et al., 2000] and Naikai forearc [Tsuji et al., 2015], 407 and also suggested in the Central Peruvian forearc [Azalgara, 1993; Romero et al., 2013]. The 408 seaward side of the imbricate, the Trench-Slope depocenter, is characterized by seaward 409 gravitational instabilities and sediment mass wasting. Subsurface data indicate the top of the 410 oceanic plate and the basal décollement of the Banco Peru imbricate at about 8 kmbsl (Figure 411 13). Subsurface data also indicate that a large volume of sediment (~3 km-thick) is 412 underplated beneath the Banco Peru imbricate. Near the trench, tectonic slices are maybe 413 related to an active frontal prism of small size. These structural observations are similar to the 414 ones described more southward in the Paita region [Bourgois et al., 1989] and along the 415 southern Ecuadorian margin of the Guayaquil basin [Collot et al., 2002; Calahorrano, 2005; 416 Collot et al., 2011] (Figure 1a). 417

418 3.7 The subducting oceanic Nazca plate

The good seismic resolution at depth of seismic lines VMX09-23 and RIB93-01 of 419 section B (Figure 13) shows the geometry of subducting oceanic Nazca plate beneath the 420 forearc prism. The subducting plate dips approximately 6° southeastwards from the Trench-421 Slope depocenter to the Tumbes depocenter. Along-strike bathymetric data of the Nazca plate 422 were used to approximately evaluate the size and the position of the subducting ridges 423 424 beneath the forearc prism [Lonsdale, 2005]. The Alvarado 1 and 2, and Sarmiento ridges are 425 1-2 km-high and 20-40 km-wide asperities smoothed by oceanic sediments. We propose that these rides extend beneath the Trench-Slope depocenter, Banco Peru and Talara depocenter, 426 427 respectively (Figures 1b, 13 and 14). The subduction of the Sarmiento ridge might be associated with a Plio-Pleistocene coastal uplift [Séranne, 1987; Pedoja et al., 2006]. 428

429 4 Timing of deformation as revealed by apatite fission-track dating

430 4.1 Methodology and sampling

Apatite fission-track thermochronology allows to constrain the vertical motions of the compressional basins through time and the pre-deformational basin architecture in order to provide a reliable estimation of the eroded relative stratigraphic thicknesses [*e.g., Espurt et al.,* 2011; *Parra et al.,* 2012; *Sánchez et al.,* 2012; *Gautheron et al.,* 2013]. Apatite fissiontrack thermochronology uses the partial stability of defects produced by the fission of ²³⁸U, controlled by temperature [*Green et al.,* 1989]. Apatite fission-tracks record the cooling of rocks below ~110°C during their exhumation [*e.g., Gallagher et al.,* 1998].

Analyses were performed on nine rock samples from the Talara and Lancones
depocenters, and Amotape High (eight Cretaceous-Eocene sedimentary rocks and one Triassic
igneous rock) (see locations in Figure 15). Samples were analyzed using the laser ablation–
inductively coupled plasma–mass spectrometry method at Apatite to Zircon, Inc., laboratory
(see details of the method in *Hasebe et al.* [2004] and *Chew and Donelick* [2012]). Because
samples are mainly sedimentary rocks with multicompositional apatites (mean maximum

diameters of fission-track etch figures parallel to the c axis, Dpar), we used central ages 444 [Galbraith and Laslett, 1993]. To determine the last cooling event, we statistically 445 446 decomposed sample grain-age distributions into component ages (supporting information Figure S1) using the RadialPlotter software [Vermeesch, 2009]. In addition, inverse thermal 447 simulations were conducted using apatite fission-track ages, track lengths and kinetic 448 449 parameters in the HeFTy software, and geological constraints [Ketcham, 2005; see Parra et al., 2012 for more details] (Figure 16). Complete results are provided in Table 1. Age errors 450 451 are reported at 1σ .

452 4.2 Results

Apatite fission-track central ages range from 15.8 ± 0.6 to 52.5 ± 3.1 Ma, mean track 453 lengths from 12.2 ± 0.1 to 13 ± 0.1 µm, and mean Dpar from 1.9 to 2.4 µm (Table 1). Age 454 455 statistically decompositions (Figure S1) indicate that samples of the Talara depocenter (samples 1, 2, 3, 4, 5 and 9) have three components in the grain-age distribution: the age of 456 the old component is ~118 Ma, the ages of the middle component range from 63.1 to 50.5 Ma, 457 458 and the ages of the young component range from 38.8 to 28.8 Ma. Samples of the Amotape High and Lancones depocenter (samples 6, 7 and 8) show younger age component ranging 459 between 22.7 to 14.8 Ma. By comparing the central/young apatite fission-track ages with the 460 respective stratigraphic ages of the analyzed samples, we show that samples of the Talara 461 depocenter have fission-track ages older, close to or younger than their stratigraphic ages 462 (~52-38 Ma). Samples from the Amotape High and Lancones depocenter have younger 463 fission-track ages than their stratigraphic ages (~230-52 Ma). 464

Additionally, our apatite fission-track ages are younger than the ones (including apatite and zircon fission-track, and apatite (U-Th)/He ages) obtained along-strike in the Ecuadorian segment of the Amotape High and to the south in the Paita High [*Spiking et al.*, 2005; *Wipf*, 2006] (Figure 1a). These lateral units may have recorded older cooling onset between ~65 and 45 Ma or experienced a smaller burial (partial reset ages?) under Cenozoic series.

471 The dispersion in apatite fission-track ages requires thermal modeling to better constrain cooling and onset of exhumation. Samples of the Amotape High and Lancones 472 depocenter (samples 6, 7 and 8) and one sample of the Talara depocenter (sample 2) were 473 modeled using geological constraints, apatite fission-track results (ages, track lengths, Dpar 474 values), and present surface temperature of $20 \pm 5^{\circ}$ C (Figure 16). For each sample, the 475 thermal simulations suggest a Middle-Late Eocene reheating/burial after Late Cretaceous-476 477 Early Eocene deposition, followed by a Late Eocene-Oligocene (36–27 Ma) cooling/exhumation. The thermal simulation of sample 6 (Triassic Amotape granite) indicates 478 479 an initial Late Cretaceous-Early Eocene (~80-50 Ma) cooling. This initial event might be recorded by the major unconformity of Early Eocene strata of the Mogollon-Salinas 480 Formation on basement in the northwestern side of the Amotape High (Figures 4a,b and 5). 481 The Late Eocene-Oligocene cooling event is attested by major erosion and strong depositional 482 environment changes from marine to terrestrial conditions with sedimentation of the Mirador, 483 484 Plateritos and Mancora sequences in the Talara and Tumbes depocenters (Figures 4c-e). Finally, we believe that youngest fission-track ages (22.7-14.8 Ma) have recorded the cooling 485 of the samples through the ~110 °C isotherm (Figure 16). This Neogene cooling might be 486 recorded by the erosional surface occurring at the base of the Middle Miocene Cardalitos 487 sequences in the offshore Tumbes depocenter (Figures 2, 13 and 14) [Fernández et al., 2005]. 488

489 5 Crustal-scale geometry and evolution of the North Peruvian forearc system

490 5.1 Crustal-scale cross sections

To evaluate and discuss the control of the surface and deep processes on the structural 491 building of the North Peruvian forearc system throughout the Late Cretaceous-Cenozoic 492 493 period, field, subsurface, and present-day seismicity events data (M_w>5) from the "Instituto 494 Geofísico del Perú" catalog 2005-2013 (http://www.igp.gob.pe) were used to construct and interpret two ~200 km-long crustal-scale balanced cross sections from the Peru trench to the 495 volcanic arc (Figure 17). The frontal structure of cross section A has not been represented 496 497 because subsurface data are not available in this part of the margin. The section orientations are parallel to the present-day direction of tectonic transport [Nocquet et al., 2014; Chlieh et 498 al., 2014; Villegas-Lanza et al., 2016] and perpendicular to the trend of the structures (Figures 499 1b and 3). The cross sections have been constructed using the Move structural modeling 500 software on the basis of thrust/extensional tectonic concepts [Dahlstrom, 1969; Bover and 501 Elliott, 1982; Suppe, 1983; Suppe and Medwedeff, 1990; McClay, 1990; Shaw et al., 2005]. 502 The reconstruction of the subducting plate geometry supported by deep seismicity events 503 shows a landward increase in the dip of the subduction thrust fault. This reconstruction 504 provides constrain for the present geometry and crustal area of the overriding upper plate. 505

506 Crustal-scale cross sections of Figure 17 suggest that the structure of the northern Peruvian margin was dominated by an accretionary prism over the Nazca subducting plate. 507 The deep compressional features have been mostly hidden by thick Cenozoic sedimentary pile 508 and gravitational sliding, and synchronous or later extensional and strike-slip faulting 509 [Séranne, 1987; Witt and Bourgois, 2010]. North of the Talara city (Figure 1b), field cross 510 sections and well data suggested extensional tectonic and gravitational slidings interfering 511 with SE-verging thrusts [Séranne, 1987; Quispe Alcalá, 2010]. Our geometrical interpretation 512 based on seismic reflection profiles is, however, more consistent with NW-verging thrust 513 systems and seaward thrust propagation in the study area. Cross section construction suggests 514 515 that the structural culmination of the inner Amotape High might result in the imbrication of at least three northwest-verging basement thrust sheets. The Lancones depocenter was 516 transported northwestward and uplifted by the Amotape imbricate. Subsurface data and cross 517 section balancing suggest that the Carpitas High may be also interpreted as the imbrication of 518 three northwest-verging thrust sheets involving the basement rocks and inferred off-scrapped 519 sediments (see below). As pointed out in section 3.6, the offshore domains developed by 520 accretion of off-scrapped sediment (including oceanic mafic bodies) constituting the Banco 521 Peru imbricate and the frontal active prism. The present-day seismicity events throughout the 522 study area might suggest active basement faulting beneath the onshore domain (Figure 17). 523

The atypical accretionary style of the North Peruvian forearc system is similar to the ones described in Colombia and southern Chile forearc zones [e.g., *Laursen et al.*, 2002; *Melnick et al.*, 2006; *Lopéz et al.*, 2008; *Encinas et al.*, 2012] and might result from major trench sediment infill in the study area [*Collot et al.*, 2002]. Strike-slip component interfering with the dominant thrusting style can be associated with oblique subduction of the Nazca plate beneath the Northern Andes [*Villegas-Lanza et al.*, 2016; *Alvarado et al.*, 2016; *Noda and Miyakawa*, 2017].

531 5.2 Sequential restoration

532 Offshore forearc systems are classically composed of a distal trench basin, an outer 533 subduction wedge (frontal accretionary prism and structural high) overlapped by trench-slope 534 sediments, and an inner crustal wedge corresponding to the orogenic wedge/magmatic arc 535 overlapped by forearc sediments [see *Noda*, 2016 and references therein]. If this definition 536 matches with the structural architecture of the onshore Tumbes depocenter, we show that at 537 the scale of the margin, the structure of the North Peruvian forearc system results in the

accretion of successive forearc systems (Figure 17). To understand the temporal and spatial 538 variations and the origin of the tectonics mechanisms that controlled the growth of the prism 539 540 through the Late Cretaceous to Cenozoic, the regional cross section B across the North Peruvian forearc system was restored at five pre-deformational stages, which are illustrated in 541 Figure 18. The cross section has been sequentially restored using the Move fault parallel flow 542 and flexural slip algorithms according to the aforementioned data and apatite fission-track 543 results (i.e., paleoburial and exhumation history). Bed area and length are conserved during 544 545 consecutive deformation states. Because the prism shows major lateral and vertical variations in lithology and thickness of the sedimentary series the estimation of decompaction is 546 difficult. Nevertheless, cross section restoration without sediment decompaction shows 547 correct structural interpretation in such complex configuration [e.g., Nunns, 1991; Zhou et al., 548 2006]. In addition, we assume that the strike-slip motion along the Banco Peru fault zone is 549 small [Witt and Bourgois, 2005] and would not significantly affect the structural geometry but 550 might affect the shortening or extension amounts [e.g., Wallace, 2008]. Although the onshore 551 area was affected by post-Oligocene rotation [Mitouard et al., 1999] no clear field evidence of 552 strike-slip faulting over the Talara-Lancones area, is found [Laj et al., 1989]. Major strike-slip 553 faulting is described in the arc and more to the north [e.g., Witt et al., 2006; Riel et al., 2014; 554 Alvarado et al., 2016]. Finally, the sequential restoration respects paleo-bathymetries of the 555 556 sedimentary units [Fernández et al., 2005; Vega, 2009; Fildani et al., 2008] and paleo-sea levels [Haq et al., 1987]. 557

558 Hereafter, we describe the successive stages of deformation.

559

5.2.1 Late Cretaceous-Early Eocene stage (Figure 18a).

At this stage, the margin has been previously deformed during the Late Coniacian-560 Early Campanian interval and probably until the Eocene as response to initial construction of 561 the Andes [Jaillard et al., 1999; Hessler and Fildani, 2015]. The Cretaceous series of the 562 Lancones depocenter exhibit a wedge-shaped geometry thinning northwestward onto the 563 Amotape basement. This wedge was deformed by NW-verging thin- and thick-skinned 564 thrusts. The Amotape and Carpitas Highs can be interpreted as an 80 km-wide thrust sheet 565 made of continental basement including second order thrusts and normal faults. The 566 Amotape-Carpitas thrust system and the Lancones depocenter were uplifted and exposed 567 above the sea level in the Early Eocene. 568

The reconstruction suggests that the Lancones depocenter had been passively 569 transported northwestward as a thrust-top basin on the hanging-wall of the Amotape thrust 570 system during Late Cretaceous and Early Eocene. This result is consistent with 571 thermochronological studies suggesting that the Paita High and western Cordillera (lateral 572 prolongation of the Amotape High) may have experienced a large range of cooling onset 573 between ~65 and 45 Ma [e.g., Wipf, 2006]. Our reconstruction is also consistent with several 574 studies which show evidence for major shortening during Late Cretaceous-Early Eocene in 575 northern Peru [e.g., Noble et al., 1990; Naeser et al., 1991; Jaillard and Soler, 1996]. 576 According to our thermochronological and geological data, the crustal stacking and uplift in 577 the Amotape-Carpitas thrusts system has been sealed by Early Eocene strata. To the west, the 578 Carpitas High is subject to extension associated with landward dipping normal faults 579 (reactivation of inherited thrust faults?). Seaward, distal and thin Early Eocene series were 580 deposited along the seaward dipping trench-slope basin and in the trench axis. The restored 581 cross-section and crustal balancing suggest the underplating of a 5 km-high, 120 km-wide 582 tectonic slice under the Amotape-Carpitas continental thrust sheet, responsible for the uplift of 583 the Amotape-Carpitas thrust system and Lancones depocenter. The subduction of this inferred 584 deep tectonic slice might be interpreted as the southern prolongation of broad Cretaceous 585

oceanic terranes accreted to Colombia and Ecuador margins during Late Cretaceous-Eocene
period [*Lebras et al.*, 1987; *Jaillard et al.*, 1995, 1997; *Borrero et al.*, 2012].

588 5.2.2 Middle-Late Eocene stage (Figure 18b).

The restoration suggests that Middle-Late Eocene transgressive marine deposits of the 589 Talara, Verdun and Chira Formations are associated with major subsidence on the order of 4-590 591 5 km located more than 150 km away from the trench. The restoration argues in favor of a geodynamic model where reactivation of existing basement thrusts as normal faults and newly 592 formed normal faults mainly occur southeast of the Carpitas High. The reconstruction of a 593 594 thick Middle-Late Eocene sedimentary wedge is consistent with apatite fission-track reset ages and paleo-burial data in the inner Talara-Amotape-Lancones zone (see Figure 19 and 595 section 6.1. for discussion). The restoration confirms that the Lancones and Talara 596 597 depocenters were connected in agreement with the stratigraphic correlations in Late Eocene series infilling these depocenters [Valencia and Uyen, 2002]. Northwestward, the basement 598 culmination of the Carpitas High is overlain by a thin (~0.5 km) Eocene succession. We 599 600 model that the Carpitas High formed a seaward-verging thrust sheet overthrusting distal Eccene sediments previously deposited above the oceanic plate (trench-slope depocenter?). 601 More seaward, we infer that a frontal wedge was maybe active. The restoration suggests that 602 the deep tectonic slice of Cretaceous oceanic terranes was subducted to a mean depth of ~25 603 km without major internal shortening. Comparison of Early and Late Eocene states suggests 604 that ~24 km of slip has been accommodated by the Carpitas thrust sheet. The crustal 605 extension affecting the Carpitas thrust sheet to the southeast is estimated at 4.7 km minimum. 606 The Middle-Late Eocene episode of subsidence contemporaneous with upper plate crustal 607 extension in the inner part of the forearc system has been also described along the southern 608 Ecuadorian forearc zone [Jaillard et al., 1997]. Our restoration shows that subsidence and 609 crustal extension could have occurred simultaneously or just after underthrusting of the 610 inferred deep tectonic slice. The total amount of internal shortening is ~22 km. 611

5.2.3 Oligocene stage (Figure 18c).

Geological evidence, thermochronological data and thermal modeling suggest that 613 uplift of the Amotape High reactivated between 36 and 27 Ma (Figures 4 and 16). This is 614 correlated with stratigraphic and tectonic studies through the Ecuadorian margin and northern 615 Peruvian Andes, which indicate a strong compressional event in Late Eocene-Oligocene 616 [Noble et al., 1990; Naeser et al., 1991; Jaillard et al., 1995, 1997]. We propose that this 617 cooling episode associated with major paleogeographic modifications (from marine to fluvial-618 deltaic depositional environment) might result from renewed crustal stacking in the Amotape 619 thrust system. According to stratigraphic observations, the reconstruction includes that the 620 basement of the Carpitas thrust system was located above sea level. The steep dip of the 621 Carpitas paleo-slope suggests seaward tilting related to the growth of the Carpitas thrust 622 system. The restoration suggests that ~29 km of internal shortening were accommodated by 623 crustal slices and sediment underplating in the Amotape and Carpitas thrust systems. The 624 metamorphic and crystalline substratum of Amotape and upper Carpitas thrust sheets were 625 eroded during the Early Oligocene, whence it fed fluvial conglomerates made of pebbles of 626 basement quartzite and granite (i.e., Mirador, Plateritos, and Mancora Formations) into the 627 628 peripheral Talara and Tumbes depocenters. At this stage, the lower sedimentary sequences of the Tumbes depocenter form a prograding wedge (trench-slope depocenter?) transported 629 seaward above the newly formed Banco Peru thrust system. The restoration suggests that 630 thick (~3 km) Eocene-Oligocene sedimentary sequences that were accumulated onto the 631 oceanic crust are off-scrapped and accreted in the Banco Peru thrust system. 632

5.2.4 Late Oligocene-Early Miocene stage (Figure 18d).

634 In the Late Oligocene-Early Miocene stage, the thrusting decreased (less than ~6 km of internal shortening) and was associated with subsidence and the progradation of thick 635 (more than 8 km-thick) deltaic sequences of the Heath and Zorritos Formations. Continuous 636 637 crustal thickening of the Amotape High is related to cooling of the deepest samples through the ~110°C isotherm at ca. 15 Ma. The restoration suggests that the Carpitas thrust system 638 was progressively deactivated. Subsidence associated with extension occurred on both side of 639 640 the Carpitas High, contemporaneous with the sedimentation of Heath Formation shales. Seaward, sedimentary sequences are actively deformed by the Banco Peru thrust system. In 641 the Tumbes depocenter the sedimentary sequences describe a dissymmetric thrust-top 642 syncline on the hanging-wall of the Banco Peru thrust system. This syncline is deformed by 643 numerous gravitational raft tectonic structures and mud diapirism. The reconstruction 644 suggests that the high sedimentation rate during deposition of the Late Oligocene-Early 645 Miocene sequences onto the seaward-dipping inherited paleo-slope of the Carpitas High (and 646 to the north in the Zorritos High; Figure 14) controlled the seaward gravitational sliding in the 647 Tumbes depocenter. Similarly, the Banco Peru imbricate controlled gravitational sliding of 648 the Late Oligocene-Early Miocene series on its seaward flank. The Tumbes depocenter forms 649 an ideal trap for sediments at the rear of the active Banco Peru High. The restoration shows 650 that the formation of the Banco Peru normal fault zone (probably with a strike-slip 651 component) connected at depth onto the subduction fault might be likely due to the inversion 652 653 of an old thrust of the Banco Peru thrust system. This normal to strike-slip(?) fault zone accommodates high sediment loading in the axis of the Tumbes depocenter. Major 654 655 sedimentation in the trench axis promotes formation of a new frontal imbricate also associated 656 with gravitational instabilities.

5.2.5 Middle-Late Miocene stage (Figure 18e).

During the Middle-Late Miocene stage, the structures are onlapped by the 658 transgressive Cardalitos Formation followed by prograding deltaic series of the Tumbes 659 Formation. Onshore, the Cardalitos Formation filled incised valleys [Vega, 2009]. Offshore, 660 the series deposited above a submarine unconformity may be associated with turbiditic or 661 ocean currents. This erosional surface also coincides with the last Miocene uplift event (see 662 section 4.2). The restoration suggests that the internal shortening decreases (~2.6 km) while 663 the apparent normal slip (~4 km) in the Banco Peru fault zone and gravitational sliding remain 664 active. Seaward, we infer that the prism overthrusts distal Late Oligocene-Late Miocene 665 sediments accumulated in the trench axis onto the basal detachment of the Banco Peru thrust 666 system. 667

- 668
- 5.2.6 Pliocene-Present day stage (Figure 18f).

The Pliocene to present-day period was associated with the offshore sedimentation of 669 the Mal Pelo, La Cruz and recent deltaic sequences. The seaward progradation of these thick 670 deltaic series at the trench axis was subjected to major gravity-driven deformation above 671 Heath Formation shales weak level. Lateral extrusion of the North Andean block may be 672 responsible for strike-slip motion along the Banco Peru fault zone and NE-trending extension 673 in the Tumbes depocenter [*Witt and Bourgois*, 2010]. Although the present seismicity along 674 the margin indicates active crustal deformation, the restoration shows that the inner prism was 675 poorly deformed since the Pliocene. As revealed by offshore subsurface data, a large volume 676 of distal sediment (~3 km-thick) was accreted to the prism and underthrusted (~31 km of 677 displacement) beneath the Banco Peru imbricate during at least the Pliocene. We infer that the 678 recent coastal uplift and moderate active deformation beneath the onshore domain is 679

controlled by the subduction of the Sarmiento and Alvarado 1-2 ridges [*Macharé and Ortlieb*,
1994; *Pedoja et al.*, 2006; *Darrioulat*, 2011; *Villegas-Lanza et al.*, 2016]. Current small
sediment influx in the trench axis can be explained by the active uplift of the Banco Peru as a
result of sediment underplating and ridge subduction as well as by the opening of the
Guayaquil basin to the north [*Witt and Bourgois*, 2010]. The sediment trapping behind the
Banco Peru in the Tumbes depocenter might be enhanced by the recent NE-trending extension
and creation of accommodation space.

5.3 Shortening rate assessment

688 The minimum amount of horizontal shortening inferred for this sequentially restored section is ~92 km. We are aware of the fact that strike-slip motion in the Tumbes depocenter 689 and internal normal faulting may modify slightly this shortening value. The calculated 690 691 shortening rates during the Cenozoic are plotted in Figure 20 together with uplift episodes and convergence rates [Somoza and Ghidella, 2012]. The sequential restoration shows that major 692 shortening rates occurred between Middle Eocene-Early Oligocene (stages b and c; ~3 693 694 mm/yr) then between Pliocene to present (stages e and f; ~5 mm/yr). The Farallon break (~24 Ma) is followed by a major decrease of the shortening. Although we cannot provide a Late 695 Cretaceous restored state, we speculate shortening during the Paleocene-Early Eocene uplift 696 as the Eocene-Oligocene shortening itself coincides with forearc uplift and convergence rate 697 increase (Figure 20). This shortening increase is also more or less synchronous with magmatic 698 pulse in the continental arc [Schütte et al., 2010]. Post-Miocene to present shortening is 699 700 associated with forearc uplift through a convergence rate decrease.

701 6 Discussion

702 6.1 Paleo-thickness reconstruction and burial history

703 Apatite fission-track results indicate that post-Early Eocene sediment accumulation and burial differ in the study area. Figure 19 shows the detailed restoration of the Talara-704 Amotape-Lancones area along cross section B with projected apatite fission-track samples at 705 the end of Eocene. Assuming that the top of the Late Eocene series (Chira-Verdun 706 Formations) is slightly seaward-dipping ($\sim 2^{\circ}$), this pre-deformational basin architecture 707 indicates that the Middle-Late Eocene sedimentary pile reached more than 4.5 km in thickness 708 above the Amotape High and northwestern edge of the Lancones depocenter. This thick 709 710 paleo-sedimentary pile would have favored reset of apatite fission-track system of the Early Eocene and older rocks (samples 6, 7 and 8) below the ~110°C closure temperature. In the 711 Talara depocenter, the sedimentary fill would have been insufficient to totally reset the apatite 712 713 fission-track system of samples 1, 2, 3, 4, 5 and 9. These results suggest that the offsets along 714 the normal faults do not influenced apatite fission-track cooling age (i.e., hanging-wall exhumation) and that cooling was more controlled by thrusting. In addition, no evidence of 715 Cenozoic intrusions or volcanism, which could influence the thermal history of the samples, is 716 found in the study area. This reconstruction is consistent with present-day geothermal gradient 717 718 of ~20-21°C/km observed in onshore exploration wells (PERUPETRO S.A. data). In addition, 719 this thick paleo-sedimentary pile is consistent with high vitrinite reflectance values (0.9%-720 1%) measured in Cretaceous series of the Lancones depocenter [Valencia and Uyen, 2002].

In contrast to paleogeographic reconstructions of *Fildani et al.* [2008] and *Hessler and Fildani* [2015], our restoration shows that the Paleozoic basement of the Amotape High was totally covered by Middle-Late Eocene strata and no basement relief existed close to the study area. However, the presence of Amotape basement clasts into Middle and Late Eocene series as indicated by *Fildani et al.* [2008] and *Hessler and Fildani* [2015] may be also explained by longitudinal drainage from the north [*Carozzi and Palomino*, 1993] where Paleozoic
basement was exposed above sea level.

728 6.2 Forearc kinematics and subduction dynamics

729 Natural examples and analog models [e.g., Daly, 1989; Heuret et al., 2007; Regalla et al., 2013; Martinod et al., 2016] showed that forearc shortening and large-scale subsidence 730 can be influenced by the dynamics of plate convergence. In the northern Peruvian margin, the 731 overall increase in the convergence rate observed between the Nazca (Farallon) and South 732 American plates during Paleocene to Late Oligocene [Somoza and Ghidella, 2012] is 733 correlated with shortening rate increase in the forearc system. In detail, the Paleocene to Late 734 Oligocene plate convergence history is marked by two accelerations at ~56-43 Ma and ~32-24 735 Ma that are approximately correlated with uplift events in the inner forearc system (Figure 736 737 20). This suggests that convergence rate acceleration leads to increase the plate coupling along the subduction fault at the scale of the forearc system [Daly, 1989]. The Late 738 Cretaceous-Early Eocene event can be also correlated with the collision of oceanic terranes in 739 740 the Ecuadorian margin [Jaillard et al., 1995, 1997] and Colombian margin [Borrero et al., 2012]. The Latest Eocene to Oligocene-Miocene cooling event is associated with major 741 activity in the magmatic continental arc of northern Peru and southern Ecuador [Schütte et al., 742 2010]. According to our sequential restoration of the forearc system we believe that the 743 744 flexure of the slab is modified during convergence rate acceleration (Figures 18a,c and 20). Under this condition, the restoration shows that the upper part of the slab becomes shallower 745 while its deeper part becomes steeper as observed in analogs models of *Heuret et al.* [2007] 746 and Guillaume et al. [2009]. We propose that subsequent upper plate thrust stacking and 747 duplexing generate strong loading in the forearc system which in turn induce downward 748 flexure of the subducting oceanic plate. This explains the strong subsidence and sediment 749 trapping in the forearc system during Middle-Late Eocene and post-Oligocene periods 750 following convergence rate accelerations (Figures 18b,d, and 20). 751

Our proposed kinematic model shows that compressional features (thrust-related 752 structural highs) coexist with thin- and thick-skinned normal to strike-slip faults. The 753 direction of extension is parallels to the transport direction of the thrust system (except NE-754 trending extensional faults in the Tumbes depocenter related to the extrusion of the North 755 Andean block). Surface and subsurface data, and the restoration of the Tumbes depocenter 756 show that variation of basin slope (related to imbricate growth) associated with high 757 sedimentation rates play an important role for shallow gravity-driven thin-skinned 758 759 deformations [Mauduit and Brun, 1998]. However, other major faults located at the rear of the Amotape, Carpitas-Zorritos, and Banco Peru imbricates (Cuzco-Angolo, Carpitas-Trigal-760 Tronco Mocho, and Banco Peru fault zones, respectively), connect at depth onto crustal 761 detachments or onto the subduction fault. Downdip variations of frictional properties along 762 the subduction interface may be influenced by the morphology of the subducting plate, 763 764 lithology, fluid pressure and temperature changes [e.g., Zhao et al., 1986; Hyndman et al., 1995; Kastner et al., 1998; Ikari et al. 2009; Schurr et al., 2012; Takahashi et al. 2013; 765 Namiki et al., 2014]. The development of upper plate extensional faults and subsidence zones 766 as observed in the North Peruvian forearc system (Figure 18) may be also the consequence of 767 basal erosion of the upper plate along the subduction interface [Von Huene and Lallemand, 768 1990; Von Huene et al., 2004; Sage et al., 2006]. In context of high convergence rate as in 769 northern Peru, the trench sediments are less compacted and rapidly underplated under the 770 forearc system [Le Pichon et al., 1993; Lallemand et al., 1994]. Thus, the high pore-fluid 771 pressure along the subduction interface may contribute to decrease locally the plate coupling, 772 773 which in turn may favor the drag of upper plate material into the subduction channel, leading to upper plate normal faulting and subsidence [Von Huene et al., 2004]. 774

Onshore post-Oligocene rotations and inferred strike-slip component along the Banco 775 Peru fault zone might be associated with oblique subduction context of the Northern Andes 776 777 [Villegas-Lanza et al., 2016] but also with collision of broad indentors immediately north of the study area along the Ecuadorian margin (oceanic terranes and Carnegie ridge) and 778 northern escape of the North Andean block [e.g., Daly, 1989; Witt and Bourgois, 2010]. 779 780 Strike-slip motion in context of oblique subduction may be an alternation to create apparent crustal normal faulting in forearc system [Takano et al., 2013; Bourgois, 2013; Noda and 781 *Miyakawa*, 2017], which would be consistent with inferred strike-slip motions, at least, in the 782 Banco Peru fault zone. 783

784 The sequential restoration presented in this study does not reveal tectonic relationship between age variations of the subducting oceanic lithosphere [Sdrolias and Müller, 2006] and 785 the evolution of the North Peruvian forearc system. As well, whatever the subduction age of 786 the Inca Plateau (Early or Middle Miocene; Gutscher et al., 1999b; Skinner and Clayton, 787 2013) and its associated eastern Pliocene to present slab flattening beneath the arc [Espurt et 788 al., 2008], these processes seem to have no major impact on the structural architecture and 789 evolution of the North Peruvian forearc system. However, the subduction of the trench-790 oblique, parallel-upper plate structural trend Sarmiento and Alvarado ridges might be 791 792 associated with recent forearc uplift with perched marine terraces and Tablazos [Macharé and Ortlieb, 1994; Pedoja et al., 2006; Darrioulat, 2011] together with moderate active 793 deformation beneath the onshore domain [Villegas-Lanza et al., 2016] as observed in the 794 795 central Ecuador, central Peru and central Chile margins [e.g., Laursen et al., 2002; Saillard et al., 2011; Collot et al., 2017]. 796

797

6.3 Influence of sedimentation and forearc tectonic

Sedimentation may have also strong influence on geometry and fault dynamics of 798 forearc systems [e.g., Fuller et al., 2006; Simpson, 2010; Heuret et al., 2012]. Since the Early 799 Eocene, siliciclastic sediments eroded from the Northern Andes of Ecuador and Peru were 800 801 transported by longitudinal and transverse drainages and deltas in the forearc zone [Séranne, 1987; Carozzi and Palomino, 1993; Higley, 2004; Fildani et al., 2008; Quispe Alcalá, 2010]. 802 As described above, our sequential model shows that thick sedimentary piles of the Talara and 803 Tumbes depocenter are associated with deep seated normal to strike-slip faults. We suggest 804 that the high sedimentation amounts (up to 11 km-thick) increases the vertical stress in these 805 depocenters [Simpson, 2010]. In the case of the Talara-Lancones depocenter, basal drag may 806 have initiated normal (to strike-slip?) faulting along the Tronco Mocho, Carpitas-Trigal and 807 Cuzco-Angolo fault systems which have been controlled in a second time by large 808 sedimentation rates during Middle-Late Eocene and post-Early Oligocene. In the case of the 809 Tumbes depocenter, we propose that the Late Oligocene to present-day high sediment influx 810 was sufficient to influence the apparent normal slip of the Banco Peru fault. Thus, this 811 sedimentary load played a major role in the deformation of the Banco Peru, in probably 812 813 controlling its trenchward displacement. This behavior may reflect spatial variations of frictional properties along the subduction with low friction beneath the Banco Peru. This 814 interpretation is consistent with the present-day aseismic slip of the plate interface in northern 815 Peru [Bourgois, 2013; Villegas-Lanza et al., 2016] and any significant earthquake in this zone 816 [Bilek, 2010]. 817

818 6.4 Forearc/backarc system evolution and growth of the Northern Andes

Foreland systems record the large-scale interactions between tectonics, erosion and sedimentation [*e.g.*, *Jordan*, 1995; *DeCelles and Giles*, 1996; *Horton*, 1999]. Building of the Andean orogenic wedge since the Late Cretaceous led to large-scale orogenic loading control on adjacent Cenozoic foreland basins [*Iaffaldano et al.*, 2006; *Roddaz et al.*, 2010]. As

- suggested by *Jaillard et al.* [1997], we propose that the collision of oceanic terranes in the
- 824 Northern Andes accounts for additional deformations during Late Paleocene-Early Eocene.
- 825 The regional unconformity overlain by the Early Eocene Mogollon-Salinas Formation maybe
- interpreted as an unloading stage of the orogenic wedge and westward distribution of
 thrusting into the forearc zone. The Middle-Late Eocene inner subsidence and large sediment
- influx in the North Peruvian forearc system may be also controlled by internal crustal stacking
- and associated loading of the Andean orogenic wedge as revealed by thrust-induced
- exhumation at ca. 45 Ma in the Western Cordillera of Ecuador [*Spikings et al.*, 2010].
- 831 Ongoing Oligocene to Miocene orogenic building and magmatic arc activity [*Schütt et al.*,
- 832 2010] are associated with high subsidence rates and thrust-induced exhumation into the
- forearc system. Middle-Late Miocene final thrust-related exhumation in the northern Peruvian
 margin coincides with thrust tectonic loading of the Eastern Cordillera, shortening transfer
- into the Peruvian Subandean zone [*Espurt et al.*, 2011; *Eude et al.*, 2015], onset of the main
- phase of Andean Plateau uplift and associated flexural subsidence in the Amazonian foreland
- basin [*Roddaz et al.*, 2010]. Modern relief development and west-directed drainage system
- provide a major sediment influx and overfill of the North Peruvian forearc system. This
- induces additional loading in the forearc system, which favors forward thrust propagation
- 840 (Erdos et al., 2015).

841 7 Conclusions

842

The main conclusions of this study are summarized in the following five points.

843 (1) Surface and subsurface data and the construction of two ~200 km-long crustal844 scale balanced cross sections show that the structure of the North Peruvian forearc system is
845 dominated by an accretionary style through the Late Cretaceous to Cenozoic period with
846 northwestward propagation of thrust-related structural highs involving basement, oceanic
847 rocks and off-scrapped sediments. The thrust-related structural highs bound thick thrust-top
848 forearc depocenters deformed by crustal normal to strike-slip faults and thin-skinned
849 gravitational instabilities.

(2) Apatite fission-track data, thermal modeling and geological data from the inner
forearc system (Amotape High area) indicate two episodes of cooling/erosion, Late
Cretaceous(?)-Early Eocene (~80–50 Ma) and Latest Eocene-Early Oligocene (36–27 Ma) to
Middle Miocene, separated by a period of strong subsidence, burial and reheating during
Middle-Late Eocene. These two cooling events recorded basement thrust exhumation and
occurred approximately during periods of convergence rate acceleration.

(3) This study suggests that convergence rate acceleration leads to increase the plate 856 coupling at the scale of the forearc system. Although the sequential restoration provides 857 forearc shortening rate for only five periods, we show a correlation between uplift, shortening 858 and plate convergence velocity between Late Cretaceous and ~5 Ma. Late Cretaceous-Early 859 Oligocene shortening is accommodated by basement accretion of the Amotape and Carpitas 860 thrust systems underneath the Lancones and Talara forearc depocenters, respectively. The 861 growth of the frontal Banco Peru imbricate occurred during Oligocene-Miocene and 862 structurally contributes to strong sedimentary accumulation in the Tumbes forearc depocenter. 863 864 Post-Miocene to present-day uplift and frontal shortening in context of relatively lower convergence rate mostly result from the subduction of bathymetric asperities/ridges. 865

(4) The development of SE-facing crustal normal to strike-slip faults and large-scale
subsidence zones during overall forearc system accretion might be the consequence of slab
flexure, basal erosion along subduction plate interface, and/or strike-slip component in the

- 869 context of oblique subduction of the northern Peruvian margin. Strong sedimentation rate may
- 870 increase the apparent normal fault displacement and thrust propagation in the prism,
- 871 particularly in the case of the Tumbes forearc depocenter-Banco Peru system.
- (5) The North Peruvian forearc system has recorded the building of the NorthernAndes and its associated orogenic loading evolution over the Cenozoic.

874 Acknowledgments

- 875 This work was conducted thanks to the Institut de Recherche pour le Développement
- (IRD)–PERUPETRO S.A. research agreement. Financial support for field work and analysis
 came from IRD (UR 234), CEREGE (internal research grant: Characterization and
- quantification of the deformations in a complex compressional basin: the Tumbes-Talara
- forearc basin, North Peru), and the Institut Carnot ISIFoR (Research project: Structural
- modeling and petroleum simulations in complex zones: insight into the giant petroleum field
- of the Nord Peruvian forearc). Midland Valley Inc. is acknowledged for providing academic
- 882 license of Move for structural modeling. We acknowledge the associate editor Augusto
- 883 Rapalini, Agustin Cardona and an anonymous reviewer for the constructive comments which
- greatly helped us to improve our manuscript. Supporting data are included in supporting
- information or available by contacting the corresponding author (espurt@cerege.fr).

886

Sample name/ Structural unit	Long. (m)	Lat. (m)	Elev. (masl)	Strat. age			. ,		Р	σΡ	χ2	Q(χ2)	Pooled age (Ma)	Central age (Ma)	CP1 (Ma)	% grains in CP1	CP2 (Ma)	% grains in CP2	CP3 (Ma)	% grains in CP3	MTL (µm)	Stdev (µm)	Dpar (µm)
1/Talara	514 429	9 542 461	175	Middle Eoc ene	38	835	1.7 10-4	1.2 10-7	1.499	9.8E10-3	157.6	0	40.1(-3.0,3.2)	43.2±3.7	28.8±1.9	38	50.7±2.7	56	120±19	7	12.49±0.14(202)	1.95	2.32
2/Talara	510 910	9 541 031	111	Early Eoce ne	38	494	9.7 10-5	4.7 10-7	1.463	9.8E10-3	48.8	0.1	42.1(-3.9,4.3)	46.8±3.0	38.8±2.7	47	57.1±6.8	53	-	-	12.31±0.13(200)	1.8	2.44
3/Talara	512 239	9 542 139	135	Middle Eoc ene	40	553	1.1 10-4	5.3 10-7	1.4866	9.8E10-3	57.1	0	40.6(-3.7,3.9)	45.1±2.7	36.2±2.6	43	54.1±6.1	57	-	-	12.83±0.39(202)	5.46	2.26
4/Talara	5150.32	9 541 539	186	Middle Eoc ene	40	1142	1.8 10-4	7.4 10-7	1.478	9.8E10-3	118.8	0	52.4(-3.5,3.7)	52.5±3.1	36.7±2.5	35	63.1±2.4	65	-	-	12.45±0.12(201)	1.64	2.22
5/Talara	542 492	9 566 482	129	Early Eoce ne	34	438	7.2 10-5	3.1 10-7	1.4636	9.8E10-3	60.1	0	49.8(-4.8,5.3)	52.1±3.7	37±18	9	50.5±5.1	83	116±23	8	13.01±0.12(205)	1.66	2.41
6/Amotape	543 166	9 553 245	319	Triassic (gr anite)	40	1479	7.7 10-4	1,8 10-6	1.5377	9.8E10-3	69.7	0	15.8(-0.9,1.0)	15.8±0.6	-	-	-	-	-	-	12.19±0.15(209)	2.14	1.89
7/Lancones	558 190	9 553 866	230	Late Cretac eous	40	1437	6.8 10-4	1.6 10-6	1.469	9.8E10-3	108	0	17.2(-1.0,1.1)	17.5±0.7	14.8±0.7	67	22.7±1.2	33	-	-	12.86±0.11(181)	1.46	1.88
8/Amotape	526 492	9 542 910		ne			1.0 10-4	5.3 10-7	1.4799	9.8E10-3	101.2	0	27.1(-2.9,3.3)	29.7±2.9	20.9±2.2	57	45.7±4.5	43	-	-	12.58±0.15(163)	1.94	2.43
9/Talara	519 306	9 539 698	210	Early Eoce ne	36	161	2.6 10-5	1.5 10-7	1.4621	9.8E10-3	26.8	0.8	51.63(-7.7,9.0)	56.1±4.4	-	-	-	-	-	-	12.47±0.15(128)	1.75	2.44

Table 1. Apatite fission-track data using laser ablation-inductively coupled plasma-mass spectrometry method. Gr–number of counted grains;

888 Ns-sum of spontaneous tracks; ρ -area of spontaneous track counting with its error ($\sigma\rho$); P-corrected ²³⁸U/⁴³Ca isotopic ratio (10⁻³) with its error

(σP); ICPMS Zeta factor is 8.2727±0.1407; CP1-3–Component peak ages (1 to 3) from RadialPlotter [*Vermeesch*, 2009] (see supporting
 information Figure S1); MTL–Mean track length (number of tracks); Dpar–mean maximum diameter of fission-track etch figures parallel to the

as a visu Dooled ages are ± 0.5 % Cl confidence interval. Control and neals ages are $\pm 1\pi$. Coordinates are in LITM Zone 175

891 c-axis; Pooled ages are -+95 % Cl confidence interval; Central and peak ages are $\pm 1\sigma$; Coordinates are in UTM Zone 17S.

892 Figure 1. Geodynamic settings. (a): Physiographic map of the northern Peruvian-Ecuadorian Andes. The base map is produced using elevation data from NASA (National Aeronautics and 893 Space Administration) 30 m ASTER (Advanced Spaceborne Thermal Emission and 894 895 Reflection Radiometer) GDEM (Global Digital Elevation Model). Plate convergence vector and velocities (mm/yr) are from Gripp and Gordon [2002]. Mapping, vector and velocities 896 (mm/yr) of the continental slivers are from *Villegas-Lanza et al.* [2016]. GR: Grivalja ridge. 897 898 AR1-2: Alvarado ridges 1 and 2. SR: Sarmiento ridge. SB: Sechura basin. GB: Guayaquil basin. PH: Paita High. IH: Illescas High. WC: Western Cordillera. HD: Huancabamba 899 deflection (dashed white line). STF: Subandean thrust front. NAFB: Northern Andean 900 901 foreland basin. (b): Onshore-offshore structural map of the study area showing major forearc depocenters (FD) and structural highs. Locations of cross sections A and B, seismic profiles 902 and onshore wells (CORV40, DEL39, P. RED18) are shown. Red lines show faults. HF: 903 Huaypirá fault. EFZ: La Encanada fault zone. CAF: Cuzco-Angolo fault. CFZ: Carpitas fault 904 zone. TMFZ: Tronco Mocho fault zone. BPFZ: Banco Peru fault zone. Coordinate system is 905 UTM zone 17S. 906

- 907 Figure 2. Synthetic stratigraphy, lithology and chart of the Cretaceous to Cenozoic series
- across the North Peruvian forearc system [Jaillard et al., 1999; Pozo, 2002; Valencia and
- 909 Uyen, 2002; Fernández et al., 2005; Fildani et al., 2008; Vega, 2009; Hessler and Fildani;
- 910 2015]. Cretaceous-Cenozoic depocenters are separated by structural highs made of
- sedimentary, continental and oceanic materials. Major unconformities are shown. U1: Basal
- 912 Cretaceous unconformity 1. U2: Late Cretaceous unconformity. U3: Early Eocene
- 913 unconformity. U4: Late Eocene-Oligocene unconformity. U5: Middle Miocene unconformity.
- **Figure 3.** Geologic map of the onshore study area showing onshore cross sections A and B,
- seismic reflection profiles and wells. This map is based on new field mapping and published
 maps of INGEMMET and petroleum companies. FD: Forearc depocenter. CFZ: Carpitas fault
- 2017 zone. TF: Trigal fault. CVF: Cabeza de Vaca fault. TMFZ: Tronco Mocho fault zone. CAF:
- 918 Cuzco-Angolo fault. EFZ: La Encanada fault zone. Coordinate system is UTM zone 17S.
- **Figure 4.** Geological field observations illustrating two major unconformities (U3 and U4) in
- 920 the onshore domain. For locations, see Figures 1b, 3, 5 and 10. (a) Paleozoic metamorphic
- 921 rocks of the Amotape High unconformably covered by strata of the Early Eocene Mogollon-
- 922 Salinas Formation. (b) Pennsylvanian turbidites of the Chaleco de Paño Formation
- 923 unconformably covered by strata of the Early Eocene Mogollon-Salinas Formation
- 924 (southwestern edge of the Amotape High, High Talara River). (c) and (d) Subaerial erosional
- surface between basal marine Late Eocene Chira Formation and upper fluvial Latest Eocene-
- 926 Oligocene series (Mirador, Plateritos and Mancora Formations). (e) Growth strata geometry in
- 927 the Oligocene Plateritos sequences along the Bocapan River.
- **Figure 5.** Surface cross sections A and B across the onshore domain of the Talara and
- 229 Lancones forearc depocenters. For locations, see Figure 3. Locations of seismic profiles (L1,
- BPZ23-16 and PXII99-02) and wells are shown. Major unconformities (U1-5) are also
- 931 indicated. ZH: Zorritos High. CH: Carpitas High. FD: Forearc Depocenter. TMFZ: Tronco
- 932 Mocho fault zone. TF: Trigal fault. CAF: Cuzco-Angolo fault. EFZ: La Encanada fault zone.
- 933 CFZ: Carpitas fault zone. CVF: Cabeza de Vaca fault.
- **Figure 6.** Details of the NW-verging Jabonillos thrust fault zone through the Turonian
- 935 Encuentros Formation in the Lancones depocenter. For location, see Figure 3.

- **Figure 7.** Geological field observations illustrating the polyphased fault kinematics in the 936
- study area. For locations, see Figures 1b, 3 and 5. (a) Inversion and triangle zone in the Albian 937
- 938 Pananga Formation in the northwestern Lancones depocenter. (b) Extensional reactivation of
- a fault-bend fold in the Early Eocene Mogollon-Salinas Formation in the Talara depocenter 939
- (northern Bocapan River, cross section A). (c) Thrust propagating with short-cut trajectory 940 941 through normal fault in Middle Eocene Talara Formation in the Talara depocenter (northern
- Fernandez River). Numbers refer to fault sequence. 942
- Figure 8. Structural interpretation of seismic profile PXII99-02 in the center part of the 943 Lancones depocenter across the Gallinazos anticline. For location, see Figure 3. Faults are 944
- 945 indicated by thick red lines. Note that some thrust faults connect with the Amotape Paleozoic
- basement. These faults may correspond to inherited normal fault active during the Early 946 Cretaceous (e.g., Figure 7a). Shales of the Muerto Formation form a shallower thin-skin
- 947 décollement level. Unconformity U1 is shown. TWT: two-way time. 948
- 949 Figure 9. Extensional faulting in the Eocene series of the Talara forearc depocenter between the Carpitas and Cabeza de Vaca faults, cross section B. For locations, see Figures 3, 5 and 950
- 10). U4: Unconformity 4. 951
- Figure 10. Structural interpretation of depth-converted seismic profile BPZ23-16 calibrated 952
- with wells and surface data across the Talara forearc depocenter between the Amotape High 953
- to the southeast and the Carpitas High to the northwest (cross section B). For location, see 954
- 955 Figure 3. Faults are indicated by thick red lines. Eocene series are deformed by extensional
- faults. These faults branch at depth onto SE-dipping low-angle thrust faults within the 956
- Amotape Paleozoic basement. These thrust faults extend southeastward below the Amotape 957 High. Unconformities U3 and U4 are shown. Locations of exploration wells and oil plays are 958
- 959 also shown.
- 960 **Figure 11.** Geological field observations illustrating the gravitational instabilities in the shales of the Late Oligocene-Early Miocene Heath Formation, cross section A. (a): Bocapan River. 961 (b) Animas River. For location, see Figures 3 and 5. 962
- Figure 12. Structural interpretation of depth-converted seismic profile L1 across the Zorritos 963 High calibrated with wells and surface data, cross section A. For location, see Figure 3. Faults 964 are indicated by thick red lines. Note the extensional tectonic deforming Eocene-Early 965 Miocene series corresponding to the Tronco Mocho fault zone. The normal faults show small 966 inversion with short-cut geometries. Note also the unconformity U4 of the Oligocene 967 Plateritos/Mancora Formations above the Early Eocene series and Amotape basement. 968
- Unconformities U3 and U5 are also shown. See details in the text. 969
- 970 Figure 13. Structural interpretation of the offshore domain of cross section B using depthconverted seismic profiles AIP92-15, L2, VMX09-23 and RIB93-1 across the Tumbes forearc 971 depocenter (FD), Banco Peru and Trench-Slope Basin calibrated with the projected (pit.) 972 DEL39 well. For location, see Figure 1b. Small inversions and compressional structures are 973 suspected on the seaward side of the Carpitas High. Onshore structure along seismic line 974
- BPZ23-16 of Figure 10 is also shown. Faults are indicated by thick red lines. Unconformities 975
- U3-5 are shown. BPFZ: Banco Peru fault zone. See details in the text. 976
- 977 Figure 14. Structural interpretation of the offshore domain of cross section A using depth-
- 978 converted seismic profiles PC99-11, L3 and VMX09-01 across the Tumbes forearc
- 979 depocenter (FD) calibrated with the DEL39 well. Note that the COR18 and P.RED18 wells

- have been projected (pjt.). For location, see Figure 1b. Note the major compressional 980
- structures on the seaward side of the Zorritos High. Onshore structure along seismic Line 1 of 981 982 Figure 12 is also shown. Faults are indicated by thick red lines. Unconformities U3-5 are
- shown. BPFZ: Banco Peru fault zone. See details in the text.
- 983

Figure 15. Apatite fission-track data (sample location and number; central and component 984 peak ages in Ma; see Table 1) in the onshore study area (Talara, Amotape and Lancones 985 units). FD: Forearc depocenter. TMFZ: Tronco Mocho fault zone. CFZ: Carpitas fault zone. 986

TF: Trigal fault. CAF: Cuzco-Angolo fault. For legend of the sedimentary units, see Figure 3. 987

988 Figure 16. HeFTy inverse thermal modeling for samples 2, 6, 7 and 8 from the Talara, Amotape and Lancones units. The modeling together with geological data show time-989 temperature histories for two uplift episodes (Late Cretaceous(?)-Early Eocene and Late 990 Eocene-Oligocene) separated by a major subsidence and burial/reheating period during 991 992 Middle-Late Eocene. Light and dark grey fields represent acceptable and good model fits, 993 respectively. The blue line represents the weighted mean path of the model. FD: Forearc

994 depocenter.

Figure 17. Crustal-scale cross sections across the North Peruvian forearc system. For 995 location, see Figure 1b. FD: Forearc depocenter. Write circles correspond to Mw>5 seismic 996 events from the "Instituto Geofísico del Perú" catalog 2005-2013 (http://www.igp.gob.pe). 997 Seismic events are projected along 100 km-wide corridors centered on the cross sections. 998 999 Major normal fault systems are shown. Position of the apatite fission-track samples is also shown (small black circles). CAF: Cuzco-Angolo fault. EFZ: La Encanada fault zone. CFZ: 1000 Carpitas fault zone. TF: Trigal fault. TMFZ: Tronco Mocho fault zone. BPFZ: Banco Peru 1001 fault zone. SR: Sarmiento ridge. AR1-2: Alvarado ridges 1 and 2. 1002

Figure 18. Crustal-scale sequential restoration of the North Peruvian forearc system along 1003 cross section B. See Figure 1b for location and Figure 17 for legend of the sedimentary units. 1004 Note that major thrust sheets are labelled (1 to 10). Position of the apatite fission-track 1005 samples is also shown (small black circles). Vertical black arrows indicate downward flexure 1006 of the slab. LD: Lancones depocenter. AH: Amotape High. TD: Talara depocenter. TUD: 1007 Tumbes depocenter. BP: Banco Peru. CAF: Cuzco-Angolo fault. EFZ: La Encanada fault 1008 zone. CFZ: Carpitas fault zone. BPFZ: Banco Peru fault zone. SR: Sarmiento ridge. AR1-2: 1009 1010 Alvarado ridges 1 and 2. AFT: Apatite fission-track. See details in the text.

Figure 19. Restoration of the apatite fission-track samples at the end of the Middle-Late 1011 subsidence in the Amotape High (Figures 18b). See details in the text. White bars represent 1012 good model fits from the HeFTy inverse modeling of Figure 16. Dashed black line indicates 1013 the ~110°C temperature closure of the apatite fission-track system according to a ~20°C/km 1014 1015 geothermal gradient and $\sim 20^{\circ}$ C surface temperature near the bottom of the sea. The restoration is consistent with apatite fission-track and thermal modeling results: samples 6, 7 1016 1017 and 8 are reset whereas samples 1, 2, 3, 4, 5 and 9 are not or partially reset. Note the vertical 1018 exaggeration. FD: Forearc depocenter.

1019 Figure 20. Comparison between convergence rate of the Nazca (Farallon)-South American plate system [Somoza and Ghidella, 2012] and shortening rate in the North Peruvian forearc 1020 system calculated from the sequentially balanced cross section B in Figure 18. In detail, the 1021 increase of convergence rate at ~56-43 Ma and ~32-24 Ma is somewhat correlated with uplift 1022 events in the inner forearc system while the following subsidence periods fit with stable or 1023 decrease of plate convergence rate. Dashed grey lines shows mean convergence rate. (a-f): 1024

- 1025 Restoration stages of Figure 18. FB: Farallon breakup. IP: Inca Plateau subduction. CR:
- 1026 Carnegie ridge subduction. SR and AR: Subduction of the Sarmiento and Alvarado ridges.
- 1027 Cooling and reheating periods of the apatite fission-track (AFT) system and major uplift and
- 1028 subsidence (Subs.) periods are shown.

1029 **References**

- Alvarado, A., L. Audin, J. M. Nocquet, E. Jaillard, P. Mothes, P. Jarrín, M. Segovia, F.
 Rolandone, and D. Cisneros (2016), Partitioning of oblique convergence in the
 Northern Andes subduction zone: Migration history and the present-day boundary of
 the North Andean Sliver in Ecuador, Tectonics, 35, 1048–
- 1034 1065,doi:10.1002/2016TC004117.
- Azalgara, C. (1993), Structural evolution of the offshore forearc basins of Peru, including the
 Salaverry, Trujillo, Lima, west Pisco and east Pisco basins, PhD thesis, Rice
 University, Houston, Texas, UMI Bell & Howell Publishing, 300 North Zeeb Road.
 Ann Arbor, MI 48106-1346 USA, 178 p.
- Andamayo, K. (2008), Nuevo estilo estructural y probables sistemas petrolíferos de la cuenca
 Lancones, Tesis Ing. Geol., Universidad Nacional Mayor de San Marcos, 129 p.
- Antoine P.-O., G. Billet, R. Salas-Gismondi, J. Tejada-Lara, P. Baby, S. Brusset, and N.
 Espurt (2015), A new Carodnia Simpson, 1935 (Mammalia, Xenungulata) from the
 early Eocene of Northwestern Peru and a phylogeny of xenungulates at species level,
 Journal of Mammalian Evolution, 22, 129–140, doi: 10.1007/s10914-014-9278-1.
- Auguy, C., G. Calvès, Y. Calderon, and S. Brusset (2017), Seismic evidence of gas hydrates,
 multiple BSRs and fluid flow offshore Tumbes Basin, Peru, Marine Geophysical
 Research, 10, 339–339, doi: 10.1007/s11001-017-9319-2.
- Bailleul, J., C. Robin, F. Chanier, F. Guillocheau, B. Field, and J. Ferrière (2007), Turbidite
 systems in the inner forearc domain of the Hikurangi convergent margin (New
 Zealand): new constraints on the development of trench-slope basin, Journal of
 Sedimentary Research, 77, 263–283, doi: 10.2110/jsr.2007.028.
- Barnes, P. M., A. Nicol, and T. Harrison (2002), Late Cenozoic evolution and earthquake
 potential of an active listric thrust complex above the Hikurangi subduction zone, New
 Zealand, Geological Society of America Bulletin, 114, 1379–1405, doi: 10.1130/00167606.
- Benavente, C., S. Zerathe, L. Audin, S. R. Hall, X. Robert, F. Delgado, J. Carcaillet, and A. S.
 T. E. R. Team (2017), Active transpressional tectonics in the Andean forearc of southern Peru quantified by 10Be surface exposure dating of an active fault scarp, Tectonics, doi:10.1002/2017TC004523.
- Bilek, S. L. (2010), Invited review paper: Seismicity along the South American subduction
 zone: Review of large earthquakes, tsunamis, and subduction zone complexity,
 Tectonophysics, 495(2), 2–14, doi:10.1016/j.tecto.2009.02.037.
- Borrero, C., A. Pardo, C. M. Jaramillo, J. A. Osorio, A. Cardona, A. Flores, S. Echeverri, S.
 Rosero, J. García, and H. Castillo (2012), Tectonostratigraphy of the Cenozoic
 Tumaco forearc basin (Colombian Pacific) and its relationship with the northern
 Andes orogenic build up, Journal of South American Earth Sciences, 39, 75–92,
 doi:10.1016/j.jsames.2012.04.004.
- Bosworth, T. O. (1922), Geology of the Tertiary and Quaternary Periods in the Northwest
 Part of Peru, Macmillan and Company, London, UK, 434pp.

- Bourgois, J., G. Pautot, M. Sosson, and P. Huchon (1989), Campagne SEAPERC: étude de la déformation le long d'une marge convergente de type andin, Colloque Tour du Monde du Jean Charcot Paris. 2–3 Mars 1989, IFREMER-INSU-ORSTOM.
- Bourgois, J. (2013), A Review on Tectonic Record of Strain Buildup and Stress Release
 across the Andean Forearc along the Gulf of Guayaquil-Tumbes Basin (GGTB) near
 Ecuador-Peru Border, International Journal of Geosciences, 4, 618–635.
- Boyer, S. E., and D. Elliott (1982), The geometry of thrust systems, The American
 Association of Petroleum Geologists Bulletin, 66, 1196–1230.
- 1078 Calahorrano, A. (2005), Structure de la marge du Golfe de Guayaquil (Equateur) et propriété
 physique du chenal de subduction, à partir de données de sismique marine réflexion et
 réfraction, Université Paris VI, Paris. Ph.d. thesis, 227 p.
- 1081 Calvès, G., C. Auguy, L. de Lavaissière, S. Brusset, Y. Calderon, and P. Baby (2017), Fore1082 arc seafloor unconformities and geology: Insight from 3-D seismic geomorphology
 1083 analysis, Peru, Geochem. Geophys. Geosyst., 18, 3062–3077,
 1084 doi:10.1002/2017GC007036.
- Carlson, W. D., R. A. Donelick, and R. A. Ketcham (1999), Variability of apatite fission-track
 annealing kinetics: I. Experimental results, American Mineralogist, 84, 1213–1223.
- Carminati, E., S. Fabbi, and M. Santantonio (2014), Slab bending, syn-subduction normal
 faulting, and out-of-sequence thrusting in the Central Apennines, Tectonics, 33, 530–
 551, doi:10.1002/2013TC003386.
- Carozzi, A. V., and J. R. Palomino (1993), The Talara Forearc Basin, NW Peru: Depositional Models Of Oil-Producing Cenozoic Clastic Systems, Journal of Petroleum Geology, 16, 5–32. doi:10.1111/j.1747-5457.1993.tb00728.x
- 1093 Chanier, F., J. Ferrière, and J. Angelier (1999), Extensional deformation across an active
 1094 margin, relations with subsidence, uplift and rotations: the Hikurangi subduction, New
 1095 Zealand, Tectonics, 18, 862–876.
- Chew, D. M., and R. A. Donelick (2012), Combined apatite fission track and U-Pb dating by
 LA-ICP-MS and its application in apatite provenance analysis, Chapter 12, in
 Sylvester, P., ed., Quantitative Mineralogy and Microanalysis of Sediments and
 Sedimentary Rocks: Mineralogical Association of Canada Short Course 42, p. 219–
 247.
- Chlieh M., et al. (2014), Distribution of discrete seismic asperities and aseismic slip along the
 Ecuadorian megathrust, Earth and Planetary Science Letters, 400, 292–301.
- Clift, P. D., I. Pecher, N. Kukowski, and A. Hampel (2003), Tectonic erosion of the Peruvian
 forearc, Lima Basin, by subduction and Nazca Ridge collision, Tectonics, 22(3), 1023,
 doi:10.1029/2002TC001386.
- Clift, P. D., and P. Vannucchi (2004), Controls on tectonic accretion versus erosion in
 subduction zones: implications for the origin and recycling of the continental crust,
 Rev. Geophys., 42, RG20001, doi: 10.1029/2003RG000127.
- Collot, J.-Y., E. Sanclemente, J.-M. Nocquet, A. Leprêtre, A. Ribodetti, P. Jarrin, M. Chlieh,
 D. Graindorge, and P. Charvis (2017), Subducted oceanic relief locks the shallow
 megathrust in central Ecuador, J. Geophys. Res. Solid Earth, 122,
 doi:10.1002/2016JB013849.

- 1113 Collot, J.-Y., A. Ribodetti, W. Agudelo, and F. Sage (2011), The South Ecuador subduction
 1114 channel: Evidence for a dynamic mega-shear zone from 2D fine-scale seismic
 1115 reflection imaging and implications for material transfer, J. Geophys. Res., 116,
 1116 B11102, doi:10.1029/2011JB008429.
- 1117 Collot, J.-Y., F., Michaud, A., Alvarado, B., Marcaillou, M., Sosson, G., Ratzov, F., Migeon,
 1118 A., Calahorrano, and A., Pazmino (2009), Visión general de la morfología submarina
 119 del margen convergente de Ecuador–Sur de Colombia: implicacionese sobre la
 1120 transferencia de masa y la edad de la subducción de la Cordillera de Carnegie. In:
 1121 Collot, J.-Y., Sallares, V., Pazmino, N. (Eds.), Geología y Geofísica Marina y
 1122 Terrestre del Ecuador: Desde La Costa Continental Hasta Las Islas Galápagos.
 1123 CNDM/INOCAR/IRD, Guayaquil, pp. 47–74.
- Collot, J.-Y., B. Marcaillou, F. Sage, F. Michaud, W. Agudelo, P. Charvis, D. Graindorge,
 M.-A. Gutscher, and G. Spence (2004), Are rupture zone limits of great subduction
 earthquakes controlled by upper plate structures? Evidence from multichannel seismic
 reflection data acquired across the northern Ecuador–southwest Colombia margin,
 Journal of Geophysical Research, 109(B11103), doi: 10.1029/2004JB003060.
- Collot, J.-Y., P. Charvis, M.-A. Gutscher, and E. Operto (2002), Exploring the Ecuador Colombia active margin and inter-plate seismogenic zone, Eos (Transactions,
 American Geophysical Union), 83, 189–190, doi:10.1029/2002EO000120.
- Dahlstrom, C. D. A. (1969), Balanced cross sections, Canadian Journal of Earth Sciences, 6,
 743–757.
- Daly, M. C. (1989), Correlations between Nazca/Farallon plate kinematics and forearc basin
 evolution in Ecuador, Tectonics, 8, 769–790.
- 1136 Darrioulat, A. (2011), Marine terraces and neotectonics in Northern Peru, Master 2
 1137 Recherche, Sciences de la Terre et de l'Univers Spécialité Terre Solide, Université
 1138 Joseph Fourier 41p.
- Deniaud, Y., P. Baby, C. Basile, M. Ordoñez, G. Montenegro, and G. Mascle (1999),
 Ouverture et évolution tectono-sédimentaire du golfe de Guayaquil: Bassin d'avantarc néogène et quaternaire du sud des Andes équatoriennes, C. R. Acad. Sci. Ser. 2,
 328, 181 187.
- 1143 DeVries, T. J. (1988), The geology of late Cenozoic marine terraces (tablazos) in
 1144 northwestern Peru, Journal of South American Earth Sciences, 1 (2), 121–136.
- Dickinson, W. R. (1995), Forearc basins, in Busby, C.J., and Ingersoll, R.V., eds., Tectonics
 of Sedimentary Basins: Oxford, UK, Blackwell Science, 221–261.
- Dickinson, W. R., and D. R. Seely (1979), Structure and stratigraphy of forearc regions,
 AAPG Bull., 63(1), 2–31.
- Encinas, A., K. L. Finger, L. A. Buatois, and D. E. Peterson (2012), Major forearc subsidence
 and deep-marine Miocene sedimentation in the present Coastal Cordillera and
 Longitudinal Depression of south-central Chile (38°30'S–41°45'S), Geological Society
 of America Bulletin, 124, 1262–1277; doi: 10.1130/B30567.1.

Erdos, Z., R. S. Huismans, and P. van der Beek (2015), First-order control of syntectonic sedimentation on crustal-scale structure of mountain belts, Journal of geophysical research, 120, 5362–77, doi:10.1002/2014JB011408.

- Espurt, N., F. Funiciello, J. Martinod, B. Guillaume, V. Regard, C. Faccenna, and S. Brusset
 (2008), Flat subduction dynamics and deformation of the South American plate:
 Insights from analog modeling, Tectonics, 27, TC3011, doi:10.1029/2007TC002175.
- Espurt N., J. Barbarand, M. Roddaz, S. Brusset, P. Baby, M. Saillard, and W. Hermoza (2011)
 A scenario for Late Neogene Andean shortening transfer in the Camisea Subandean
 zone (Peru, 12°S): implications for growth of the northern Andean Plateau, Geological
 Society of America Bulletin, 123, 2050–2068, doi: 10.1130/B30165.1.
- Etris, E.L., N.J. Crabtree, and J. Dewar (2001), True depth conversion: more than a pretty
 picture. CSEG Rec. 26, 11-22.
- Eude, A., M. Roddaz, S. Brichau, S. Brusset, Y. Calderon, P. Baby, and J.-C. Soula (2015),
 Controls on timing of exhumation and deformation in the northern Peruvian eastern
 Andean wedge as inferred from low-temperature thermochronology and balanced
 cross section. Tectonics, 34, 715–730. doi: 10.1002/2014TC003641.
- Fernández, J., E. Martínez, Y. Calderón, W. Hermoza, and C. Galdos (2005), Tumbes and
 Talara basins hydrocarbon evaluation, Perupetro S.A., Basin Evaluations Group
 Exploration Department, 130 p, internal report available in website
 www.perupetro.com.pe.
- Fildani, A., A. M. Hessler, and S. A. Graham (2008), Trenchforearc interactions reflected in
 the sedimentary fill of Talara Basin, northwest Peru, Basin Research, 20(3), 305–331,
 doi: 10.1111 /j.1365-2117.2007.00346.x.
- Fildani, A., A. D. Hanson, Z. Chen, M. J. Moldowan, S. A. Graham, and P. R. Arriola (2005),
 Talara basin petroleum system: geochemical characteristics of oils and correlation
 with possible source rocks from NW Peru, Am. Assoc. Petrol. Geol. Bull., 89, 1519–
 1545, doi: 10.1306/06300504094.
- Frutos, J. (1981), Andean tectonics as a consequence of sea-floor spreading, Tectonophysics
 72, T21–T32.
- Fuller, C. W., S. D. Willett, and M. T. Brandon (2006), Formation of forearc basins and their
 influence on subduction zone earthquakes, Geology, 34, 65–68, doi:
 10.1130/G21828.1.
- Galbraith, R. F., and G. M. Laslett (1993), Statistical models for mixed fission track ages,
 Nuclear Tracks, 21, 459–470.
- Gallagher, K., R. Brown, and C. Johnson (1998), Fission track analysis and its applications to
 geological problems, Annual Review of Earth and Planetary Sciences, 26, 519–572,
 doi:10.1146/annurev.earth.26.1.519.
- 1190 Garreaud, R. D. (2009), The Andes climate and weather, Adv. Geosci., 22, 3–11.
- Gautheron C., N. Espurt, J. Barbarand, M. Roddaz, P. Baby, S. Brusset, L. Tassan-got, and E.
 Douville (2013), Direct dating of thick- and thin-skin thrusts in the Peruvian
 Subandean zone through apatite (U-Th)/He and fission track thermochronometry,
 Basin Research, 25, 1–17.
- Green, P. F., I. R. Duddy, G. M. Laslett, K. A. Hegarty, A. J. W. Gleadow, and J. F. Lovering (1989), Thermal annealing of fission tracks in apatite: Part 4. Quantitative modelling techniques and extension to geological timescales, Chemical Geology, 79, 155–182.
- Gripp, A. E., and R. G. Gordon (2002), Young tracks of hotspots and current plate velocities,
 Geophys. J. Int., 150, 321–361, doi:10.1046/j.1365-246X.2002.01627.x.

- Gutscher, M.-A., J. Malavieille, S. Lallemand, and J.-Y. Collot (1999a), Tectonic
 segmentation of the North Andean margin: impact of the Carnegie Ridge collision,
 Earth Planet.Sci. Lett., 168, 255–270.
- Gutscher, M.-A., J. L. Olivet, D. Aslanian, J. P. Eissen, and R. Maury (1999b), The "lost Inca
 Plateau": Cause of flat subduction beneath Peru?, Earth Planet. Sci. Lett., 171, 335–
 341, doi:10.1016/S0012-821X(99)00153-3.
- Gutscher, M.-A. (2002), Andean subduction styles and their effect on thermal structure and
 interplate coupling, J. South Am. Earth Sci., 15, 3–10, doi:10.1016/S08959811(02)00002-0.
- Hall, S. R., D. L. Farber, L. Audin, and R. C. Finkel, (2012), Recently active contractile
 deformation in the forearc of southern Peru, Earth and Planetary Science Letters, 337,
 85-92, doi:10.1016/j.epsl.2012.04.007.
- Haq, B. U., J. Hardenbol, and P. R. Vail (1987), Chronology of fluctuating sea levels since the
 Triassic, Science, 235, 1156–1167.
- Hasebe, N., J. Barbarand, K. Jarvis, A. Carter, and A. J. Hurford (2004), Apatite fission-track
 chronometry using laser ablation ICP-MS, Chemical Geology, 207, 135–145,
 doi:10.1016/j.chemgeo.2004.01.007.
- Hessler, A. M., and A. Fildani (2015), Andean forearc dynamics, as recorded by detrital
 zircon from the Eocene Talara Basin, northwest Peru, Journal of Sedimentary
 Research, 85, 6, 646–659, doi: 10.2110/jsr.2015.45.
- Heuret, A., C. P. Conrad, F. Funiciello, S. Lallemand, and L. Sandri (2012), Relation between
 subduction megathrust earthquakes, trench sediment thickness and upper plate strain,
 Geophys. Res. Lett., 39, L05304, doi:10.1029/2011GL050712.
- Heuret, A., F. Funiciello, C. Faccenna, and S. Lallemand (2007), Plate kinematics, slab shape
 and back-arc stress: A comparison between laboratory models and current subduction
 zones, Earth Planet. Sci. Lett., 256, 473–483, doi:10.1016/j.epsl.2007.02.004.
- Higley, D. K. (2004), The Talara Basin Province of Northwestern Peru: Cretaceous-Tertiary
 Total Petroleum System. USGS Bulletin 2206-A, 20 p.
- Hoffmann-Rothe, A., N. Kukowski, G. Dresen, H. Echtler, O. Oncken, J. Klotz, E. Scheuber,
 and A., Kellner (2006), Oblique Convergence along the Chilean Margin: Partitioning,
 Margin-Parallel Faulting and Force Interaction at the Plate Interface, in The Andes:
 Active Subduction Orogeny, edited by O. Oncken et al., Chapter 6, 121–142, Springer,
 Berlin.
- Horton, B. K. (1999), Erosional control on the geometry and kinematics of thrust belt
 development in the central Andes, Tectonics, 18, 1292–1304,
 doi:10.1029/1999TC900051.
- Hyndman, R. D., K. Wang, and M. Yamano (1995), Thermal constraints on the seismogenic
 portion of the southwestern Japan subduction thrust, Journal of Geophysical Research,
 100, 15,373–15,392, doi: 10.1029/95JB00153.
- Iaffaldano, G., H.-P. Bunge, and T. H. Dixon (2006), Feedback between mountain belt growth
 and plate convergence, Geology, 34, 893–896, doi:10.1130/G22661.1.
- Ikari, M. J., D. M. Saffer, and C. Marone (2009), Frictional and hydrologic properties of a
 major splay fault system, Nankai subduction zone, Geophys. Res. Lett., 36, L20313.
 doi:10.1029/2009GL040009

- Jaillard, E., G. Laubacher, P. Bengtson, A. V. Dhondt, and L. G. Bulot (1999), Stratigraphy
 and evolution of the Cretaceous forearc Celica-Lancones basin of southwestern
 Ecuador, Journal of South American Earth Sciences, 12, 51–68.
- Jaillard, E., S. Benitez, and G. Mascle (1997), Les déformations paléogènes de la zone
 d'avant-arc sud-équatorienne en relation avec l'évolution géodynamique, Bulletin de
 la Société Géologique de France, 168, 403–412.
- Jaillard, E., and P. Soler (1996), Cretaceous to early Paleogene tectonic evolution of the
 northern Central Andes (0-18°S) and its relations to geodynamics, Tectonophysics,
 259, 41–53.
- Jaillard, E., M. Ordoñez, S. Benitez, G. Berrones, N. Jiménez, G. Montenegro, and I.
 Zambrano (1995), Basin development in an accretionary, oceanic-floored fore-arc
 setting: southern coastal Ecuador during Late Cretaceous–Late Eocene time, in A. J.
 Tankard, R. Suarez S., and H. J. Welsink, Petroleum Basins of South America,
 American Association of Petroleum Geologists Memoir, 62, 615–631.
- Jaillard, E., P. Soler, G. Carlier, and T. Mourier (1990), Geodynamic evolution of the northern
 and central Andes during early to middle Mesozoic times: A Tethyan model, Journal
 of Geological Society of London, 147, 1009–1022.
- Kastner, M., Y. Zheng, T. Laier, W. Jenkins, and T. Ito (1998), Geochemistry of fluids and
 flow regime in the decollement zone at the northern Barbados Ridge: Ocean Drilling
 Program, Scientific results, 156, 311–319.
- Ketcham, R. A. (2005), Forward and inverse modeling of low-temperature
 thermochronometry data, in Reiners, P.W., and Ehlers, T.A., eds., Lowtemperature
 thermochronology: Techniques, interpretations, and applications, Mineralogical
 Society of America Reviews in Mineralogy and Geochemistry, 58, 275–314.
- Laj, C., P., Mitouard, P., Roperch, C., Kissel, T., Mourier, and F., Mégard (1989),
 Paleomagnetic Rotations in the Coastal Areas of Ecuador and Northern Peru. In:
 Kissel C., Laj C. (eds) Paleomagnetic Rotations and Continental Deformation. NATO
 ASI Series (C: Mathematical and Physical Sciences), Springer, Dordrecht, 254, 489–
 511, doi: 10.1007/978-94-009-0869-7_29.
- Lallemand, S. E., P. Schnürle, and J. Malavieille (1994), Coulomb theory applied to
 accretionary and nonaccretionary wedges: Possible causes for tectonic erosion and/or
 frontal accretion, Journal of Geophysical Research, 99, B6, 12,033–12,055, doi:
 10.1029/94JB00124.
- Laursen, J., D. W. Scholl, and R. Von Huene (2002), Neotectonic deformation of the central
 Chile margin: Deepwater forearc basin formation in response to hot spot ridge and
 seamount subduction, Tectonics, 21(5), 1038, doi:10.1029/2001TC901023.
- Lebras, M., F. Mégard, C. Dupuy, and J. Dostal (1987), Geochemistry and tectonic setting of pre-collision Cretaceous and Paleogene volcanic rocks of Ecuador, Geological Society of America Bulletin, 99, 569–578.
- Le Pichon, X., P. Henry, and S. Lallemant (1993), Accretion and erosion in subduction zones:
 The role of fluids, Annual Review of Earth and Planetary Sciences, 21, 1, 307–331,
 doi: 10.1146 /annurev.ea.21.050193.001515
- Lonsdale, P. (2005), Creation of the Cocos and Nazca plates by fission of the Farallon plate,
 Tectonophysics, 404, 237–264.

- Lonsdale, P., and K. D. Klitgord (1978), Structure and tectonic history of the eastern Panama
 Basin, Geol. Soc. Am. Bull., 89, 981–999, doi:10.1130/00167606(1978)89<981:SATHOT>2.0.CO;2.
- López, E., Collot, J.-Y., and M. Sosson (2008), Sedimentary constraints on the tectonic
 evolution of the paired Tumaco–Borbón and Manglares forearc basins (southern
 Colombia-northern Ecuador) during the Late Cenozoic, 7th International Symposium
 on Andean Geodynamics (ISAG 2008, Nice), Extended Abstracts, 292–294.
- Macharé, J., and L., Ortlieb (1994), Morfoestratigrafia de los Tablazos del Noroeste peruano:
 neotectonica y fluctuaciones del nivel del mar, Resumenes Extendidos del VIII
 Congreso Peruano, 238–241.
- Mannu, U., K. Ueda, S. D. Willett, T. V. Gerya, and M. Strasser (2017), Stratigraphic
 signatures of forearc basin formation mechanisms, Geochem. Geophys. Geosyst., 18, doi:10.1002/2017GC006810.
- Marrett, R., and M. R. Strecker (2000), Response of intracontinental deformation in the
 central Andes to late Cenozoic reorganization of South American plate motions,
 Tectonics, 19, 452–467, doi:10.1029/1999TC001102.
- Martinod, J., V. Regard, Y. Letourmy, H. Henry, R. Hassani, S. Baratchart, and S. Carretier
 (2016), How do subduction processes contribute to forearc Andean uplift? Insights
 from numerical models, Journal of Geodynamics, 96, 6–18.
- Martinod, J., L. Husson, P. Roperch, B. Guillaume, and N. Espurt (2010), Horizontal sub duction zones, convergence velocity and the building of the Andes, Earth Planet.Sci.
 Lett., 299, 299–309.
- Mauduit, T., and J. P. Brun (1998), Growth fault/rollover systems: Birth, growth, and decay,
 J. Geophys. Res., 103, 18,119–18,136, doi:10.1029/97JB02484.
- McClay, K.R. (1990), Extensional fault systems in sedimentary basins: a review of analogue
 model studies, Marine and Petroleum Geology, 7, 206–233.
- Mc Neill, L. C., C. Goldfinger, L. D. Kulm, and R. S. Yeats (2000), Tectonics of the Neogene
 Cascadia forearc basin: Investigations of a deformed late Miocene unconformity,
 Geological Society of America Bulletin, 112, 1209–1224.
- Melnick, D., B. Bookhagen, H. P. Echtler, and M. R. Strecker (2006), Coastal deformation
 and great subduction earthquakes, Isla Santa María, Chile (37°S), Geological Society
 of America Bulletin, 118, 1463–1480; doi: 10.1130/B25865.1.
- Michaud, F, C. Witt, and J.-Y. Royer (2009), Influence of the subduction of the Carnegie
 volcanic ridge on Ecuadorian geology: Reality and fiction, in Kay, S. M., Ramos, V.
 A., and Dickinson, W. R., eds., Backbone of the Americas: Shallow Subduction,
 Plateau Uplift, and Ridge and Terrane Collision, Geological Society of America
 Memoir, 204, 217–228, doi: 10.1130/2009.1204(10).
- Mitouard, P., C. Kissel, and C. Laj (1990), Post-Oligocene rotations in southern Ecuador and
 northern Peru and the formation of the Huancabamba Deflection in the Andean
 Cordillera, Earth Planet. Sci. Lett., 98, 329–339.

Moberly, R., G. L. Shepherd, and W. T. Coulbourn (1982), Forearc and other basins, continental margin of northern and southern Peru and adjacent Ecuador and Chile, Geological Society, London, Special Publications, 10, 171–189, doi:10.1144/GSL.SP.1982.010.01.11.

- Moore, G. F., B. B. Boston, M. Strasser, M. B. Underwood, and R. A. Ratliff (2015),
 Evolution of tectono-sedimentary systems in the Kumano Basin, Nankai Trough
 forearc, Marine and Petroleum Geology, 67, 604–616.
- Mora-Bohórquez, J. A., M. Ibánez-Mejia, O. Oncken, M. de Freitas, V. Vélez, A. Mesa, L.
 Serna (2017), Structure and age of the Lower Magdalena Valley basin basement,
 northern Colombia: New reflection-seismic and U-Pb-Hf insights into the termination
 of the central Andes against the Caribbean basin, Journal of South American Earth
 Sciences, 74, 1–26, doi:10.1016/j.jsames.2017.01.001
- Mourier, T., C. Laj, F. Mégard, P. Roperch, P. Mitouard, and A. F. Medrano (1988), An
 accreted continental terrane in northwestern Peru, Earth and Planetary Science Letters,
 88(1–2), 182–192, doi: 10.1016/0012-821X (88)90056 -8.
- Mukti, M. M., S. C. Singh, I. Deighton, N. D. Hananto, R. Moeremans, and H. Permana
 (2012), Structural evolution of backthrusting in the Mentawai Fault Zone, offshore
 Sumatran forearc, Geochem. Geophys. Geosyst., 13, Q12006,
 doi:10.1029/2012GC004199.
- Naeser, C. W., J.-Y. Crochet, E. Jaillard, G. Laubacher, T. Mourier, and B. Sigé (1991),
 Tertiary fission-track ages from the Bagua syncline (northern Peru): Stratigraphic and
 tectonic implications, Journal of South American Earth Sciences, 4(1/2), 61–71.
- Namiki, Y., A. Tsutsumi, K. Ujiie, and J. Kameda (2014), Frictional properties of sediments
 entering the Costa Rica subduction zone offshore the Osa Peninsula: implications for
 fault slip in shallow subduction zones, Earth, Planets and Space, 66, 72, doi:
 10.1186/1880-5981-66-72.
- Noble, D. C., E. H. McKee, T. Mourier, and F. Mégard (1990), Cenozoic stratigraphy,
 magmatic activity, compressive deformation, and uplift in northern Peru, Bulletin of
 the Geological Society of America, 102 (8), 1105–1113.
- Nocquet, J.-M., et al. (2014), Motion of continental slivers and creeping subduction in the
 northern Andes, Nat. Geosci., 7, 287–291, doi:10.1038/NGEO2099.
- Noda, A., and A. Miyakawa (2017), Deposition and Deformation of Modern AccretionaryType Forearc Basins: Linking Basin Formation and Accretionary Wedge Growth,
 Evolutionary Models of Convergent Margins Origin of Their Diversity, Dr. Yasuto
 Itoh (Ed.), InTech, doi: 10.5772/67559.
- Noda, A. (2016), Forearc basins: Types, geometries, and relationships to subduction zone
 dynamics, GSA Bulletin, 128(5/6), 879–895; doi: 10.1130/B31345.1.
- Nunns, A. (1991), Structural restoration of seismic and geologic sections in extensional
 regimes, The American Association of Petroleum Geologists Bulletin, 75, 278–297.
- Parra, M., A. Mora, C. Lopez, L. E. Rojas, and B. K. Horton (2012), Detecting earliest
 shortening and deformation advance in thrust belt hinterlands: Example from the
 Colombian Andes, Geology, 40, 175–178, doi:10.1130/G32519.1.
- Pecora, L., E. Jaillard, and H. Lapierre (1999), Accrétion paléogène et décrochement dextre
 d'un terrain océanique dans le Nord du Pérou, Comptes Rendus de l'Académie des
 Sciences Series IIA Earth and Planetary Science, 329, 389–396.
- Pedoja, K., L. Ortlieb, J. F. Dumont, M. Lamothe, B. Ghaleb, M. Auclair, and B. Labrousse
 (2006), Quaternary coastal uplift along the Talara Arc (Ecuador, northern Peru) from
 new marine terrace data, Marine Geology, 228, 73–91.

- Pozo, G. (2002), Bioestratigrafia de alta resolucion y su aplicación en la identificacion de secuencias cronoestratigraficas de tercer orden en el Paleogeno del lote X–Cuenca
 Talara Peru, XI Sociedad Geologica del Peru, Congreso Peruano de Geologia, 12, 2002.
- Quispe Alcalá, D. R. (2010), Evaluación geológica de la formación Mogollón en el
 yacimiento Leones, cuenca Talara-Perú, Tesis Ing. Geol., Facultad de Ingeniería
 Geológica Minera y Metalurgica, Lima, 87 p.
- Ramos, V. A. (2009), Anatomy and global context of the Andes: Main geologic features and
 the Andean orogenic cycle, in Kay, S.M., Ramos, V.A., and Dickinson, W.R., eds.,
 Backbone of the Americas: Shallow Subduction, Plateau Uplift, and Ridge and Terrain
 Collision, Geological Society of America Memoir, 204, 31–65, doi: 10.1130/2009
 1204 (02).
- Regalla, C., D. M. Fisher, E. Kirby, and K. P. Furlong (2013), Relationship between outer
 forearc subsidence and plate boundary kinematics along the Northeast Japan
 convergent margin, Geochem. Geophys. Geosyst., 14, 5227–5243,
 doi:10.1002/2013GC005008.
- Riel, N., J.-E. Martelat, S. Guillot, E. Jaillard, P. Monié, J. Yuquilema, G. Duclaux, and J.
 Mercier (2014), Fore arc tectonothermal evolution of the El Oro metamorphic
 province (Ecuador) during the Mesozoic, Tectonics, 33, doi:10.1002/2014TC003618.
- Roddaz, M., W. Hermoza, A. Mora, P. Baby, M. Parra, F. Christophoul, S. Brusset, and N.
 Espurt (2010), Cenozoic sedimentary evolution of the Amazonian foreland basin
 system, in Hoorn, C., and Wesselingh, F.P., eds., Amazonia, Landscape and Species
 Evolution: Blackwell Publishing, 61–88.
- Royden, L. H. (1993), Evolution of retreating subduction boundaries formed during
 continental collision, Tectonics, 12, 629–638, doi: 10.1029/92TC02641.
- Romero, D., K. Valencia, P. Alarcón, D. Peña, and V. A. Ramos (2013), The offshore
 basement of Perú: Evidence for different igneous and metamorphic domains in the
 forearc, Journal of South American Earth Sciences, 42, 47–60.
- Sage, F., J.-Y. Collot, and C. R. Ranero (2006), Interplate patchiness and subduction- erosion
 mechanisms: evidence from depth-migrated seismic images at the Central Ecuador
 convergent margin, Geology, 34, 997–1000.
- Saillard, M., L. Audin, B. Rousset, J.-P. Avouac, M. Chlieh, S. R. Hall, L. Husson, and D. L.
 Farber (2017), From the seismic cycle to long-term deformation: linking seismic
 coupling and Quaternary coastal geomorphology along the Andean megathrust,
 Tectonics, 36, 241–256, doi:10.1002/2016TC004156.
- Saillard, M., S. R. Hall, L. Audin, D. L. Farber, V. Regard, and G. Hérail (2011), Andean
 coastal uplift and active tectonics in southern Peru: 10Be surface exposure dating of
 differentially uplifted marine terrace sequences (San Juan de Marcona, ~15.4°S),
 Geomorphology, 128(3), 178–190, doi:10.1016/j.geomorph.2011.01.004.
- Salomons, W, H. H. Kremer, and R. K. Turner (2005), The catchment to coast continuum. In:
 Coastal fluxes in the Anthropocene. Global Change, IGBP Series. Springer Verlag,
 Berlin, 145–198.
- Sánchez, J., B. K. Horton, E. Tesón, A. Mora, R. A. Ketcham, and D. F. Stockli (2012),
 Kinematic evolution of Andean fold-thrust structures along the boundary between the

1420 1421	Eastern Cordillera and Middle Magdalena Valley basin, Colombia, Tectonics, 31, TC3008, doi:10.1029/2011TC003089.
1422 1423 1424 1425	 Sánchez, J., O. Palacios, T. Feininger, V. Carlotto, and L. Quispesivana (2006) Puesta en evidencia de granitoides triasicos en los Amotapes-Tahuin: Deflexion de Huancabamba. XIII Congreso Peruano de Geologia, Resumenes Extendidos, Sociedad Geologica del Peru, 312–315. (Extended Abstract, non reviewed, in Spanish).
1426	Saura, E., J. Vergés, D. Brown, P. Lukito, S. Soriano, S. Torrescusa, R. Garcia, J. R. Sanchez,
1427	C. Sosa, and R. Tenreyro (2008), Structural and tectonic evolution of western Cuba
1428	fold and thrust belt, Tectonics, 27, TC4002, doi:10.1029/2007TC002237.
1429 1430 1431 1432	 Schurr, B., G. Asch, M. Rosenau, R. Wang, O. Oncken, S. Barrientos, P. Salazar, and J. P. Vilotte (2012), The 2007 M7.7 Tocopilla northern Chile earthquake sequence: Implications for along-strike and downdip rupture segmentation and megathrust frictional behavior, J. Geophys. Res., 117, B05305, doi:10.1029/2011JB009030.
1433	Schütte, P., M. Chiaradia, and B. Beate (2010), Geodynamic controls on Tertiary arc
1434	magmatism in Ecuador: Constraints from U–Pb zircon geochronology of Oligocene–
1435	Miocene intrusions and regional age distribution trends, Tectonophysics, 489, 159–
1436	176.
1437	Sdrolias, M., and R. D. Müller (2006), Controls on back-arc basin formation, Geochem.
1438	Geophys. Geosyst., 7, Q04016, doi:10.1029/2005GC001090.
1439 1440	Séranne, M. (1987), Evolution tectono-sédimentaire du bassin de Talara (nord-ouest du Pérou), Bull. Inst. Fr. Et. And., XVI, 3-4, 103–125.
1441	Shaw, J., C. Connors, and J. Suppe (2005), Seismic interpretation of contractional fault-
1442	related folds: An American Association of Petroleum Geologists Seismic Atlas: Tulsa,
1443	Oklahoma, American Association of Petroleum Geologists, Studies in Geology, 53,
1444	156 p.
1445 1446	Shepherd, G. L., and R. Moberly (1981), Coastal structure of the continental margin, NW Peru and SW Ecuador, Geol. Soc. Am. Mem., 154, 351–391
1447	Shiki, T., and Y. Misawa (1982), Forearc geologic structure of the Japanese Islands. Trench-
1448	Forearc Geology: Sedimentation and Tectonics on Modern and Ancient Active Plate
1449	Margins, K. Leggett ed., Geological Society Special Publication, London, 10, 63–73.
1450	Simpson, D. G. H. (2010), Formation of accretionary prisms infl uenced by sediment
1451	subduction and supplied by sediments from adjacent continents, Geology, 38, 131–
1452	134; doi: 10.1130/G30461.1
1453	Skinner, S. M., and R. W. Clayton (2013), The lack of correlation between flat slabs and
1454	bathymetric impactors in South America, Earth and Planetary Science Letters, 371–
1455	372, 1–5.
1456	Somoza, R., and M. E., Ghidella (2012), Late Cretaceous to recent plate motions in western
1457	South America revisited, Earth and Planetary Science Letters, 331, 152–163.
1458	Spikings, R., M. J. Reitsma, F. Boekhout, A. Mišković, A.Ulianov, M. Chiaradia, A. Gerdes,
1459	and U. Schaltegger (2016), Characterisation of Triassic rifting in Peru and
1460	implications for the early disassembly of western Pangaea, Gondwana Research, 35,
1461	124–143.
1462	Spikings, R. A., P. V. Crowhurst, W. Winkler, and D. Villagomez (2010), Syn- and post-
1463	accretionary cooling history of the Ecuadorian Andes constrained by their in-situ and

detrital thermochronometric record, Journal of South American Earth Sciences, 30, 1464 1465 121–133. Spikings, R. A., W. Winkler, R. A. Hughes, and R. Handler (2005), Thermochronology of 1466 1467 allochthonous terranes in Ecuador: unravelling the accretionary and post-accretionary 1468 history of the Northern Andes, Tectonophysics, 399, 195–220. Shepherd, G. L., and R. Moberly (1981), Coastal structure of the continental margin 1469 1470 northwest Peru and southwest Ecuador, in Kulm, L.D., et al., eds., Nazca Plate: Crustal Formation and Andean Convergence, Geological Society of America Memoir, 1471 1472 154, 351–391. Suppe, J. (1983), Geometry and kinematics of fault-bend folding, Am. J. Sci., 283, 684–721. 1473 1474 Suppe, J., and D. A. Medwedeff (1990), Geometry and kinematics of fault-propagation folding, Eclogae Geol. Helv., 83(3), 409-454. 1475 Takahashi, M, S., Azuma, S. Uehara, K. Kanagawa, and A. Inoue (2013), Contrasting 1476 hydrological and mechanical properties of clayey and silty muds cored from the 1477 shallow Nankai Trough accretionary prism, Tectonophysics, 600, 63-74, 1478 1479 doi.org/10.1016/j.tecto.2013.01.008 Takano, O., Y. Itoh, and S. Kusumoto (2013), Variation in forearc basin configuration and 1480 basin-filling depositional systems as a function of trench slope break development and 1481 strike-slip movement: examples from the Cenozoic Ishikari- Sanriku-Oki and Tokai-1482 1483 Oki- Kumano-Nada forearc basins, Japan: Mechanism of sedimentary basin 1484 formation-multidisciplinary approach on active plate margins. InTech, Rijeka (Croatia), http://dx. doi. org/10.5772/56751 1485 Totake, Y., R. W. H. Butler, C. E. Bond (2017), Structural validation as an input into seismic 1486 depth conversion to decrease assigned structural uncertainty, Journal of structural 1487 geology, 95, 32–47, doi: 10.1016/j.jsg.2016.12.007 1488 Travis, R. B., G. Gonzales, and A. Pardo (1976), Hydrocarbon potential of coastal basins of 1489 Peru. In: M.T. Halbouty, J.C. Maher and H.M. Lian (Editors), Circum Pacific Energy 1490 and Mineral resources, The American Association Petroleum Geologist Memory, 25, 1491 331-338. 1492 Tsuji, T., J. Ashi, M. Strasser, and G. Kimura (2015), Identification of the static backstop and 1493 1494 its influence on the evolution of the accretionary prism in the Nankai Trough, Earth 1495 and Planetary Science Letters, 431, 15–25. Valencia, K., and D. Uyen (2002), Cuenca Lancones: Interpretation geologica. INGEPET, 1496 EXPR-3-KV-18. (Extended Abstract, non peer reviewed, in Spanish). 1497 Vega, M. (2009), Architecture tectonique et stratigraphique du bassin d'avant-arc de Tumbes 1498 (Nord Pérou) : implications pour l'exploration des hydrocarbures, University of 1499 Toulouse III-Paul Sabatier. Ph.d. thesis, 191 p. 1500 Vermeesch, P. (2009), RadialPlotter: A Java application for fission track, luminescence and 1501 other radial plots, Radiation Measurements, 44, 409–410, 1502 1503 doi:10.1016/j.radmeas.2009.05.003. Villegas-Lanza, J. C., M. Chlieh, O. Cavalié, H. Tavera, P. Baby, J. Chire-Chira, and J.-M. 1504 1505 Nocquet (2016), Active tectonics of Peru: Heterogeneous interseismic coupling along the Nazca megathrust, rigid motion of the Peruvian Sliver, and Subandean shortening 1506 accommodation, J. Geophys. Res. Solid Earth, 121, doi:10.1002/2016JB013080. 1507

- Von Huene, R., and S. Lallemand (1990), Tectonic erosion along the Japan and Peru 1508 convergent margins, Geological Society of America Bulletin, 102(6), 704-72. 1509 Von Huene, R., Ranero, C. R., and P. Vannucchi (2004), Generic model of subduction 1510 erosion, Geology, 32(10), 913-916, doi: 10.1130/G20563.1. 1511 Wallace, W. K. (2008), Yakataga fold-and-thrust belt: Structural geometry and tectonic 1512 implications of a small continental collision zone, in Active Tectonics and Seismic 1513 1514 Potential of Alaska, edited by J.T. Freymueller et al., 237–256, AGU, Washington, D. C., doi:10.1029/179GM13.0. 1515 1516 Winter, L. S., R. M. Tosdal, J. K. Mortensen, and J. M. Franklin (2010), Volcanic stratigraphy and geochronology of the Cretaceous Lancones Basin, northwestern Peru: Position 1517 and timing of giant VMS deposits, Economic Geology, 105(4), 713–742, doi: 1518 1519 10.2113/gsecongeo.105.4.713. 1520 Wipf, M. A. (2006), Evolution of the Western Cordillera and Coastal Margin of Peru: 1521 Evidence from Low-Temperature Thermochronology and Geomorphology [Ph.D.Dissertation]: Zürich, Naturwissenschaften, Eidgenössische Technische 1522 Hochschule ETH Zürich, Dissertation 16383, 152 p. 1523 Witt, C., M. Rivadeneira, M. Poujol, D. Barba, D. Beida, G. Beseme, and G. Montenegro 1524 (2017), Tracking ancient magmatism and Cenozoic topographic growth within the 1525 1526 Northern Andes forearc: Constraints from detrital U-Pb zircon ages, Geological Society of America Bulletin, 129 (3-4), 415-428, doi: 10.1130/B31530.1. 1527 1528 Witt, C., and J. Bourgois (2010), Forearc basin formation in the tectonic wake of a collision-1529 driven, coastwise migrating crustal block: The example of the North Andean block and the extensional Gulf of Guayaquil-Tumbes Basin (Ecuador-Peru border area), 1530 1531 Geological Society of America Bulletin, 122(1-2), 89-108, doi: 10.1130/B26386.1. Witt, C., J. Bourgois, F. Michaud, M. Ordoñez, N. Jiménez, and M. Sosson (2006), 1532 Development of the Gulf of Guayaquil (Ecuador) during the Quaternary as an effect of 1533 the North Andean block tectonic escape, Tectonics, 25(3), TC3017, doi: 10.1029 1534 /2004TC001723. 1535 Zhao, W.-L., D. M. Davis, F. A. Dahlen, and J. Suppe (1986), Origin of convex accretionary 1536 wedges: Evidence from Barbados, Journal of Geophysical Research, 91, 10,246-1537 1538 10,258. Zhou, J., F. Xu, T. Wang, A. Coa, and C. Yin (2006), Cenozoic deformation history of the 1539
- 1539Zhou, J., F. Xu, T. Wang, A. Coa, and C. Yin (2006), Cenozoic deformation instory of the1540Qaidam Basin, NW China: Results from cross-section restoration and implications for1541Qinghai–Tibet Plateau tectonics, Earth and Planetary Science Letters, 243, 195–210,1542doi:10.1016/j.epsl.2005.11.033.

Figure 1.

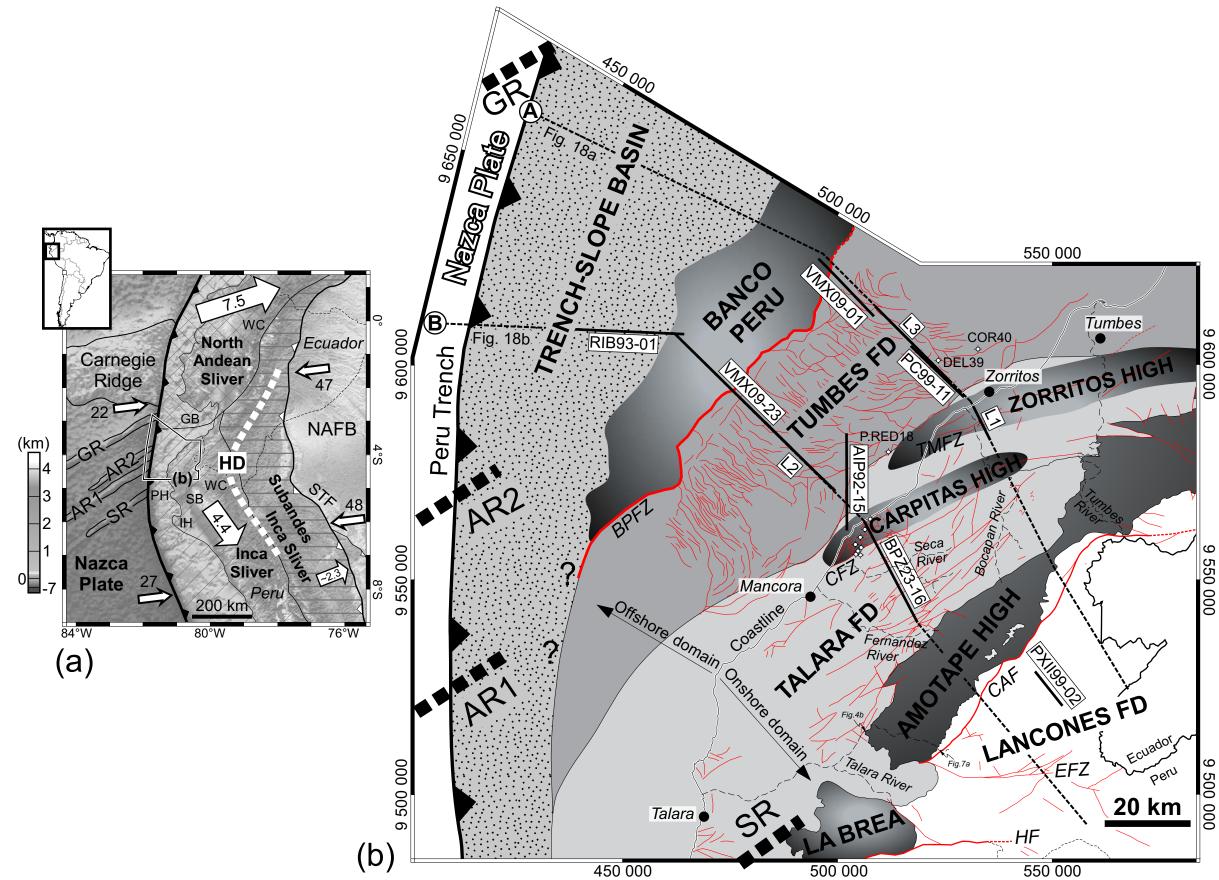


Figure 2.

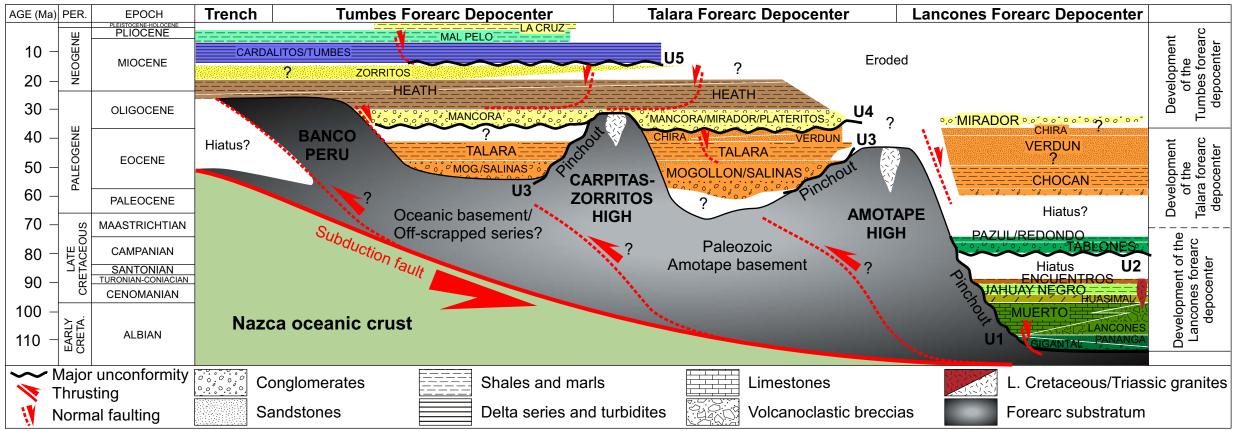


Figure 3.

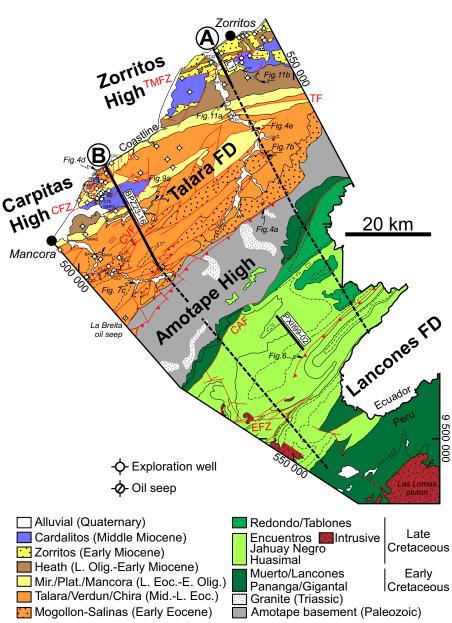


Figure 4.

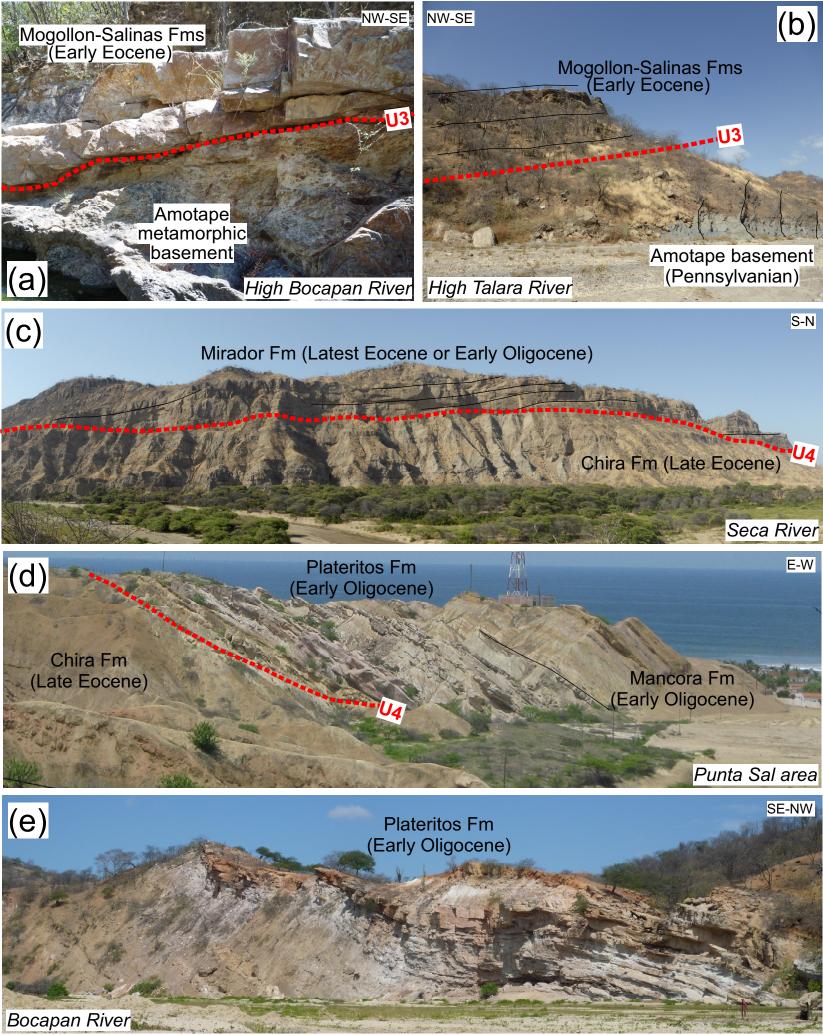


Figure 5.

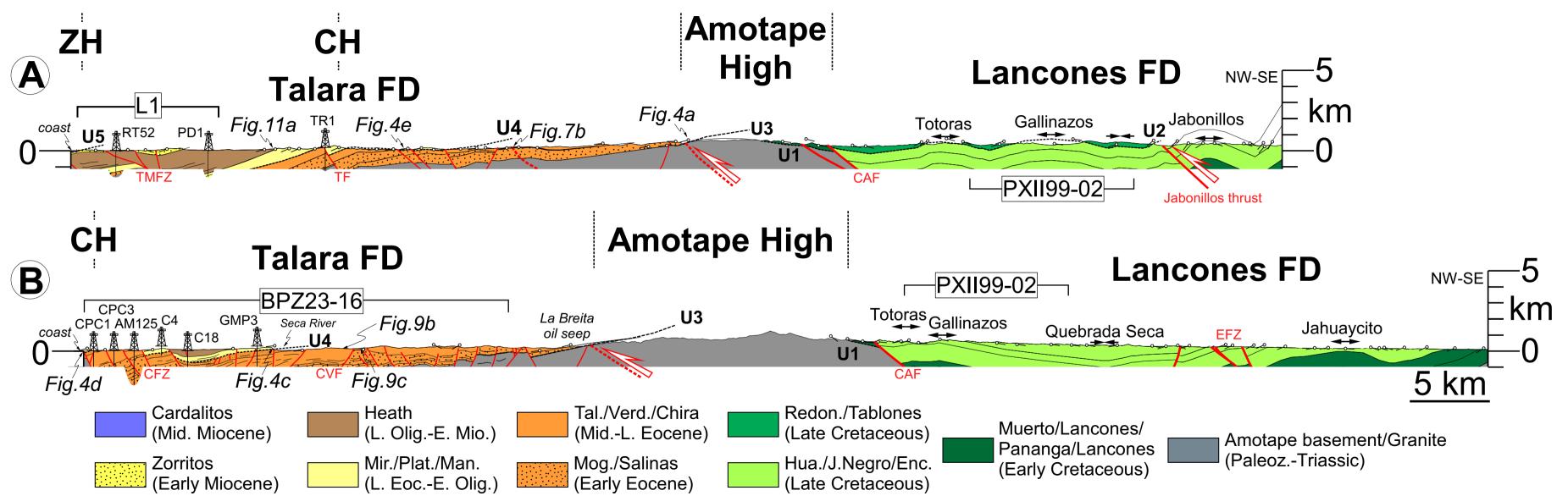


Figure 6.



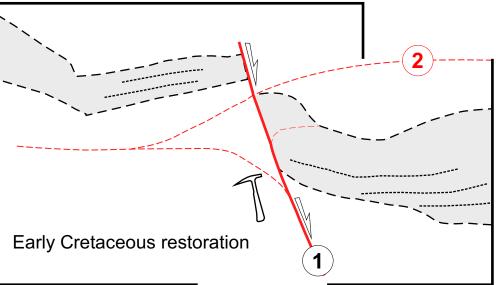





Figure 7.











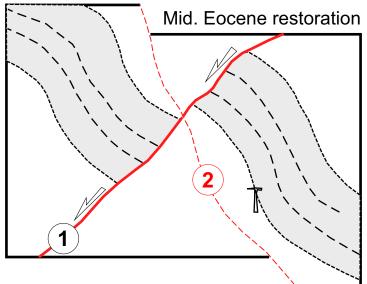


Figure 8.

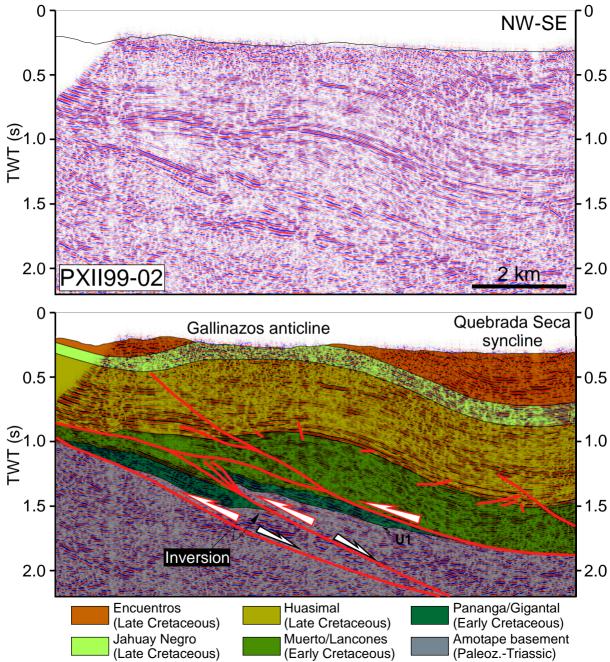


Figure 9.

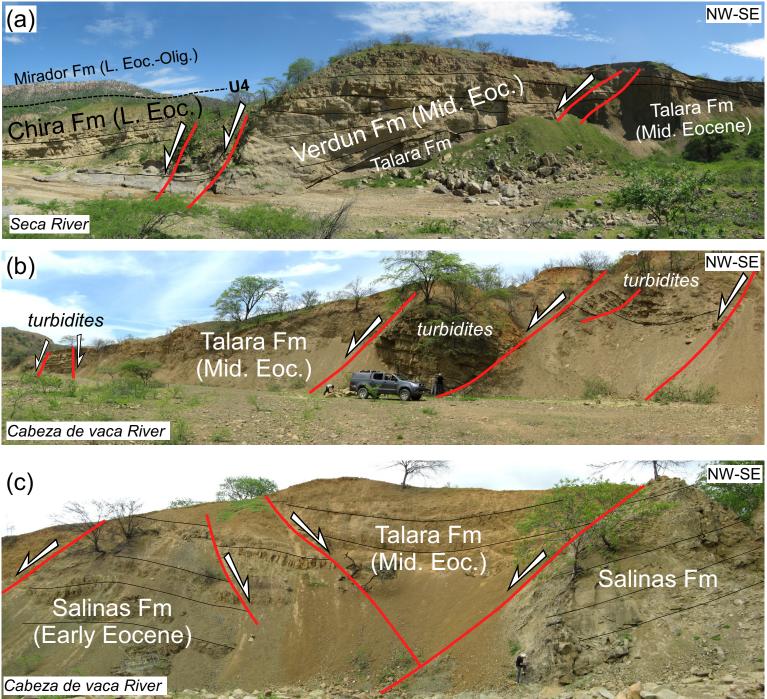
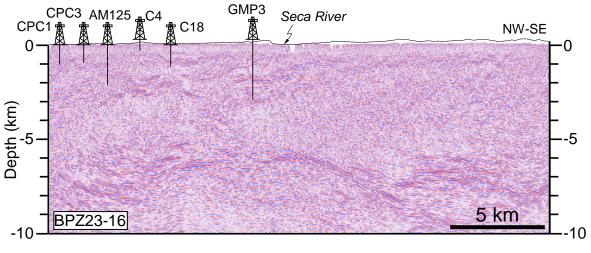


Figure 10.



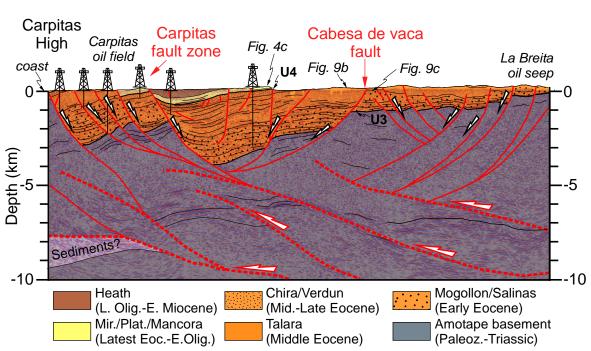


Figure 11.

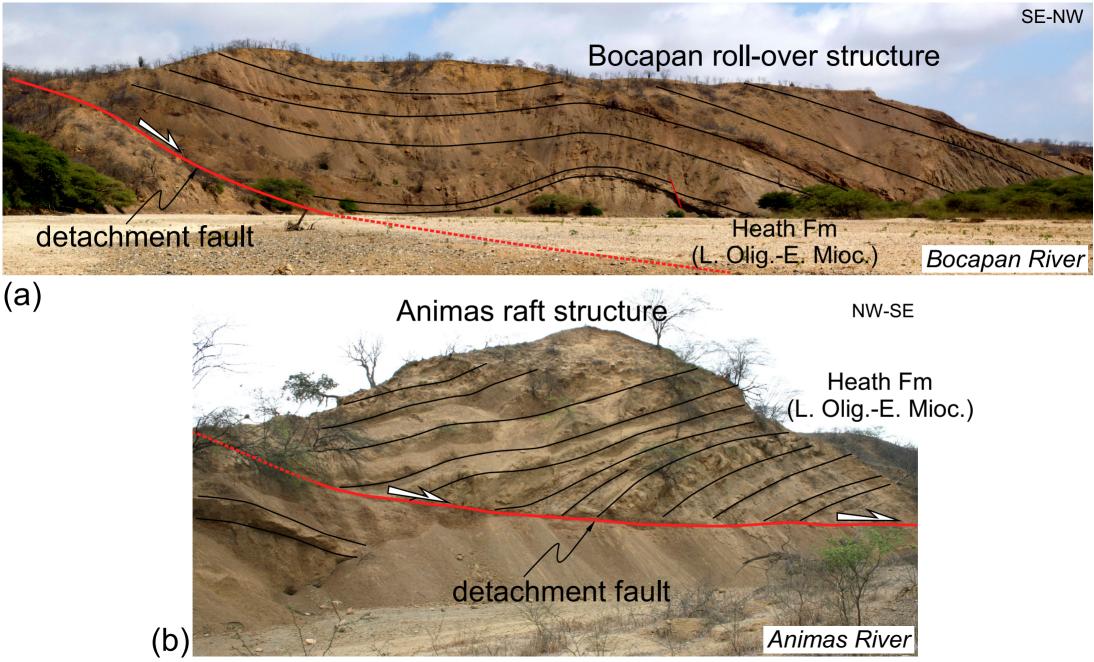


Figure 12.

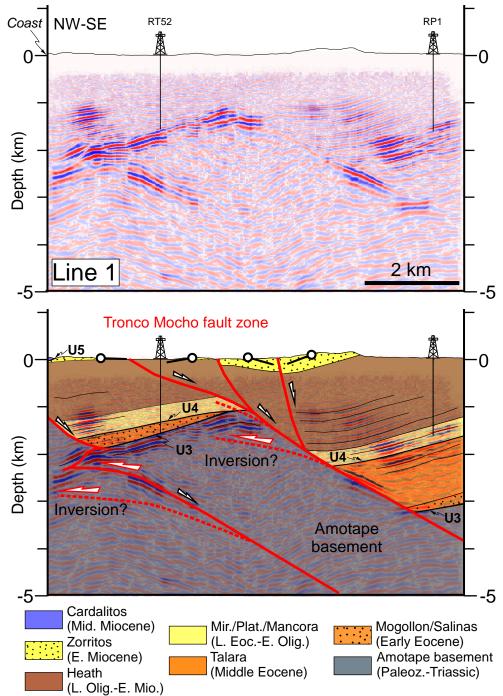


Figure 13.

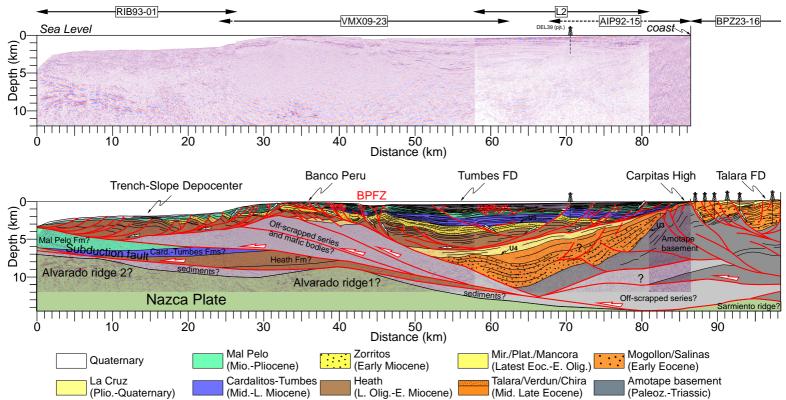


Figure 14.

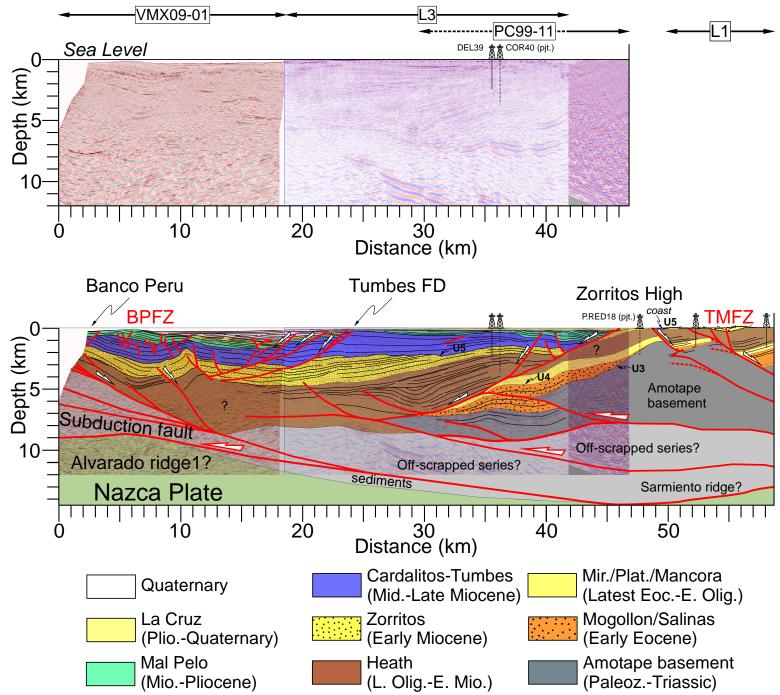


Figure 15.

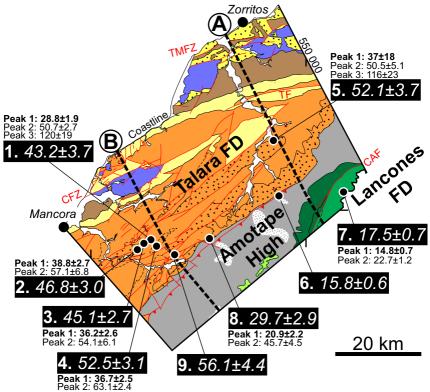


Figure 16.

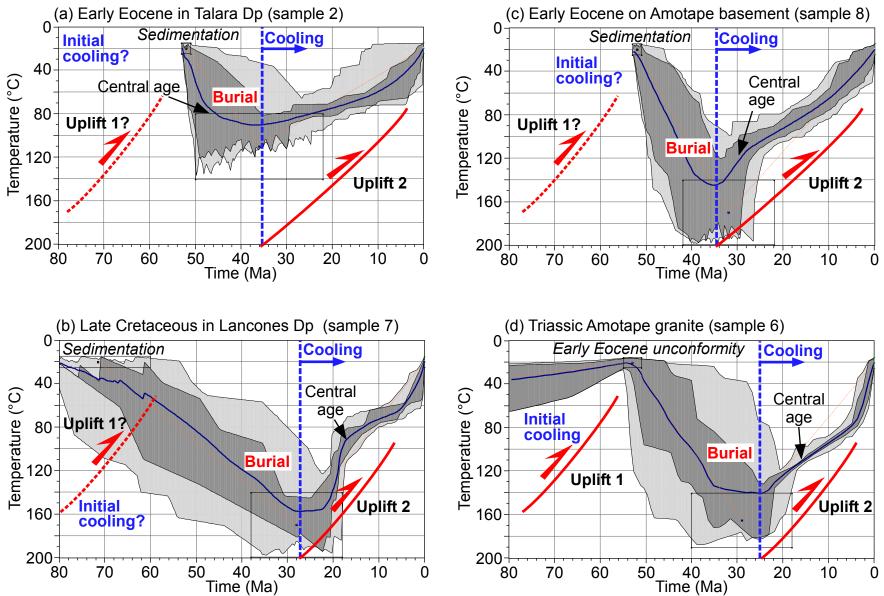
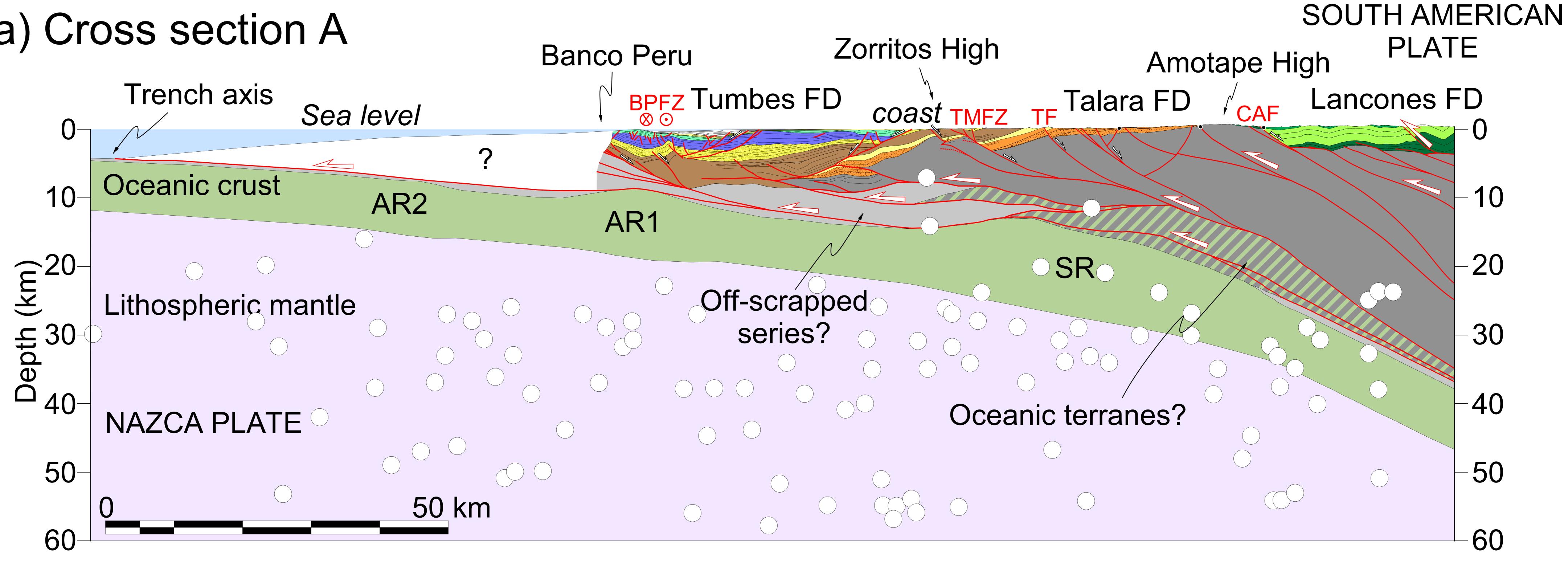
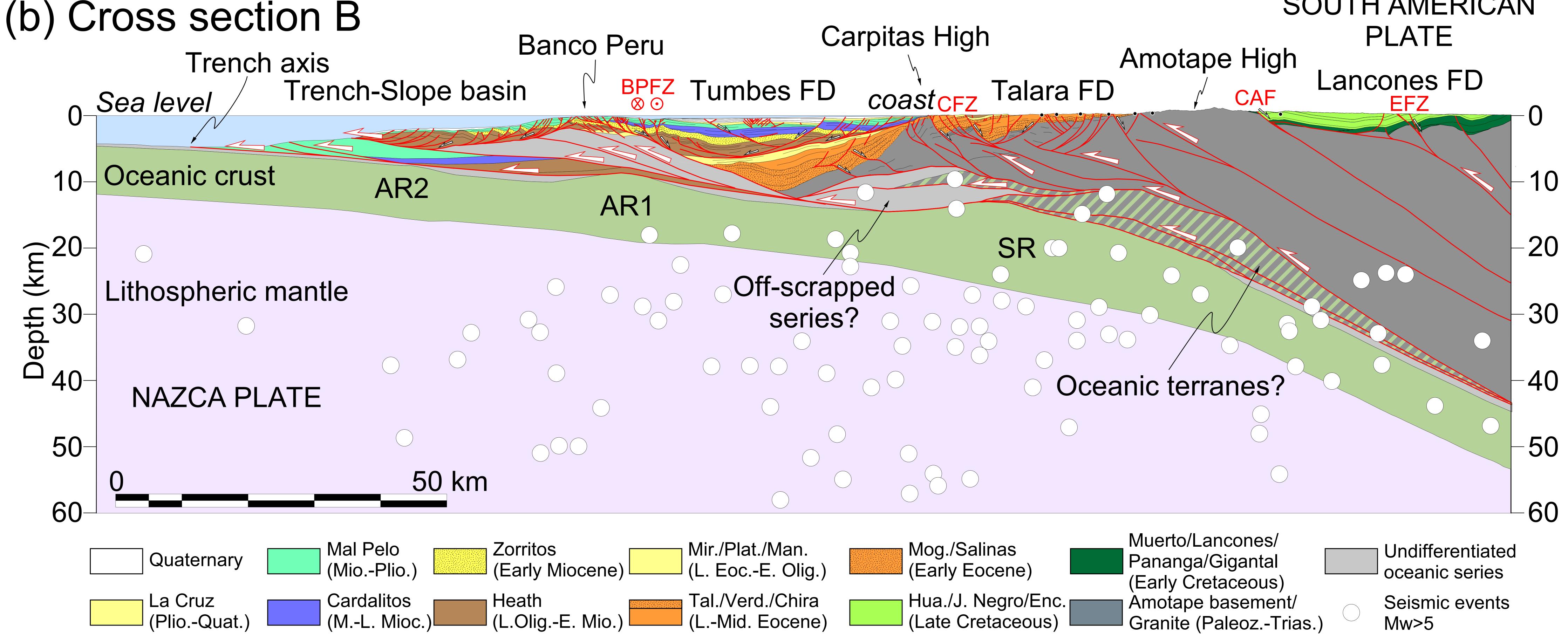


Figure 17.

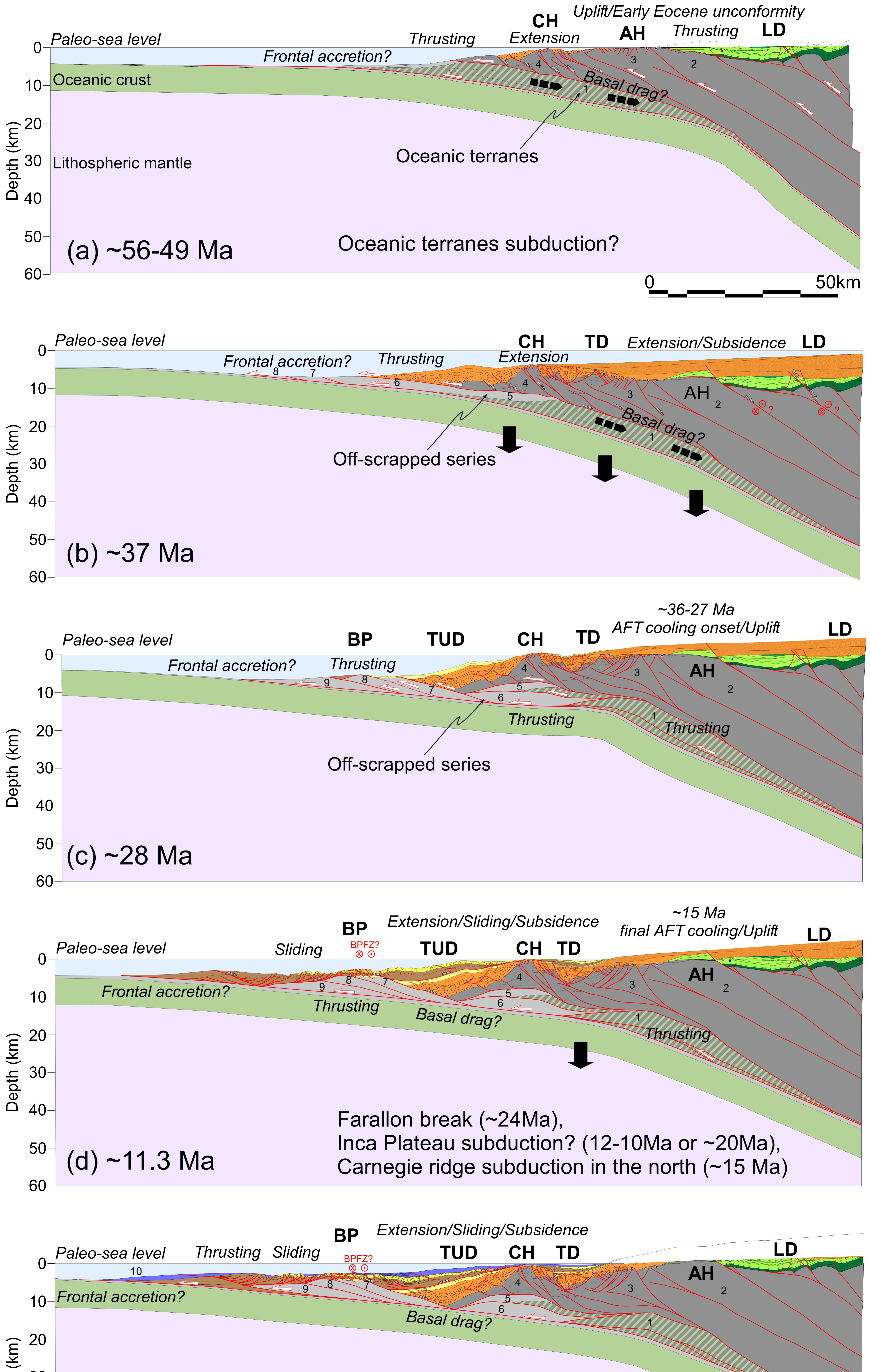
(a) Cross section A





SOUTH AMERICAN

Figure 18.





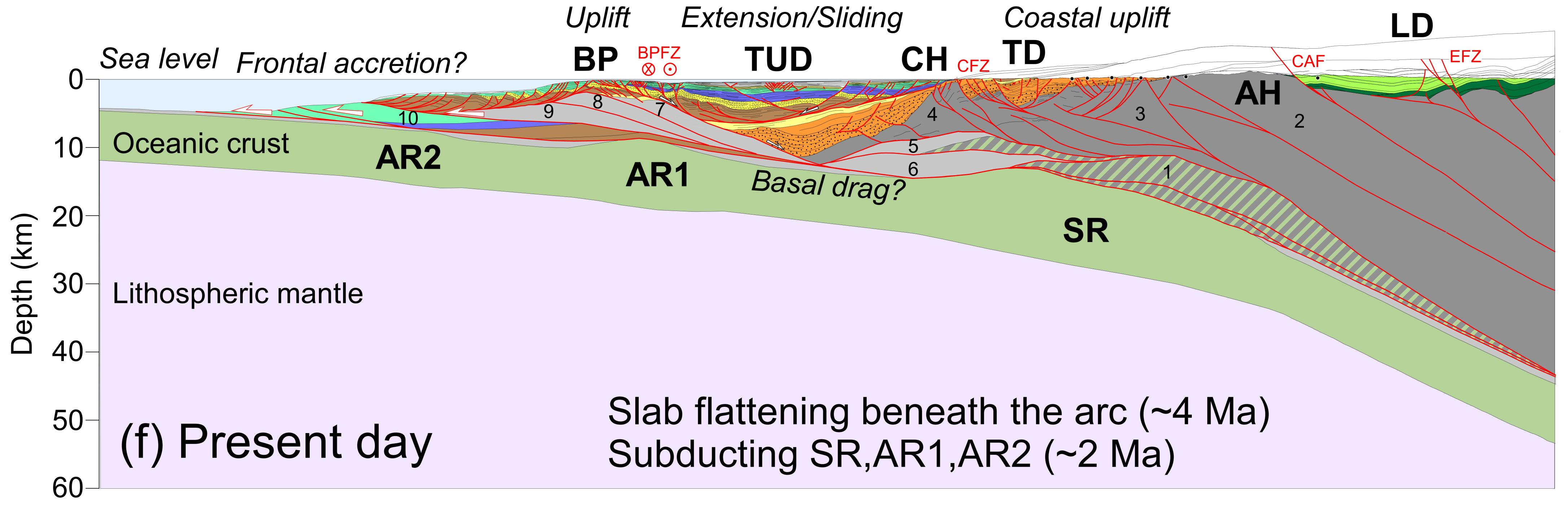


Figure 19.

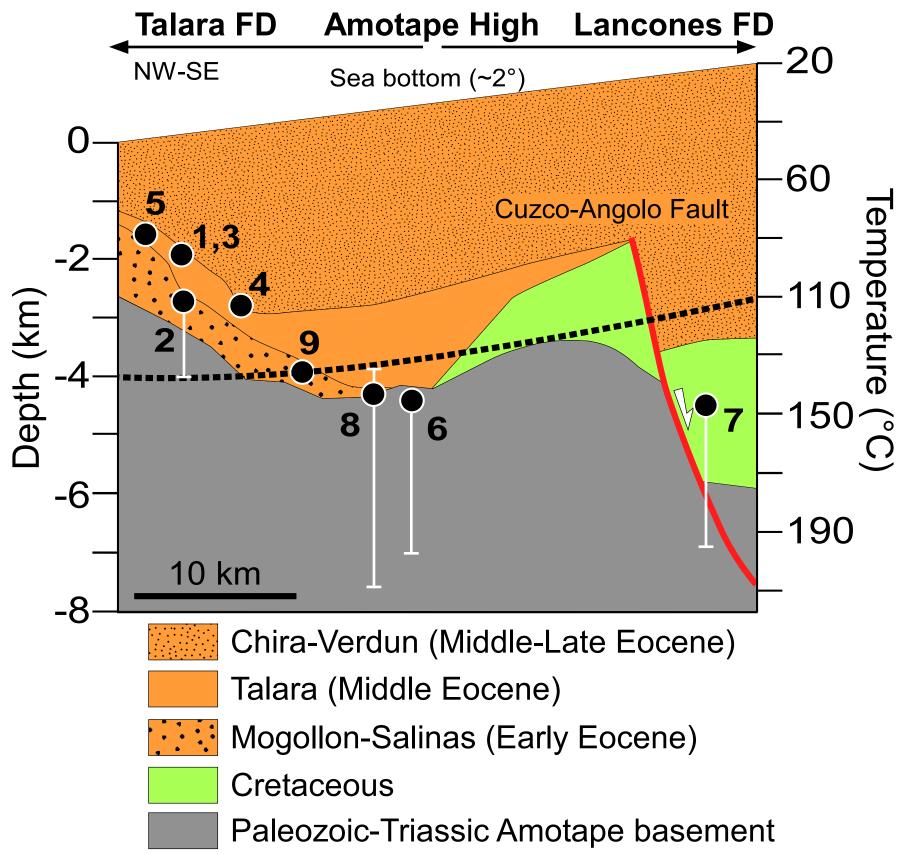


Figure 20.

