

### An Agent-Based Model of the Amazonian Forest Colonisation and Oil Exploitation: the Oriente Study Case

William Chapotat, Lionel Houssou, Mehdi Saqalli, Benoit Gaudou, Emilie Lerigoleur, Nicolas Maestripieri, Audren Bouadjio Boulic

#### ▶ To cite this version:

William Chapotat, Lionel Houssou, Mehdi Saqalli, Benoit Gaudou, Emilie Lerigoleur, et al.. An Agent-Based Model of the Amazonian Forest Colonisation and Oil Exploitation: the Oriente Study Case. 8th International Congress on Environmental Modelling and Software, Jul 2016, Toulouse, France. hal-01446823

### HAL Id: hal-01446823 https://hal.science/hal-01446823

Submitted on 26 Jan 2017  $\,$ 

**HAL** is a multi-disciplinary open access archive for the deposit and dissemination of scientific research documents, whether they are published or not. The documents may come from teaching and research institutions in France or abroad, or from public or private research centers. L'archive ouverte pluridisciplinaire **HAL**, est destinée au dépôt et à la diffusion de documents scientifiques de niveau recherche, publiés ou non, émanant des établissements d'enseignement et de recherche français ou étrangers, des laboratoires publics ou privés.

# An agent-based model of the Amazonian forest colonisation and oil nité Mixte de Recherche UMR 5602 du CNRS



## exploitation : The Oriente study case


W. CHAPOTAT<sup>(a)</sup>, L. HOUSSOU<sup>(a)</sup>, M. SAQALLI<sup>(a)</sup>, B. GAUDOU<sup>(b)</sup>, E. LERIGOLEUR<sup>(a)</sup>, N. MAESTRIPIERI<sup>(a)</sup>, A. BOUADJIO - BOULIC<sup>(b)</sup>.


> (a) UMR 5602 GEODE, CNRS, University of Toulouse 2 Jean Jaurès, Toulouse 31058, France (b) UMR 5505 IRIT, CNRS, University of Toulouse 1 Capitole, Toulouse 31000, France





### Context:





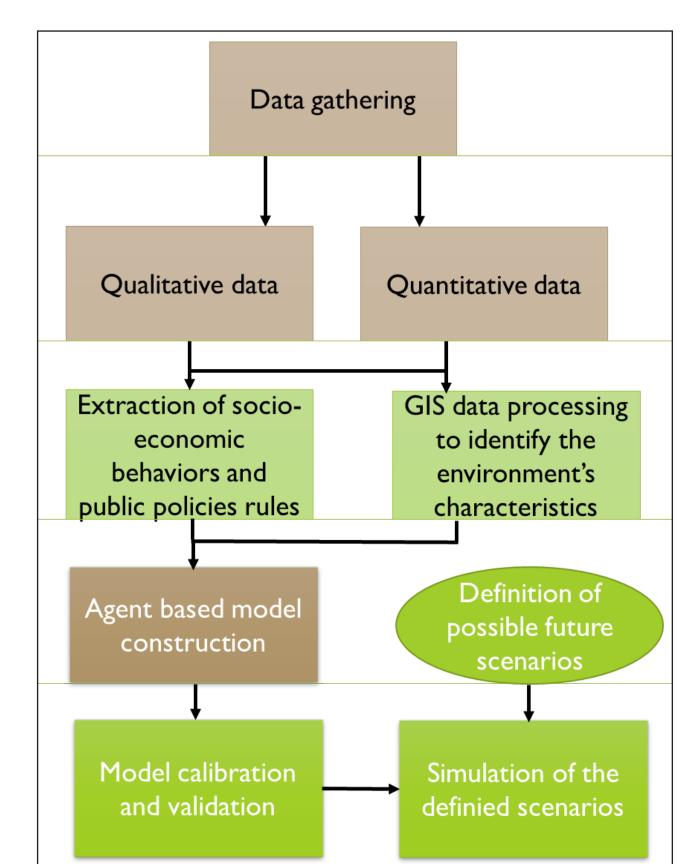
## Aim :

To reproduce the environmental and socioeconomic impacts of colonization and oil exploitation on the Oriente (Ecuadorian Amazon)

Integrating :

- colonization & oil exploitation impacts
- microeconomics behaviors of the population
- public policies & goods' prices

## Method :



Sources : http://www.monoil.ird.fr/photos

To simulate the possible futures of this territory by the means of a scenario based exploration tool

Two main steps :

- Retrospective simulation to replicate the past colo-nization of the environment and its effects on the environment
- Simulate the actual and possible future situtation with the social structuration of agents and their difficulties to deal with oil contamination

To use the results obtained as decision-support tools

•	Construction of the MONOIL model		
Modules created : Steps of the project :	Biophysical module	Agents module	Regulation module
Data processing	<ul> <li>Various pollution sources</li> <li>Environmental, hydrographic, climatic dynamics and soils characteristics</li> </ul>	<ul> <li>Total population by parishes</li> <li>Population density by parishes</li> </ul>	<ul> <li>Definition of rules from MSc &amp; Phd thesis and experts'</li> <li>opinion :</li> </ul>
ding the model	Road network and health centers	<ul> <li>Intercensal growth rate by parishes</li> <li>Households by dweling types and parishes</li> <li>Population by age range and parishes</li> </ul>	<ul> <li>Agricultural policies,</li> <li>Oil producer policies,</li> </ul>
Creation of watersheds and rivers Demarcation of the study areas (Parish of Dayuma, Pacayacu, La joya de los sachas) using the DEM (Digital Elevation Model)	<ul> <li>Model background</li> <li>Worker of the second of the s</li></ul>	<ul> <li>Population by ethnic groups and parishes</li> <li>Population by revenue</li> <li>Households size</li> <li>Morin, L., 2015</li> </ul>	<ul> <li>Political and social structuration,</li> <li>Public and private subsidies system,</li> </ul>

