

Modeling of connectivity: What for? How do we do it? Where to go?

Frédéric Darboux

▶ To cite this version:

Frédéric Darboux. Modeling of connectivity: What for? How do we do it? Where to go?. Laboratory seminar, Université Catholique de Louvain (UCLouvain). Louvain, BEL., Sep 2015, Louvain-La-Neuve, Belgium. hal-01292348

HAL Id: hal-01292348 https://hal.science/hal-01292348v1

Submitted on 5 Jun 2020

HAL is a multi-disciplinary open access archive for the deposit and dissemination of scientific research documents, whether they are published or not. The documents may come from teaching and research institutions in France or abroad, or from public or private research centers. L'archive ouverte pluridisciplinaire **HAL**, est destinée au dépôt et à la diffusion de documents scientifiques de niveau recherche, publiés ou non, émanant des établissements d'enseignement et de recherche français ou étrangers, des laboratoires publics ou privés.





Modeling of connectivity: What for?

How do we do it? Where to go?





Introduction

Foreword

- Surface hydrology and sediment transport
- Not a review
- A few insights about how numerical models are used for connectivity

Questions addressed using models

• Where are the links/connections in the watershed?

o How do they behave as a whole?





Foreword

- Surface hydrology and sediment transport
- Not a review
- A few insights about how numerical models are used for connectivity

- Where are the links/connections in the watershed?
- Are they active/How long do they last?
- How do they behave as a whole?





Foreword

- Surface hydrology and sediment transport
- Not a review
- A few insights about how numerical models are used for connectivity

- Where are the links/connections in the watershed?
- Are they active/How long do they last?
- How do they behave as a whole?





Foreword

- Surface hydrology and sediment transport
- Not a review
- A few insights about how numerical models are used for connectivity

- Where are the links/connections in the watershed?
- Are they active/How long do they last?
- How do they behave as a whole?



Introduction

Foreword

- Surface hydrology and sediment transport
- Not a review
- A few insights about how numerical models are used for connectivity

- Where are the links/connections in the watershed?
- Are they active/How long do they last?
- How do they behave as a whole?



Hydraulic models vs. Phenomenologic models

- Distance to reality
- Input parameters
- Computation time
- Result interpretation
- Skills

Which one is better?

(2009, Adv. Water Res.): Simple can be good encurred.



Hydraulic models vs. Phenomenologic models

- Distance to reality
- Input parameters
- Computation time
- Result interpretation
- Skills



Hydraulic models vs. Phenomenologic models

- Distance to reality
- Input parameters
- Computation time
- Result interpretation
 - Skills



Hydraulic models vs. Phenomenologic models

- Distance to reality
- Input parameters
- Computation time
- Result interpretation
 - Skills



Hydraulic models vs. Phenomenologic models

- Distance to reality
- Input parameters
- Computation time
- Result interpretation
- Skills



Hydraulic models vs. Phenomenologic models

- Distance to reality
- Input parameters
- Computation time
- Result interpretation
- Skills

Which one is better?

According to Antoine et al. (2009, Adv. Water Res.):

Simple can be good enough



Hydraulic models vs. Phenomenologic models

- Distance to reality
- Input parameters
- Computation time
- Result interpretation
- Skills

Which one is better?

According to Antoine et al. (2009, Adv. Water Res.):

Simple can be good enough



Hydraulic models vs. Phenomenologic models

- Distance to reality
- Input parameters
- Computation time
- Result interpretation
- Skills

Which one is better?

According to Antoine et al. (2009, Adv. Water Res.):

Simple can be good enough.



Some kind of spatial distribution must be included

 \implies spatially-distributed models (1D, 2D, 3D)

2 (related) challenges

Algorithms make a difference

Details are critical



Some kind of spatial distribution must be included

 \implies spatially-distributed models (1D, 2D, 3D)

2 (related) challenges

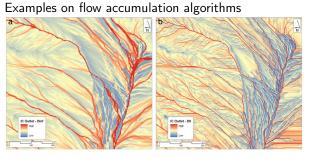
Algorithms make a difference

Details are critical



2 (related) challenges

Algorithms make a difference



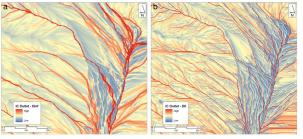
[Cavalli et al., 2013, Geomorphology]

How sensitive to data resolution?



2 (related) challenges

Algorithms make a difference Examples on flow accumulation algorithms

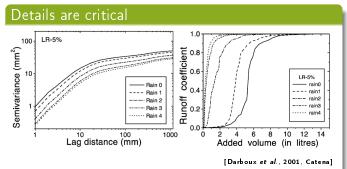


[Cavalli et al., 2013, Geomorphology]

How sensitive to data resolution?



2 (related) challenges



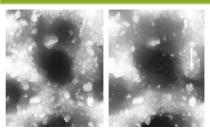
⇒ Can we account for details

without representing them exp



2 (related) challenges

Details are critical



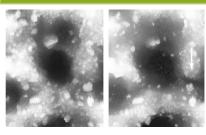
[Darboux et al., 2001, Catena]

⇒ Can we account for details without representing them explicitly?



2 (related) challenges

Details are critical

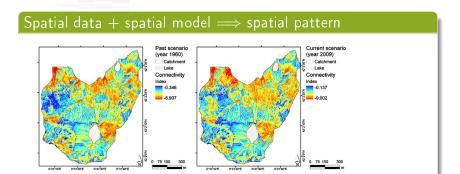


[Darboux et al., 2001, Catena]

 \implies Can we account for details without representing them explicitly?



From pattern to connectivity



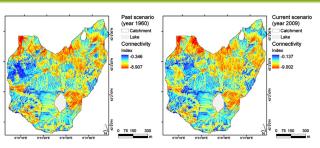
[López-Vicente *et al.*, 2013, Catena]

How to go from a (detailed) connection map to an (overall)



From pattern to connectivity

Spatial data + spatial model ⇒ spatial pattern



[López-Vicente et al., 2013, Catena]

How to go from a (detailed) connection map to an (overall) connectivity value?



Distributed models: tools to find overall connectivity indices

An overall connectivity index = a lumped parameter!

 \Longrightarrow From spatially distributed models to non-spatially distributed model





Distributed models: tools to find overall connectivity indices

An overall connectivity index = a lumped parameter!

 \Rightarrow From spatially distributed models to non-spatially distributed model







Distributed models: tools to find overall connectivity indices

An overall connectivity index = a lumped parameter!

 \Longrightarrow From spatially distributed models to non-spatially distributed models.

.but which one?

RSC: The connectivity indicator for overland flow?





Distributed models: tools to find overall connectivity indices

An overall connectivity index = a lumped parameter!

⇒ From spatially distributed models to non-spatially distributed models.

...but which one?

Connectivity indicator	Connectivity type	Information requirement	discriminant?
(1) Semivariogram	Structural	Sampling points	No
(2) Relative bivariate entropy	Structural	Sampling points	No
(3) n-Point rectilinear connectivity	Structural	Transect information	No
(4) Connectivity function integral scale	Structural	Full knowledge	Yes
(5) Euler number	Structural	Full knowledge	Yes
(6) Percolation thresholds	Structural	Full knowledge	Yes
(7) Relative surface connection function	Functional	Full knowledge	Yes

[Antoine et al., 2009, Adv. Water Res.]

RSC: The connectivity indicator for overland flow?





Distributed models: tools to find overall connectivity indices

An overall connectivity index = a lumped parameter!

⇒ From spatially distributed models to non-spatially distributed models.

...but which one?

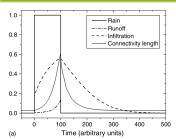
Connectivity indicator	Connectivity type	Information requirement	discriminant?
(1) Semivariogram	Structural	Sampling points	No
(2) Relative bivariate entropy	Structural	Sampling points	No
(3) n-Point rectilinear connectivity	Structural	Transect information	No
(4) Connectivity function integral scale	Structural	Full knowledge	Yes
(5) Euler number	Structural	Full knowledge	Yes
(6) Percolation thresholds	Structural	Full knowledge	Yes
(7) Relative surface connection function	Functional	Full knowledge	Yes

[Antoine et al., 2009, Adv. Water Res.]

RSC: The connectivity indicator for overland flow?



Connectivity changes with time

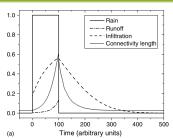


[Darboux et al., 2002, Earth Surf. Proc. Landf.]

Connectivity to the outlet \neq Connectivity inside the system



Connectivity changes with time

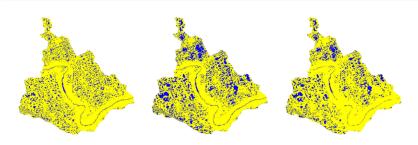


[Darboux et al., 2002, Earth Surf. Proc. Landf.]

Connectivity to the outlet \neq Connectivity inside the system



How to deal with the temporal pattern?



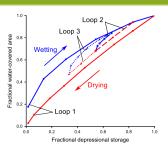
[Shook et al., 2011, Hydro. Proc.]

[Darboux et al., 2002, Earth Surf. Proc. Landf.]

Hysteresis \Longrightarrow Non-linear (i.e. non proportional) behavior \Longrightarrow A very rich dynamics, but under-studied.



How to deal with the temporal pattern?



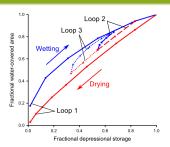
[Shook et al., 2011, Hydro. Proc.]

[Darboux et al., 2002, Earth Surf. Proc. Landf.]

Hysteresis \Longrightarrow Non-linear (i.e. non proportional) behavior \Longrightarrow A very rich dynamics, but under-studied



How to deal with the temporal pattern?



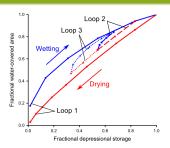
[Shook et al., 2011, Hydro. Proc.]

[Darboux et al., 2002, Earth Surf. Proc. Landf.]

Hysteresis
Non-linear (i.e. non proportional) behavior



How to deal with the temporal pattern?



[Shook et al., 2011, Hydro. Proc.]

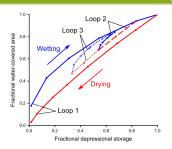
[Darboux et al., 2002, Earth Surf. Proc. Landf.]

Hysteresis ⇒ Non-linear (i.e. non proportional) behavior

⇒ A very rich dynamics, but under-studied.



How to deal with the temporal pattern?



[Shook et al., 2011, Hydro. Proc.]

[Darboux et al., 2002, Earth Surf. Proc. Landf.]

Hysteresis \Longrightarrow Non-linear (i.e. non proportional) behavior







Few works on modelling sediment connectivity

- López-Vicente et al., 2013, Catena
- Cavalli et al., 2013, Geomorphology

Water connectivity vs Sediment connectivity

In hydrology, you need water to carry the sediments

- Sediment connection ⇒ Water connection
- Water connection ⇒ Sediment connection

More work on sediment connectivity needed, and models can help on this.





Few works on modelling sediment connectivity,

- López-Vicente et al., 2013, Catena
- Cavalli et al., 2013, Geomorphology

Water connectivity vs Sediment connectivity

In hydrology, you need water to carry the sediments

- Sediment connection ⇒ Water connection
- Water connection ⇒ Sediment connection

More work on sediment connectivity needed, and models can help on this.



Poor sediments.

Few works on modelling sediment connectivity,

- López-Vicente et al., 2013, Catena
- Cavalli et al., 2013, Geomorphology

Water connectivity vs Sediment connectivity

In hydrology, you need water to carry the sediments

- Sediment connection ⇒ Water connection
- Water connection ⇒ Sediment connection

More work on sediment connectivity needed, and models can help on this.



Connectivity-related theories: Inputs & Outputs

Theoretical inputs

Percolation theory



- [Darboux et al., 2002, Earth Surf. Proc. Landf.]
- [Lehmann et al., 2007, Hydrol. Earth Syst. Sci.]
- [Harel et al., 2013, Water Res. Research]

Graph theory



[Heckmann et al., 2013, Geomorphology]

Queuing theory



[Harel et al., 2013, Water Res. Research]



Theory: Inputs & Outputs

Theoretical outputs

- Simplification in modeling
- Understanding
- Scale change

- Do connection directions matter? How much?
- How to account for connection intensity?



Theory: Inputs & Outputs

Theoretical outputs

- Simplification in modeling
- Understanding
- Scale change

- Do connection directions matter? How much?
- How to account for connection intensity?







Theoretical outputs

- Simplification in modeling
- Understanding
- Scale change

- Do connection directions matter? How much?
- How to account for connection intensity?





Theoretical outputs

- Simplification in modeling
- Understanding
- Scale change

- Do connection directions matter? How much?
- How to account for connection intensity?



Theory: Inputs & Outputs

Theoretical outputs

- Simplification in modeling
- Understanding
- Scale change

- Do connection directions matter? How much?
- How to account for connection intensity?





Measured data

- What are the important features?
- How to make things more general?
- How to go farther than case studies?





Measured data

- What are the important features?
- How to make things more general?
- How to go farther than case studies?



Measured data

- What are the important features?
- How to make things more general?
- How to go farther than case studies?




Measured data

- What are the important features?
- How to make things more general?
- How to go farther than case studies?




Computer-generated data



[Peñuela et al., 2013, Hydrol. Earth Syst. Sci.]



Computer-generated data



[Peñuela et al., 2013, Hydrol. Earth Syst. Sci.]

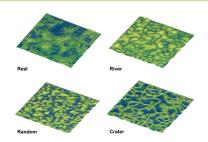
- What are the important features?
- How to make things more general?
- How to go farther than case studies?

generate your data! generate your data! generate your data!

Don't be shy... generate your data!



Computer-generated data



[Peñuela et al., 2013, Hydrol. Earth Syst. Sci.]

- What are the important features?
- How to make things more general?
- How to go farther than case studies?

generate your data! generate your data! generate your data!

Don't be shy... generate your data!



Conclusions

- Connectivity is about space and time patterns.
- Justify that accounting for connectivity is valuable (and not just state it).
- Justify your algorithms.
- How to account for details.
- Combining numerical modeling and theory application.
- From case study to proven understanding (using data generation).
- From spatially-distributed modeling to a lumped index (ultimate goal).

