

Use of photogrammetry for the study of riparian vegetation dynamics

Borbála Hortobágyi, Franck Vautier, Andreas Burkart, Thomas Jan Wrobel, Jean-Luc Peiry, Johannes Steiger, Dov Jean-François Corenblit

► To cite this version:

Borbála Hortobágyi, Franck Vautier, Andreas Burkart, Thomas Jan Wrobel, Jean-Luc Peiry, et al.. Use of photogrammetry for the study of riparian vegetation dynamics. I.S.Rivers - 2e Conférence Internationale "Recherches et Actions au service des fleuves et grandes rivières", Jun 2015, Lyon, France. Use of photogrammetry for the study of riparian vegetation dynamics, 2015. hal-01170149

HAL Id: hal-01170149 https://hal.science/hal-01170149

Submitted on 9 Jul 2015

HAL is a multi-disciplinary open access archive for the deposit and dissemination of scientific research documents, whether they are published or not. The documents may come from teaching and research institutions in France or abroad, or from public or private research centers. L'archive ouverte pluridisciplinaire **HAL**, est destinée au dépôt et à la diffusion de documents scientifiques de niveau recherche, publiés ou non, émanant des établissements d'enseignement et de recherche français ou étrangers, des laboratoires publics ou privés.

I.S.RIVERS LYON 2015



2015

Background

- Riparian vegetation responds to hydrogeomorphic disturbances and also controls sediment erosion and deposition. However, there are still gaps in understanding and quantifying reciprocal biogeomorphic processes within river systems. Here, we focus on the quantification of riparian vegetation dynamics. Photogrammetry can currently be used to derive two dimensional spatiotemporal variations in riparian vegetation cover within fluvial corridors as well as vegetation height models for the quantification of vegetation vertical growth rates.
- The heterogeneity of riparian vegetation height and spatial distribution including isolated trees within fluvial corridors represents a difficulty for building 3D models.

Objectives

- Building high resolution 3D photogrammetric models of riparian vegetation height based on aerial photographs at two complementary scales.
- Evaluating the quality of both models using vegetation height field measurements.

3D photogrammetric model

Study site


USE OF PHOTOGRAMMETRY FOR THE STUDY OF RIPARIAN VEGETATION DYNAMICS

Utilisation de la photogrammétrie pour l'étude de la végétation riveraine

The study reach is located on the Allier river, France. It is a dynamic wandering river characterised by lateral erosion in the outer bends of meanders and gravel point bar formation in the inner bends.



This river section is also characterised by a complex landscape mosaic with a heterogeneous spatial distribution of vegetation patches of different sizes and ages.



Airplane flight:

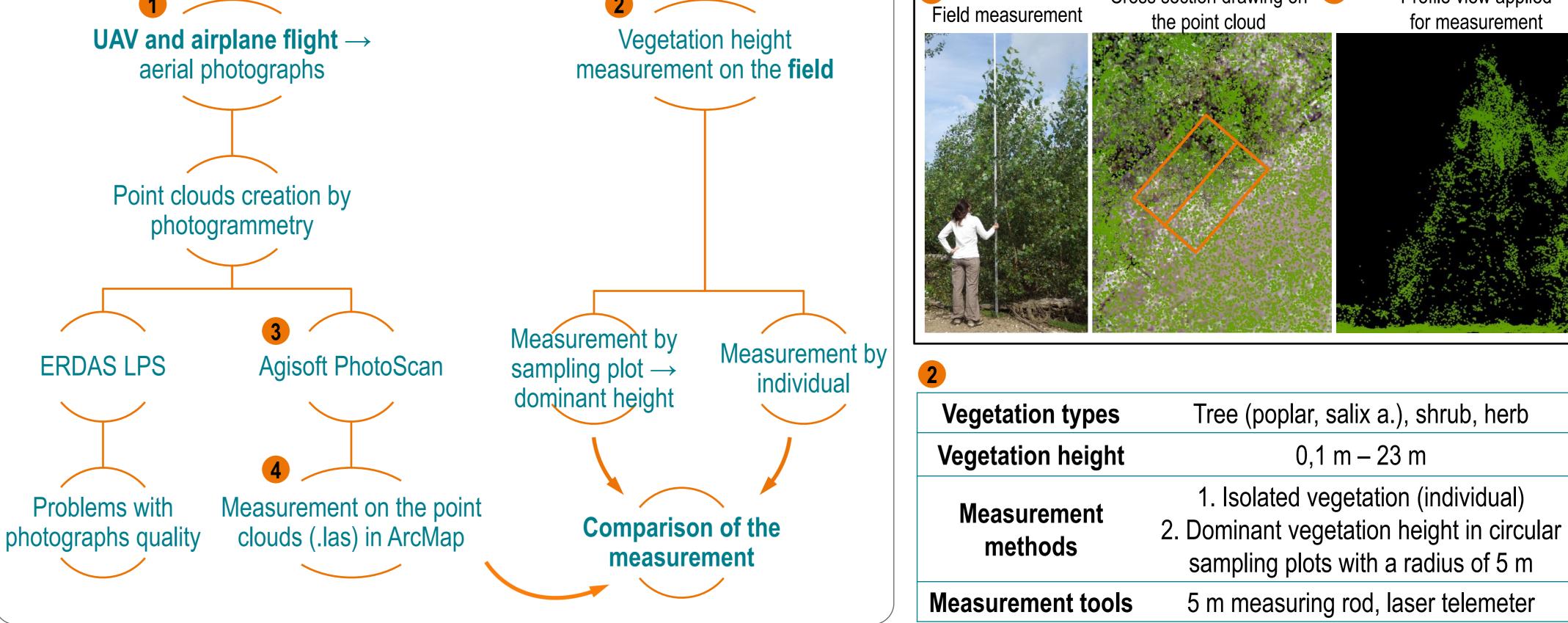
corrido

Methods



Clermont-Ferrand

1	UAV	Airplane
Material	Falcon-8 (Asctec GmbH)	Cessna172
Scale	Point bar (18 ha)	Floodplain (2300 ha)
Camera	Sony NEX-5n	Canon EOS 6D
Flight altitude	80 m	535 m
Resolution	25 mm/pixel	10 cm/pixel



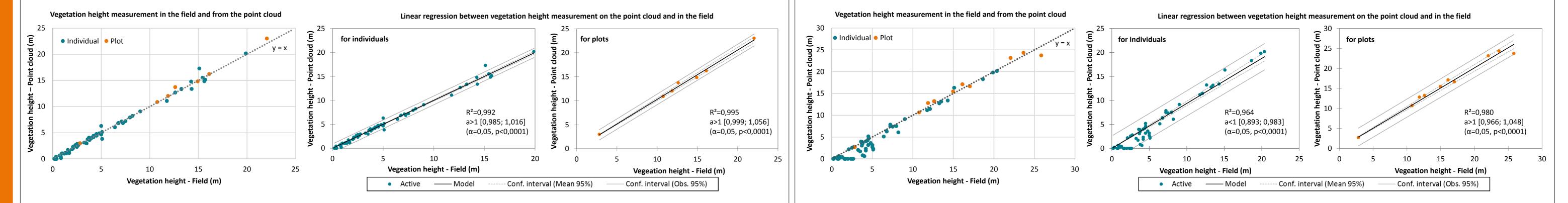
Results – evaluation of the 3D photogrammetric models of riparian vegetation height



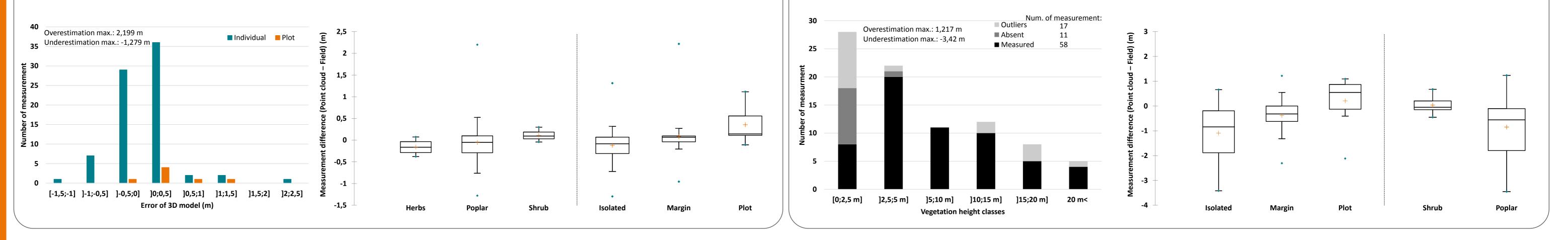
The model based on UAV photographs has a very good accuracy. The results show a significant overestimation for higher vegetation classes.



The model based on airplane photographs shows a lower accuracy than the model from UAV photos and a significant underestimation for isolated trees.



- The difference between vegetation height measured in the field and on the point cloud showed that 83,33% of the 3D model's error is between -0,5 and 0,5 m. The highest errors and variability are related to poplar trees.
- Difficulties: 1) some of the vegetation measured in the field did not appear within the point cloud; 2) the impossibility to determine vegetation height on certain parts of the point cloud because of outliers (noise). The highest errors and variability are related to poplar trees.



Conclusions

Aerial photograph - UAV



- UAV
 - High precision representation of heterogeneous riparian vegetation.
 - Easier logistics and flight organisation.
 - Restrictions: 1) can be applied only on a smaller spatial scale (ex. point bar); 2) not suitable to represent small (15-40 cm), isolated poplars.
- Airplane
 - Medium precision representation of heterogeneous riparian vegetation.
 - Method is adequate to study riparian vegetation at a larger scale (ex. 10 km reach) and for vegetation >3 m.
 - Restrictions: 1) flight requires strict application of the flight plan; 2) logistics (target installation, availability of the pilot, the airplane etc.) and flight organization more time-consuming.
- Peaky shape of poplar trees are more difficult to represent accurately within the point cloud.
- Overestimation of higher vegetation classes by the photogrammetric model compared to field measurements: related to field measurement errors?
- The extracted growth rates are a fundamental component to be considered when studying feedbacks between fluvial landform construction and vegetation establishment and succession.

Borbála Hortobágyi¹, Franck Vautier², Andreas Burkart³, Thomas Jan Wrobel⁴, Jean-Luc Peiry¹, Johannes Steiger¹, Dov Corenblit¹

¹Laboratoire de Géographie physique et environnementale (GEOLAB) - Université Blaise Pascal - Clermont-Ferrand II, CNRS : UMR6042 - Maison des Sciences de l'Homme UBP-CNRS 4, rue Ledru 63057 Clermont-Ferrand cedex 1 - France (corresponding author: Borbala.HORTOBAGYI@univ-bpclermont.fr). ²Maison des Sciences de l'Homme de Clermont-Ferrand (MSH Clermont) - Université Blaise Pascal - Clermont-Ferrand II, CNRS : USR3550 - Maison des Sciences de l'Homme 4, rue Ledru 63057 Clermont-Ferrand cedex 1 - France. ³Institute für Bio- und Geowissenschaften, IBG-2: Pflanzenwissenschaften, Forschungszentrum Jülich, 52425 Jülich, Germany. ⁴Institute of Plant Biochemistry, Heinrich-Heine-Universität Düsseldorf, Universitätsstraße 1, 40225 Düsseldorf, Germany

