

To evaluate reforestation in farms: A tool for smallholders and the sustainability of their initiatives (EvaRefo).

Nelson Mejia, Abigaïl Fallot, Heather Mc Tavish, Roger Villalobos

▶ To cite this version:

Nelson Mejia, Abigaïl Fallot, Heather Mc Tavish, Roger Villalobos. To evaluate reforestation in farms: A tool for smallholders and the sustainability of their initiatives (EvaRefo).. the Climate-Smart Agriculture 2015 Global Science Conference, Mar 2015, Montpellier, France. . hal-01139610

HAL Id: hal-01139610 https://hal.science/hal-01139610v1

Submitted on 7 Apr 2015

HAL is a multi-disciplinary open access archive for the deposit and dissemination of scientific research documents, whether they are published or not. The documents may come from teaching and research institutions in France or abroad, or from public or private research centers.

L'archive ouverte pluridisciplinaire **HAL**, est destinée au dépôt et à la diffusion de documents scientifiques de niveau recherche, publiés ou non, émanant des établissements d'enseignement et de recherche français ou étrangers, des laboratoires publics ou privés.





To evaluate reforestation in farms: <u>A tool for smallholders and the sustainability of their initiatives (EvaRefo)</u>

Nelson Mejía^{1*}, Abigail Fallot^{2 3}, Heather McTavish^{4 5}, Roger Villalobos²

¹ESNACIFOR, Forest Research Department, Honduras; ²CATIE, Costa Rica; ³ CIRAD, France; ⁴ Reventazón Model Forest Alliance, Costa Rica; ⁵ CUSO International, Canada *Contact: n.mejia@esnacifor.edu.hn, Tel.:+504 2773-0011 ext (161)

Introduction

Tree planting and reforestation are key aspects to consider in the economic and biophysical contexts of Climate Smart Agriculture. Despite academic consensus on the need to reforest agricultural landscapes in order to mitigate and adapt to climate change, the experiences of many small landholders are tarnished by difficulties, which leads to disillusionment and abandonment of reforestation initiatives. Reforestation, as any other natural resources management system (NRMS), requires logical and explicit evaluation methods to assess its performance, prompting the question: ¿How to better account for the sustainability of reforestation initiatives? The objective of this work was to create a practical tool to evaluate the sustainability of reforestation initiatives from a holistic perspective. The tool (EvaRefo) makes the most of scientific and technical knowledge on reforestation conditions and processes, while remaining operationally simple so that small landholders can use it without additional monetary investment nor high-level technical knowledge. The selfevaluation of initiatives facilitates learning and capacity-building directly from the field experience.

Methods

The study was conducted in the Biological Subcorredor of Balalaica, which belongs to the Talamanca Central Volcanic Biological Corridor. Based on records of the Costa Rican Institute of Electricity (ICE) and the database of the National Forestry Financing Fund (FONAFIFO), a total of 53 reforestation initiatives were located.

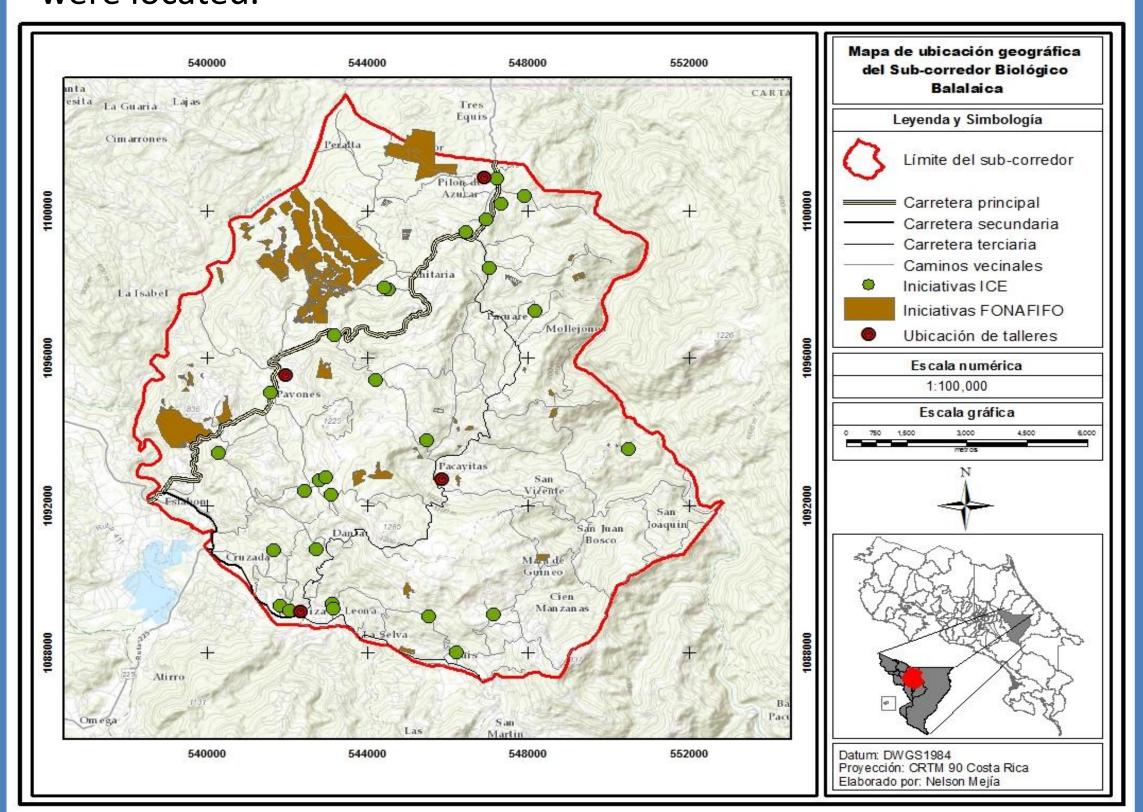
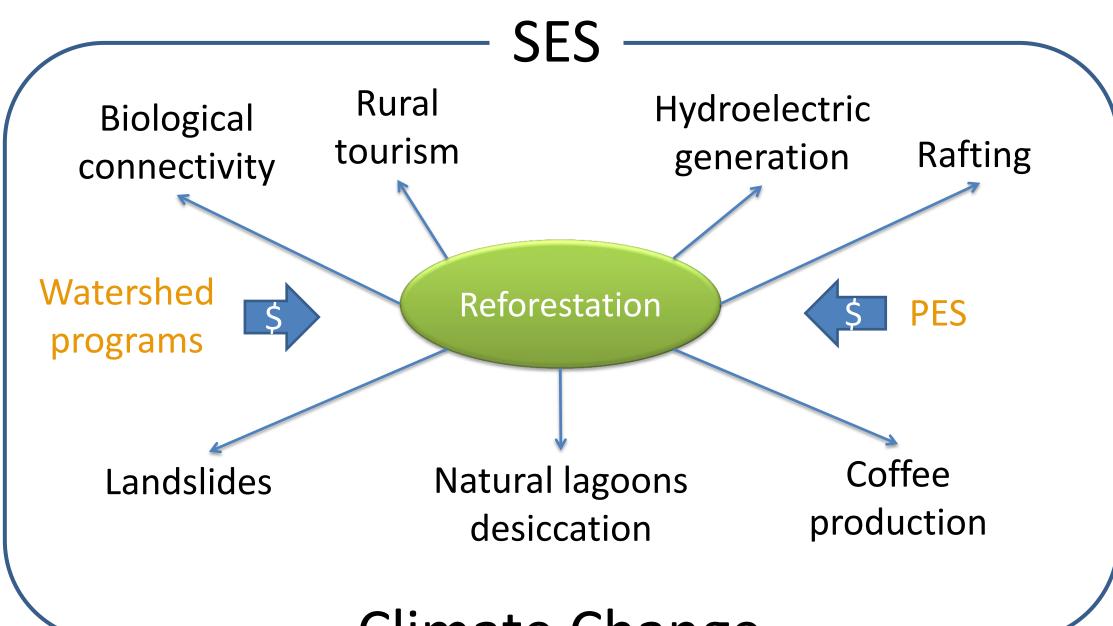


Figure 1. Location of Biological Subcorredor Balalaica in Costa Rica



Climate Change

A set of sustainability indicators was developed, accounting for the values and objectives of local stakeholders.

A series of indicators was proposed based on studies on the evaluation of reforestation initiatives and NRMS by López-Ridaura *et al.* (2002); Keulen *et al.* (2005); Feld *et al.* (2010); Astier *et al.* (2011); Le *et al.* (2012); Oudenhoven *et al.* (2012); and Le *et al.* (2014). The preselected indicators reflect four dimensions of sustainability - economic, ecological, social and cultural - in addition to being practical and easy to monitor.

In four workshops with stakeholders in different locations of Balalaica, reforesters made explicit the benefits they expect from their own initiatives, and linked them to the proposed indicators.

Then a set of indicators was developed on the potential of an initiative and on its performance, so as to synthetically account for observable parameters of importance with respect to the objectives of reforestation in Balalaica.

Table 1. Preselected indicators for evaluating/monitoring reforestation initiatives (**bold on potential**, underlined on performance)

11111	latives (bold oil pote	ittal, undernined on periormance)					
Dimension	Proposed indicator	Description					
	<u>Initial investment</u>	Amounts invested initially in tree planting					
	Annual investment	Amounts invested during 5 following years					
	<u>Net income</u>	Income generated by reforestation (thinning,					
Economic		firewood, touristic attraction)					
	Potential income	Increased value of reforested land					
	Market clarity	Level of planning and understanding about					
		selling reforestation products					
Ecological	Water and soil	Average on soil parameters: colour, leaf					
	<u>conservation</u>	cover, erosion, drainage					
	Tree growth & quality	A set of tree development parameters					
	Wildlife conservation	Planted trees providing a habitat for wildlife					
	Site-suitability of tree	Consistency among reforestation objectives,					
	species	species requirements, and site potential					
Social	Technical capacities	Skills obtained by the reforester through					
		experience, training, technical assistance					
	Associative capacities	Local organizational level of the reforester					
	Self-sufficiency	Independence towards provision of external					
		inputs for establishing and continuing the					
		initiative					
	Level of state support	Degree of fulfilment of the role of state					
		institutions					
	Local employment	Contribution of reforestation to local					
	<u>generation</u>	economy through job creation					
Cultural	<u>Cultural acceptance</u>	Planted trees belonging to local customs and provide benefits of common interest					

Table 2. Indicator - objective link up in the district of La Suiza

	Dimension														
Initiative's objective		Economic				Ecological			Social				Cultural		
		ΑI	NI	PI	MC	SC	TD	EW	SS	TC	OL	EID	SS	LE	LC
Capital formation	X	X	X	X	X	X	X			X	X				X
Ecological conservation	X	X					X	X	X	X			X		X
Water source protection	X	X				X	X		X	X	X		X	X	X
Food/family feed/wildlife	Х	X	X	X	X		X	X		X				X	
Timber production	X	X	X	X	X		X		X	X	X		X	X	
Recreation	Χ	Χ					X	X	X	Χ	X	Χ			X
Personal satisfaction	X	X					X	X		X	X	X			X
Resource diversification	Χ	X	X	X	X	X	X			X			X	X	X
Prevention of landslides and soil erosion	X	X					X		X	X			X		X
Prevention adverse effects to the ecosystem	X	X					X		X	X			X		X
To avoid chemical products	X	X					X			X					
Tourism	X	X					X			Χ					X

II: Initial investment; AI: Annual investment; NI: Net income; PI: Potential income; MC: Market clarity SC: Water & soil conservation; TD: Tree development; EW: Existing wildlife; SS: Site suitability; Technical capacities (TC); OL: Organizational level; External inputs dependence (EID); Level of state

support (SS); LE: Local employment generation

LC: Contribution to local culture

Results

EvaRefo was applied to six initiatives with different objectives: timber production, water conservation, ecological conservation, rural and scientific tourism, agroforestry, and PES. Reforesters were able to observe and measure different parameters with practical methods.








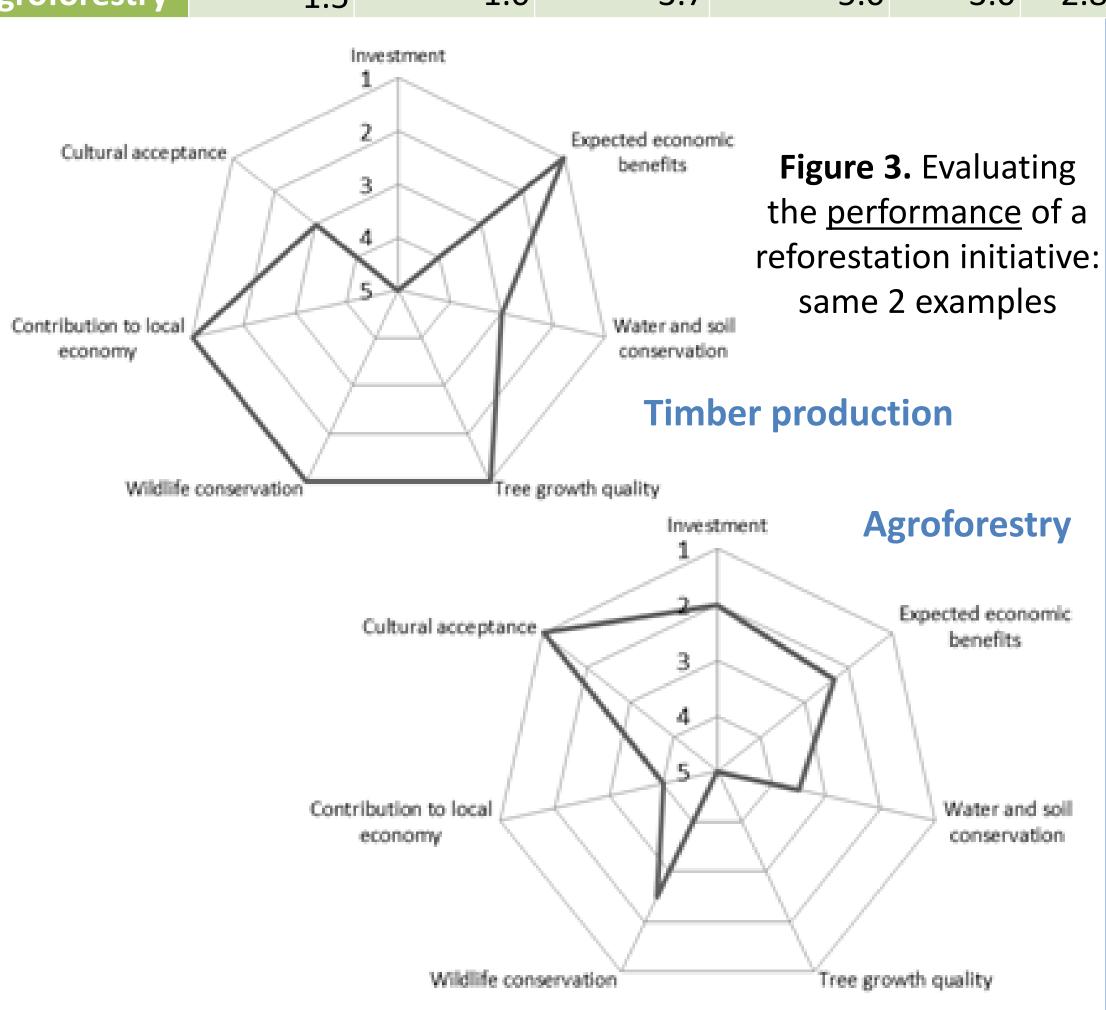






Table 3. Evaluating the **potential** of a reforestation initiative: 2 examples

Initiative's objective	Indicators on potentials										
	Site suitability	Associative capacities		Self- sufficiency	Market clarity	Mean					
Timber prod.	1.8	5.0	3.3	1.0	1.0	2.4					
Agroforestry	1.5	1.0	3.7	5.0	3.0	2.8					



Conclusions

EvaRefo is a practical assessment tool contributing to the science-society dialogue on the sustainability of reforestation initiatives. Still in its development and validation stage, it should be further tested in the field for its improvement. It has been designed to be transferable to other geographical locations, by simply adjusting the value scale and the parameters of evaluation. EvaRefo can help visualize production and conservation tradeoffs, allowing its user to deliberate the results according to his or her interests. At the same time, the tool allows results comparisons among reforestation initiatives with different objectives. The high level of participation and commitment shown by reforesters and other stakeholders (Mejia, 2014) demonstrates their keen interest in the future of their initiatives and in addressing challenges in an associative manner.

References

Astier, M.; Speelman, E.N.; López-Ridaura, S.; Masera, O.R.; Gonzalez-Esquivel, C.E. 2011. Sustainability indicators, alternative strategies and trade-offs in peasant agroecosystems:. International Journal of Agricultural Sustainability 9(3).

Feld, C.K.; Sousa, J.P.; da Silva, P.M.; Dawson, T.P. 2010. Indicators for biodiversity and ecosystem services: towards an improved framework for ecosystems assessment Biodiversity and Conservation 19(10).

Keulen, H.V.; van Ittersum, M.; Leffelaar, P. 2005. Multiscale methodological framework to derive criteria and indicators for sustainability evaluation of peasant natural resource

management systems. Environment, Development and Sustainability 7(1).

Le, H.D.; Smith, C.; Herbohn, J. 2014. What drives the success of reforestation projects in

tropical developing countries? Global Environmental Change 24.

Le, H.D.; Smith, C.; Herbohn, J.; Harrison, S. 2012. More than just trees: assessing reforestation success in tropical developing countries. Journal of Rural Studies 28(1).

López-Ridaura, S.; Masera, O.; Astier, M. 2002. Evaluating the sustainability of complex socioenvironmental systems. The MESMIS framework. Ecological Indicators 2(1).

Mejía, N. 2014. Sostenibilidad socioecológica de la reforestación y su aporte a la conservación del agua en Balalaica, Costa Rica: un análisis sistémico y participativo. Magister Scientiae en Manejo y Gestión Integral de Cuencas Hidrográficas. Turrialba, CR, CATIE. 74p.

Oudenhoven, A.P.; Petz, K.; Alkemade, R.; Hein, L.; de Groot, R.S. 2012. Framework for

systematic indicator selection to assess effects of land management on ecosystem services Ecological Indicators 21.