

Anthropogenic impact on macrobenthic communities and consequences for shorebirds in Northern France: a complex response

Céline Rolet, Nicolas Spilmont, Dominique Davoult, Eric Goberville, Christophe Luczak

▶ To cite this version:

Céline Rolet, Nicolas Spilmont, Dominique Davoult, Eric Goberville, Christophe Luczak. Anthropogenic impact on macrobenthic communities and consequences for shorebirds in Northern France: a complex response. Biological Conservation, 2015, 184, pp.396-404. 10.1016/j.biocon.2015.02.016. hal-01128368

HAL Id: hal-01128368

https://hal.science/hal-01128368

Submitted on 29 Sep 2015

HAL is a multi-disciplinary open access archive for the deposit and dissemination of scientific research documents, whether they are published or not. The documents may come from teaching and research institutions in France or abroad, or from public or private research centers. L'archive ouverte pluridisciplinaire **HAL**, est destinée au dépôt et à la diffusion de documents scientifiques de niveau recherche, publiés ou non, émanant des établissements d'enseignement et de recherche français ou étrangers, des laboratoires publics ou privés.

$\begin{smallmatrix} 1 & 2 & 3 & 4 & 5 & 6 & 7 & 8 & 9 & 10 & 11 & 21 & 31 & 44 & 51 & 64 & 64 & 71 & 84 & 144 & $	1 2 3	Anthropogenic impact on macrobenthic communities and consequences for shorebirds in Northern France: a complex response
	4 5	Céline Rolet ^{1,2,*} , Nicolas Spilmont ^{1,2,3} , Dominique Davoult ^{4,5} , Eric Goberville ^{1,2} , Christophe Luczak ^{2,6}
	6 7	¹ Université Lille 1, Station Marine, Laboratoire d'Océanologie et de Géosciences – UMR 8187 LOG, 28 avenue Foch, BP80, F-62930 Wimereux, France
	8 9	² CNRS, UMR 8187 LOG, Station Marine, 28 avenue Foch, BP80, F-62930 Wimereux, France
	10 11	³ Environmental Futures Research Institute and School of Environment, Griffith University, Gold Coast Campus, QLD 4222, Australia
	12 13	⁴ Sorbonne Universités, UPMC Univ Paris 6, UMR 7144 AD2M, Station Biologique de Roscoff, Place Georges Teissier, F-29680 Roscoff Cedex, France
	14 15	⁵ CNRS, UMR 7144 AD2M, Station Biologique de Roscoff, Place Georges Teissier, F-29680 Roscoff Cedex, France
	16 17	⁶ Université d'Artois, ESPE, Centre de Gravelines, 40 rue V. Hugo - BP 129, F-59820 Gravelines, France
	18	
	19	*corresponding author: celine.rolet@univ-lille1.fr
	20	Phone number: +33 (0) 321 99 29 42
	21 22	Submitted to Biological Conservation
	23 24 25 26 27 28 29	Number of references: 80 Number of figures: 4 Number of appendices: 3 Number of words in the abstract: 240 Number of words in the main text: 4826

Abstract

2 313 32

б

7 35

8 36

 Shorebird populations are declining worldwide due to the combined effect of climate change and anthropogenic forcing, the ongoing coastal urbanisation amplifying the alteration of their habitat in both rate and magnitude. By focusing on a highly anthropogenically-influenced region in Northern France, we studied the impact of a seawall construction on wintering shorebird populations through potential alterations in the abundance and availability of their food resources. We concurrently investigated changes in the spatial distribution of muddysand beach macrobenthic communities between two periods of contrasting anthropogenic impacts and examined year-to-year trends of wintering shorebirds. Our study reveals that the seawall construction led to a major spatial reorganisation of the macrobenthic communities with a drastic reduction of the muddy-sand community. However, no relation between macrobenthic changes and shorebird abundances was detected. Fluctuations in shorebird abundances appeared to be congruent with flyway population trends. This result suggests that the response of shorebirds to human-induced perturbations is much more complex than expected. While an assessment of potential disturbances induced by coastal engineering constructions is needed, the pathways by which alterations could propagate through an ecosystem are not linear and as such difficult to determine. Ecosystems appear as complex adaptive systems in which macroscopic dynamics emerge from non-linear interactions at entangled smaller/larger scales. Our results confirm that an in-depth knowledge of the local, regional and global factors that influence trends of shorebirds and their habitat use is essential for accurate and effective management and conservation strategies.

Keywords: shorebirds, macrobenthic communities, anthropogenic impact, coastal conservation, complexity

1. Introduction

The world's ocean shores, mainly dominated by sandy beaches (Schlacher et al., 2008), represent an important component in processing large quantities of organic material and recycling nutrients back to coastal waters (McLachlan and Brown, 2006). These zones also provide permanent or transitory habitats for many invertebrates (zooplankton, benthic macroand meiofauna and insects) and vertebrates (fishes, turtles and shorebirds) for reproduction, nurseries, migration or feeding (Schlacher et al., 2008; Defeo et al., 2009). In beach ecosystems, primary and secondary consumers, mostly represented by benthic organisms (Raffaelli and Hawkins, 1999), are consumed by top-predators such as shorebirds and fishes (Dugan et al., 2003; McLachlan and Brown, 2006).

Because of low food resources compared to estuarine and wetlands systems (Spruzen et al., 2008), sandy beaches are generally not considered as important feeding areas for shorebirds. Since coastal wetlands have become scarce (Hubbard and Dugan, 2003), some sandy beaches, especially those with muddy patches, may have become as attractive as estuaries and wetlands systems for foraging shorebirds (Burger et al., 1997; McLusky and Elliott, 2004; Van de Kam et al., 2004; Spruzen et al., 2008). However, previous studies have shown that birds are the most abundant and diverse vertebrate species encountered in these beaches (Burton, 2012). Buffer effect (Gill et al., 2001) and refuge during cold winter periods in north-western Europe (Camphuysen et al., 1996; Marzec and Luczak, 2005) have been suggested as potential factors influencing the use of these a priori low attractive habitats.

Beach areas provide a wide range of economical services for human settlements, development and local subsistence (Defeo et al., 2009). As a result, more than 60% of the world's population are currently living less than 60 km away from the sea (IPCC, 2007). Urbanisation is thus becoming increasingly important and the growing human pressure on beach ecosystems has significantly reduced both the number and the area of species habitats (Schlacher et al., 2008). Both engineering constructions (e.g. dykes, pipelines, harbours...) and recreational activities (e.g. swimming, camping, vehicles...) could induce drastic changes in the distribution, diversity and abundance of macrobenthic species (Lewis et al., 2003; Bertasi et al., 2007; Schlacher et al., 2008; Schlacher and Thompson, 2007, 2012). This human fingerprint could directly and indirectly influence shorebird species (Goss-Custard and Verboven, 1993) by disturbing their foraging behaviour (e.g. less time to feed; Thomas et al., 2003), their breeding success as well as their nesting behaviour (Lord et al., 1997, 2001). Global warming is another source of significant perturbation and climate-induced changes in the physiology, phenology and biogeography of species, leading sometimes to ecosystem reorganisations that have been already documented (Parmesan, 2006; Beaugrand et al., 2009; Luczak et al., 2012). Temperature is a cardinal factor governing changes in both biological and ecological systems from the individual to the community level (Goberville et al., 2014). Sea-level rise and extreme climatic events could alter marine habitats by modifying coastal landscapes and beach morphology (Harris et al., 2011).

Along the French coast of the Southern Bight of the North Sea, the "Hemmes de Marck" is the only major muddy-sand beach representing an attractive feeding area for shorebirds (Marzec and Luczak, 2005; Spilmont et al., 2009). However, the Calais harbour extension and a seawall construction in 1984 induced the destruction of two main habitats: a pond/marsh area and the aerial dunes as well as a high modification of the hydro-sedimentary dynamics and processes in this area (Richard et al., 1980; Hequette and Aernouts, 2010). In the present study, we investigated spatio-temporal changes in both muddy-sand beach communities and potential consequences on staging wintering shorebird populations. First, we compared the

spatial distribution of the macrobenthic communities between the year 1982 (i.e. two years before the harbour extension) and the year 2010 (i.e. 26 years later). We then evaluated yearto-year changes in shorebird abundances from 1980 to 2012 to identify a possible relationship with changes in their food resources (i.e. macrobenthic communities). Finally, we discussed the implementation of management plans for effective shorebird conservation strategies.

Highly impacted by anthropogenic activities, the French coast of the Southern Bight of the

6 106 7

3 104

4 105

5

101

1 102 2 103

2. Materials and methods

8 107 9 10

2.1. Study site

19

20

25 120

26 27 121

115

North Sea has three important harbours: Boulogne-sur-Mer (fishing activities), Calais 110 (passenger travels) and Dunkerque (freight transport), constructions which have caused a 15 111 decrease in habitat availability for many species (Richard et al., 1980). This part of the coast is mainly constituted by small estuarine areas and dissipative beaches (Rolet et al., 2014).

16 112 Among these dissipative beaches, "The Hemmes de Marck" beach, located less than 5 17 113 ¹⁸ 114

kilometres east from Calais harbour (Northern France; Fig. 1), is of great importance for wintering and staging shorebirds because of its broad intertidal zone (up to 1500 meters

width), its muddy-sand patches and its location on the East Atlantic flyway, a biogeographic

21 116 22 117 entity encompassing the Atlantic coasts of Europe (Greenland included) and West Africa 23 118

(Marzec and Luczak, 2005; Delany et al., 2009). The tidal regime is semi-diurnal and

macrotidal, the tidal range decreasing from 6.4 m in Calais to 5.6 m in Dunkerque (SHOM,

1968). Due to sand supply generated by the onshore migration and coastal welding of a

nearshore sand bank, this site is the only in significant accretion in the region (Reichmuth and Anthony, 2007; Hequette and Aernouts, 2010).

29 30 123 31

²⁴ 119

28 122

2.2. Sampling strategy

³² 124 33 125 34

36 127

Sampling was carried out in autumn 1982 and 2010. To avoid potential biases due to any sampling changes, we used the same sampling strategy in 2010 than in 1982. For both periods, 17 stations (with three replicates per station) were sampled. Samples were collected with a corer (1/40 m² down to a depth of 0.25 m) and washed through a 1 mm mesh sieve. After sieving, all samples were immediately fixed and preserved in an 8% formaldehyde-

37 128 38 129 39

126 35

seawater solution. At each station, one sediment core was sampled for granulometry analysis.

40 130

41

2.3. Laboratory work

46 134

48

49

53

56 57

61 62

63 64 65

In the laboratory, the sieved samples were sorted and macrobenthic organisms were counted and identified to the species level, except for Oligochaetes, Nematodes and some damaged amphipods (which represent 1% and 2% of the total abundance in both 1982 and 2010). Faunal densities were expressed as the number of individuals per m² (ind.m⁻²).

47 Biomass was determined as ash free dry weight (g of AFDW.m⁻² after 6h drying at 520°C) for 135 each station (ICES, 1986). Granulometry was analysed by dry sieving through a nested series 136 of sieves with mesh sizes decreasing from 5 to 0.05 mm. Sediment grain size was grouped 50 137

into six categories according to the Larsonneur classification (1977): mud (< 0.05 mm), fine sands (≥ 0.05 -0.2 mm), medium sands (≥ 0.2 -0.5 mm), coarse sands (≥ 0.5 -2 mm), fine

gravels ($\geq 2-5$ mm) and coarse gravels ($\geq 5-20$ mm).

140 54 55 141

51 138 ⁵² 139

2.4. Statistical analysis and mapping of macrobenthic communities

For each sampling year (1982 and 2010), macrobenthic assemblages were identified following the methods recommended by Clarke and Warwick (2001). Average agglomerative clustering and non-metric multidimensional scaling (MDS) analyses were computed on Bray-

Curtis similarity matrices after 4th root transformation of species abundances to moderate the 145 influence of dominant species (Clarke and Warwick, 2001). ANOSIM randomisation test 1 146 2 147 (Clarke and Green, 1988) was performed to test the statistical significance of the groups 148 obtained from the previous classification within each year. Discriminating species, which 149 significantly (p < 0.05) contributed to segregate the different groups, were identified using the 6 150 similarity percentage routine (SIMPER). A non-parametric (permutational; 999 permutations) 7 151 multivariate analysis of variance (PERMANOVA; Anderson, 2001) was used to test 152 hypothesis about macrobenthic assemblage differences between the two sampling years (1982) 153 and 2010). All analyses were performed with the Plymouth Routines in Multivariate Research 11 154 (PRIMER®) software version v6 (Clarke and Gorley, 2006). Macrobenthic communities identified by multivariate analyses (cluster and MDS) were then combined with the 'Direct 12 155 ¹³ 156 Field Observation' (DFO) method proposed by Godet et al. (2009) and habitats were 157 determined using the EUNIS classification (Davies et al., 2004; Connor et al., 2004). The 158 158 different habitats obtained were then mapped in both 1982 and 2010, using aerial photographs (© Ortho Littorale 2000) coupled with a Geographic Information System (ArcGIS 10[®]). From 17 159 this mapping and for both years, surfaces of each macrobenthic communities were calculated 18 160 161 based on the beach surface during low waters of spring tides. Mann-Whitney-Wilcoxon and 162 Kruskall-Wallis tests (Zar, 2014) were respectively used to test temporal (1982 versus 2010) 163 and spatial (within 1982 and 2010) differences (p < 0.05) in densities, biomasses and species 23 164 richness for each macrobenthic community.

2.5. Long-term changes in shorebird populations

3

5

10

14

19

20

21

22

24 25 165

26 27 166

28 167

29

30 31 169

34

35

39 176

40

41 42 178

43 44 179

46 181

47 182

48

52

53 54

55

63 64 65 168

172

173 36 37 174

177

32 170

³³ 171

38 175

45 180

183 49 50 184

186

187

51 185

56 188

57 189 58 190

Changes in coastal shorebird abundances in the studied area were investigated using data from annual reports of the wintering shorebirds monitoring programme (mid-January counts) conducted from 1980 to 2012 (except in 2006 and 2007) in the context of the European wetland bird survey (Wetlands International; Mahéo, 1980 to 2012). Because rare species may reflect stochastic sampling effects (Poos and Jackson, 2012), decrease the signal-to-noise ratio (Borcard et al., 2011) and cause analytical issues (Legendre and Legendre, 2012), only shorebirds with a presence > 2% over the period 1980-2012 were selected (99% of the total abundance; supplementary material appendix A; in bold). This procedure allowed the selection of 5 species: Red knot Calidris canutus islandica, Sanderling Calidris alba, Dunlin Calidris alpina, Oystercatcher Haematopus ostralegus and Grey plover Pluvialis squatarola (supplementary material appendix A; in bold). Since species abundance data (number of shorebirds counted during the period) exhibited skewed distributions, data were logtransformed before performing further analysis (Jolliffe, 2005).

To extract major long-term changes in both the abundance and composition of coastal shorebird populations in the "Hemmes de Marck" beach from 1980 to 2012, a standardised principal component analysis (PCA for table with missing data; Bouvier, 1977) was performed on the correlation matrix (30 years \times 5 species) and the first two principal components were retained for further examination. This approach allowed in a single analysis (1) the characterisation of the main long-term pattern in species, (2) the examination of synchronicity (the correlation between each species and the principal components) and (3) the detection of potential temporal discontinuity (Legendre and Legendre, 2012).

As a complement, individual species trends were tested using a non-parametric Spearman rank correlation (ρ) between observations and time. Significance was evaluated with 1000 permutations (Legendre and Legendre, 2012). Analyses were performed with the "trend.test" function of the R package "Pastecs" (Grosjean and Ibanez, 2002).

2.6. Shorebirds spatial distribution

192 To identify feeding areas of shorebirds in the tidal flat, the study area was visited 10 times ₄ 193 during January following macrobenthos sampling (i.e. 1983 and 2011) at low tide +/- 2h. 5 194 During each visit, all the feeding birds were mapped. Birds were observed through a 40x 195 (Kowa TS-1 in 1983) and 20-60x zoom (Leica apo-televid in 2011) by a single observer from 196 a vantage point 50-1000 m from the birds, and level with or above it.

The synthesis of the feeding areas data were mapped for both 1983 and 2011 winter periods using the mapping software ArcGIS 10[®] and overlaid on macrobenthic data independently obtained.

3. Results

191

1 2

3

7

8 9 197

10 11 198

15 16 201

17 202

18 19

20

26

27

203

24 206 25 207

208

209 28 29 30 210

31 211 32 212

³³ 213

38 216 39 217

⁴⁰ 218

45 221 46 222

219

220

225 51

52 226 53

54 227

230

41

42 43

44

47 223

48 49 224

50

55 56 228

57 229

58

63 64 65 214

34

35 36 37 215

12 199 13 14 200

> 3.1. Distribution of macrobenthic communities before the harbour extension (in 1982)

Three macrobenthic assemblages were distinguished in 1982 by the cluster and MDS analyses (MDS stress 0.13; ANOSIM 0.78; p < 0.001; supplementary material appendix B.1).

The first assemblage was the Polychaetes/Bivalves community dominated by muddy-sand (A2.24 according to the EUNIS classification). Located in the upper intertidal part of the entire study site and in the mid shore in the centre of the study area (in yellow; Fig. 2a), this community covered 4.72 km² of the intertidal area in 1982 (Table 1). It was dominated by the amphipod Corophium arenarium (68%) and the gastropod Peringia ulvae (28%).

The second community was located in the mid shore (in blue; Fig. 2a), covered 3.53 km² of the studied beach (Table 1) and corresponded to the Amphipods and Scolelepis spp. in littoral medium-fine sand community (A2.223). The main species were the isopods Eurydice spp. (28%), the amphipods Bathyporeia spp. (19%) and the polychaete Scolelepis squamata (8%).

The third assemblage, the Polychaetes/Amphipods dominated fine sand shores community (A2.23), was located in the lower shore of the study site (in green; Fig. 2a) and covered a surface of 8.14 km² (Table 1). It was dominated by the amphipods *Bathyporeia spp.* (15%), Haustorius arenarius (17%) and Urothoe brevicornis (9%), and the polychaete Nephtys *cirrosa* (5%).

These three macrobenthic communities had similar densities and biomasses (Table 1). After application of a Kruskall-Wallis test (threshold p < 0.05), we only detected a significant difference between sandy community species richness (A2.23; 9.0 ± 3.2 species; Table 1) and muddy-sand community species richness (A2.24; 4.7 ± 1.9 species; Table 1).

The strandline (A2.21), located along the dunes, was determined using the DFO method as no benthic sampling was performed in this area (in orange; Fig. 2a). This community covered an area of 0.26 km² (Table 1).

Distribution of macrobenthic communities 28 years later (in 2010) *3.2.*

While the cluster and MDS analyses applied for data sampled in 2010 revealed the same EUNIS communities as those identified in 1982 (i.e. A2.24, A2.223 and A2.23; MDS stress 0.12; ANOSIM 0.53; p < 0.001; supplementary material appendix B.2), the multivariate

analysis performed on macrobenthic assemblages displayed a significant effect of years (PERMANOVA: Pseudo-F = 2.3214; p < 0.05).

231

1 232 2

3 233 234

235

6 236

7 8 237

9 10 238

12

13 14 241

17 244

18 19 245

23 24 249

25

26 27 251

30 254

31 32 255

35 36 258

37 38 259

39

40

45

46

50

51 52 270

55 273

56

57 58 ₅₉ 275

61 62

63 64 65

¹¹ 239

15 242 16 243

20 246

21 247

²² 248

250

28 252 ²⁹ 253

33 256

34 257

260

261 41

42 262 43 263

⁴⁴ 264

47 266 48 267

 49 268

53 271

54 272

60 276

274

269

265

240

Indeed, the Polychaetes/Amphipods dominated fine sand community appeared more dispersed in the MDS than 28 years before (supplementary material appendix B.2). Similar patterns were found, but to a lesser extent, for the Amphipods and Scolelepis spp. in littoral medium-fine sand community. While the dominant species in each community were the same, densities, biomasses and the distribution of communities were highly modified.

The Polychaetes/Bivalves dominated muddy-sand community (in yellow) showed higher densities in 2010 (Mann-Whitney-Wilcoxon test, p < 0.05; Table 1) and its biomass increased by a factor of 7 between 1982 and 2010, due to high densities of both *Peringia ulvae* and Corophium arenarium (80% and 14% of the total abundance, respectively). Densities and biomasses were significantly higher in this muddy-sand community than in the two other sandy communities identified in 2010 (Kruskall-Wallis test, p < 0.05). The amphipod Bathyporeia pilosa (42%), the polychaete Pygospio elegans (23%) and the isopods Eurydice spp. (10%) dominated the Amphipods and Scolelepis spp. in littoral medium-fine sand community (in blue). The Polychaetes/Amphipods dominated fine sand shores community (in green) was dominated by the polychaetes Scolelepis squamata and Nephtys cirrosa (29% of the total abundance), the crustaceans *Eurydice spp.* (15%) and *Bathyporeia pelagica* (6%).

A major spatial reorganisation of benthic communities occurred between 1982 and 2010 (Fig. 2): the muddy-sand community dominated by Polychaetes and Bivalves lost 56% of its surface (2.08 km² in 2010 versus 4.72 km² in 1982) whereas coverages of other communities increased (65% for the strandline, 55% for the Amphipods and Scolelepis spp. in littoral medium-fine sand community and 7% for the Polychaetes/Amphipods dominated fine sand shores community; Table 1). The muddy-sand community disappeared, firstly from the western part of the studied area, replaced by the Polychaetes/Amphipods dominated fine sand shores community, and secondly from the highest tidal levels replaced by the strandline and the Amphipods and Scolelepis spp. in littoral medium-fine sand community.

3.3. Long-term changes in shorebird abundances

Year-to-year changes in the first principal component (PC1; 41% of the total variability) of the PCA applied on shorebird abundances showed low values (mostly negative) of the component from 1980 to the mid-90's, followed by a rapid increase in the trend and relatively high values (mostly positive) from 1996 until 2012 (Fig. 3a). Examination of the first eigenvector indicated that Sanderling (Calidris alba), Oystercatcher (Haematopus ostralegus) and, to a lesser extent, Red knot (Calidris canatus islandica) were positively correlated to the PC1 (Fig. 3b), suggesting an increase in their abundances. In contrast, Grey ployer (*Pluvialis* squatarola) and Dunlin (Calidris alpina) were negatively correlated to this component (Fig. 3b), indicating a decline in their abundances over the last 30 years. The second principal component (PC2; 27% of the total variability) appeared more affected by episodic events and no major trend was detected (supplementary material appendix C.1). Long-term changes in the PC2 showed low values of the component from 1980 to the mid-90's, followed by an alternation between positive and negative values. Examination of the second eigenvector indicated that Red knot and Dunlin predominantly contributed to changes, revealing a significant reduction in their abundances in 1998-1999 and 2003-2004 (supplementary material appendix C.2).

Looking at each species trend for the period 1980-2012, Red knot, Sanderling and Oystercatcher abundances significantly increased (Spearman rank correlation ρ of 0.35 (p <

277 0.05), 0.56 (p < 0.01) and 0.42 (p < 0.05), respectively; Fig. 4a-c), while Grey plover 1 278 significantly decreased ($\rho = -0.50$, p < 0.005; Fig. 4d). No significant trend was noted for 279 Dunlin (Fig. 4e) and the total shorebird abundances (Fig. 4f). Looking at each species trend 280 before and after 1997 (i.e. change detected by examination of the first principal component; Fig. 3a), Sanderling was the only species with a significant increasing trend ($\rho = 0.41$, p < 5 281 282 0.05) between 1980 and 1996 (Fig. 4b). No significant trend was observed for the 1997-2012 283 period.

3.4. Associations between shorebirds and macrobenthic communities

For the two years, feeding shorebirds were located in the high and mid shore in the centre of the study area (Fig. 2). They were also found in the high shore of the western part of the beach in 1982 (Fig. 2a).

In 1982, 56% of the area used by shorebirds was located in the muddy-sand community dominated by Polychaetes and Bivalves, 31% in the Amphipods and Scolelepis spp. in littoral medium-fine sand community, 11% in the fine sand community dominated by Polychaetes and Amphipods and only 2% in the strandline.

In 2010, concurrent with changes in macrobenthic communities (i.e. in densities, biomasses and spatial distribution), our results revealed changes in shorebird feeding zones (Fig. 2b): 48% of the feeding area was located in the muddy-sand community dominated by Polychaetes and Bivalves, 51% in the Amphipods and Scolelepis spp. in littoral medium-fine sand community and 1% in the strandline. No bird was observed feeding or foraging in the fine sand community dominated by Polychaetes and Amphipods.

4. Discussion

2

3

4

6

7

8 9 284

10

17 289

18

19 20 291

21 22 292

25 295

26 27 296

29 30 298

31 32 299

33 300

34 301

35

39

40

44 309

45

46 47

48

52

53 54 316

55

60 61 62

63 64 65

36 302 37 303

³⁸ 304

43 308

305

306 41 42 307

310

311

49 312 50 313

⁵¹ 314

56 317 57

58 318 59 319

315

23 293

 24 294

28 297

12 285

13 286

14 287 15 16 288

290

In a preliminary study of the potential impact of the Calais harbour extension, Richard et al. (1980) speculated on a spatial modification of sediment characteristics with a huge reduction in muddy sediments. This predicted reduction occurred rapidly (Luczak and Dewarumez, pers. obs.). However, this anthropogenic forcing does not appear to influence all the regions of the French coast of the Southern Bight of the North Sea. For instance, the Gravelines beach, located 10 kilometres east from the Hemmes de Marck and characterised by the same four macrobenthic communities as those determined in our study site (Rolet et al., 2014), was not consistently impacted over the period 1978-2013 (Dewarumez, 1978 to 2013). This statement raised the following questions: Did the harbour extension influence the distribution of macrobenthic communities in the Hemmes de Marck beach? Did this anthropogenic perturbation propagate through the food web to influence top-predators such as wintering shorebirds?

The first hypothesis was supported by analyses that the harbour extension led to a drastic reduction in the muddy-sand community and a spatial reorganisation of macrobenthic communities. However, the second hypothesis was partially supported. No direct causal relation between food availability and changes in shorebird abundances was detected. Ecological processes that influence shorebird populations appear more complex than expected.

4.1. Changes in the spatial distribution of intertidal macrobenthic communities

Substantial changes in the spatial distribution of macrobenthic communities were detected in the "Hemmes de Marck" beach between 1982 and 2010. In 1982, before the Calais harbour

320 extension and the seawall construction (in 1984), a muddy-sand community dominated by Polychaetes and Bivalves, occupied the major part of the intertidal area, whereas between 1 321 2 322 1982 and 2010, the Amphipods and Scolelepis spp. in littoral medium-fine sand community 323 nearly doubled its surface. Hequette and Aernouts (2010) recently suggested an influence of 324 the Calais harbour wall on both the shoreline dynamic and the sedimentary environment in the 6 325 beach east of Calais. While mud constituted 12% of the sediment in this area in 1982, it only 326 represented 0.03% in 2010. These changes in sediment grain size induced a spatial 327 reorganisation and a turn-over in macrobenthic fauna: species living in muddy-sand sediment 328 disappeared from the eastern and western parts of the area (i.e. Corophium arenarium and 11 329 Pygospio elegans) and were replaced by sand affinity species (i.e. Scolelepis squamata and Nephtys cirrosa) or opportunistic species such as Oligochaeta and Nematoda. This result is in 12 330 13 331 accordance with Ahn and Choi (1998) who observed an increase in coarse sediments and a 332 shift in species dominance in an intertidal sandflat on the west coast of Korea after a seawall construction. At the same time, the surface of the littoral medium-fine sand community 333 17 334 dominated by Amphipods and Scolelepis spp. increased by 56% in surface area and its faunal composition appeared more heterogeneous in 2010 than in 1982. This pattern is the 18 335 336 consequence of an ecosystem reorganisation which is characteristic of a complex adaptive 337 system (Levin, 1999; Frontier et al., 2008). Our study suggests that the seawall construction caused major changes in hydrological conditions and sedimentary composition that directly 338 23 339 impacted the spatial distribution of macrobenthic communities in the "Hemmes de Marck" 24 340 beach. Such alteration, by propagation through the food web, should be expected to influence 341 higher trophic levels (e.g. fishes, shorebirds; Van de Kam et al., 2004).

3

4

5

7

9

10

14

15

19

20

21

22

25

26 27

28

29 30 31 344

34

35

36 37 349

39 40 351

41

46 356

47

48

51

54

55 56 363

59 366

60 61 62

63 64 65

52 360 53 361

57 364 58 365

342

343

32 345

33 346

38 350

347

348

352

353 43

357

358 49 50 359

362

44 354 45 355

Long-term changes in shorebird abundances and interactions with *4*.2. macrobenthic communities

While a patent influence of the seawall construction was observed on macrobenthic species, leading to a spatial reorganisation of these communities, no major change in overall shorebird abundances was detected. Total shorebird abundances remained stable (approximately 1000 shorebirds; mean 1045 ± 504), but with higher fluctuations post-1997. During the period 1982-2010, the trends in wintering shorebird abundances matched with those observed at larger scales at the species level (Delany et al., 2009; Wetlands International, 2014).

Since the last decade, the study site has hosted increasingly important Knot numbers. Even if no fluctuation with any clear trend was measured on long-term at the global flying population (Wetlands International, 2014), recent increases in Red knot were also observed in the U.K and the Netherlands over the ten seasons prior to 2006-2007 (Thaxter et al., 2010; Hornman et al., 2011; Balmer et al., 2013). Macoma balthica, Cerastoderma edule and Peringia ulvae are the mollusc species that dominate the diet of the Knot across Western Europe (Quaintenne et al., 2010). Peringia ulvae appeared particularly abundant in the muddy-sand community (A2.24) and might therefore represent a safe and predictable stock for this molluscivore shorebird (Quaintenne et al., 2013).

Trends observed for Dunlin, Grey plover and Sanderling in the study site were congruent with the pattern observed at the global flyway populations (Wetlands International, 2014). We stress that the rise of Sanderling is locally related to the spatial extension of the "Amphipods and Scolelepis spp. in littoral-medium fine sand community" (+55% between 1982 and 2010). This benthic community hosted a higher number of shorebirds in 2010 (+32%) and provided an important food resource for this shorebird species: e.g. Bathyporeia spp. and Scolelepis squamata (Smit & Wolf, 1981; Vanermen et al., 2009). This pattern is the synergistic result of a cross-scale interaction (Frontier et al., 2008): a local evolution of macrobenthic communities that turns out to be a huge food resource area in the context of an overall increase in the Sanderling flyway population. A closer examination of time series of Grey plover revealed an evolution similar to that observed in U.K.: wintering number increased from the 1980's to the mid-90's and has since declined. At a larger spatial scale, it remains unclear whether these changes reflect a large-scale redistribution in response to climate change (Maclean et al., 2008) or a population decline (Delany et al., 2009).

367

368
 369

5 371 6 372

375

12 376 13 377

380

385

14 378

¹⁵ 379

19 382 20 383

16

17 380 18 381

²¹ 384

22

23 385 24 386

2526387

27 388

²⁸ 389

29 30 390

30 390 31 391

34

35

36

³⁹ 398

40 41 399

42

43

47 404

48 49

32 392

33 393

37 39638 397

394

395

400

50 405 51 406

52 407

53 408

57 411 58 412

⁵⁴ 409

55 409 56 410

⁵⁹ 413

60 61 62

63 64 65

44 401

45 402 46 403

³ 370

4

6 372 7 373

8 9 374

10

While a long-term decline in Oystercatcher occurred at the flyway population at large scale (-1.6% *p.a.* 1983-2007; Wetlands International, 2014), a significant increase in this species occurred during the overall period in the "Hemmes de Marck" beach. This feature may be related to fluctuations among regions (Austin et al., 2000). As part of a refuge zone in Northern France (Marzec and Luczak, 2005), the "Hemmes de Marck" beach holds a substantial number of wintering Eurasian Oystercatcher during severe winter conditions (Camphuysen et al., 1996) as observed in 1996/1997 (Marzec and Luczak, 2005). Biogeographic movements in response to cold weather appear an important climate-related driving force behind interannual changes at this site scale (Maclean et al., 2008) with a longer-time consistent change that could be explained by a buffer effect at a regional scale (Gill et al., 2001; Marzec and Luczak, 2005; Maclean et al., 2008; Dolman, 2012). In this context, mussel cultivation close to the "Hemmes de Marck" beach might be an attractive factor for this species (Goss-Custard, 1996; Caldow et al., 2003; Roycroft et al., 2004).

In our study, we did not detect an immediate response of shorebirds to modifications in macrobenthic communities. The distribution and availability of food resources did not appear to be the main driver of shorebird populations during the period 1980-2012 in our study site, i.e. at a local spatial scale. However, our results revealed a major modification in shorebird abundances *circa* 1996-1997, a change already observed at larger spatial scale for Grey plover, Oystercatcher and Knot. A concomitant abrupt change in the mid-90's has already been observed in both terrestrial and marine realms: e.g. short-distance migratory raptors at the European scale (Jaffré et al., 2013), trophic network in the Northeast Atlantic from zooplankton to Balearic Shearwater (*Puffinus mauretanicus*; Luczak et al., 2011), or a pronounced abrupt change in the North Sea ecosystem from sea to land with respect to larvae and adults swimming crabs and one of their main predator, lesser black-backed Gull (*Larus fuscus graelsii*; Luczak et al., 2012, 2013; Schwemmer et al., 2013).

These patterns of synchronous pulsed short-period modification exhibit a close parallelism with large scale climate-induced temperature events (Reid and Beaugrand, 2012; Goberville et al., 2014). Even if not noticed by the authors, this sudden change appeared in the Community Temperature Index (CTI) calculated on shorebird assemblages wintering in France (Godet et al., 2011; see their Fig. 1a), suggesting not a gradual, but an abrupt shift northwards in wintering areas (Maclean et al., 2008).

A major question remains however unanswered: why the cascading effect of anthropogenic perturbation did not impact wintering shorebirds? Food usually appears to be the main factor driving the distribution of shorebirds, and a general relationship between the density of birds in an intertidal area and the amount of food available for a given species exists (Prater, 1981). In the Mont-Saint-Michel bay, of prime importance for wintering shorebirds in France, Eybert et al. (2003) showed that the decrease in four shorebird species (Oystercatcher, Dunlin, Red knot and Bar-tailed godwit (*Limosa lapponica*)), was related to both a reduction in their preferred preys and an increase in human disturbances (mussel and oyster farming). In the bay of Seine, the reduction by 20% of the mudflat area induced by the

"Le Havre" harbour extension could have influenced the mortality and body condition of some shorebird species including Dunlins and Oystercatchers (Durell et al., 2005). Here, the temporal stability in wintering bird number before/after disturbance, combined with a slight modification in the spatial occupation by foraging shorebirds, suggested that (i) before perturbation, the carrying capacity of the site was far from being reached, and (ii) the lower food resource threshold has not been attained. In consequence, shorebird abundances in the "Hemmes de Marck" beach did not appear affected by the Calais harbour extension.

4.3. Implications for management and conservation

Our results revealed that changes in high trophic level species at a local scale are not necessarily a consequence of bottom-up effects propagating through a food web. Despite drastic changes in macrobenthic communities, shorebird abundances in the "Hemmes de Marck" beach appear more related to large-scale species trends (Maclean et al., 2008; Godet et al., 2011). These results highlight the need to assess the extent to which wintering shorebird assemblages could be impacted by the conjunction of local, regional and global influences.

If future constructions are planned on coastal environments, some caution would be required to alleviate potential consequences on intertidal areas and its benthic fauna. As we showed, some direct consequences might be anticipated (e.g. changes in macrobenthic communities). However, post-development consequences at the food web level (e.g. on toppredators) appear harder or even impossible to predict accurately because of the multiple nonlinear interactions at entangled smaller/larger spatio-temporal scales (Levin, 1998, 2003; Frontier et al., 2008).

Acknowledgments

414

417

418 5 6 419

421

423

428

22 430

23 431

²⁴ 432

433

15 425 16 426

7 420

10 11 422

12

13 14 424

17 427

18 19

20 21 429

25

26 27 434

28 29 435

30 31 436

33 438

34

35

38 442

39 40 443

63 64 65

32 437

36 440 37 441

439

1 415 ² 416

> This work was carried out in the framework of the MACROFONE programme funded by the region Nord - Pas-de-Calais and FRB. The authors are grateful to the Groupe Ornithologique et Naturaliste du Nord – Pas-de-Calais (GON) for providing shorebirds data and to J.M. Dewarumez, C. Maillard, J. Prygiel, J. Orange, D. Menu, V. Serreau, T. Luczak and M. Jaffré for their help during benthic sampling. We are also grateful to the handling editor Vincent Devictor and to the two anonymous referees for their helpful comments and suggestions, which improved this paper.

References

1 2 445

444

- Ahn, I.Y., Choi, J.W., 1998. Macrobenthic communities impacted by anthropogenic activities
- in an intertidal sand flat on the west coast (Yellow Sea) of Korea. Mar. Pollut. Bull. 36, 808-
- 5 447 817. http://dx.doi.org/10.1016/s0025-326x(98)00061-7.
- Anderson, M.J., 2001. A new method for non-parametric multivariate analysis of variance.
- 8 449 Austral Ecol. 26, 32-46. http://dx.doi.org/10.1111/j.1442-9993.2001.01070.pp.x.
- 9 10 450 Austin, G.E., Peachell, I., Reyhfisch, M.M., 2000. Regional indexing of waders in Britain.
- 11 451 Bird Study 47, 352-371. http://dx.doi.org/10.1080/00063650009461195.
- 12

43

47

55

62

- Balmer, D.E, Gillings, E., Caffrey, B., Swann, B., Downie, I., Fuller, B., 2013. Birds Atlas
- 14 453 2007-11: the breeding and wintering birds of Britain and Ireland. BTO books, Thetford.
- Beaugrand, G., Luczak, C., Edwards, M., 2009. Rapid biogeographical plankton shifts in the
- ¹⁷ 455 North Atlantic Ocean. Glob. Change Biol. 15, 1790-1803. http://dx.doi.org/10.1111/j.1365-
- ¹⁸
 ₁₉
 ⁴⁵⁶
 ^{2486.2009.01848.x}.
- ²⁰ 457 Bertasi, F., Colangelo, M.A., Abbiati, M., Ceccherelli, V.U., 2007. Effects of an artificial
- protection structure on the sandy shore macrofaunal community: the special case of Lido di
- Dante (Northern Adriatic Sea). Hydrobiologia 586, 277–290.
- 24 460 http://dx.doi.org/10.1007/s10750-007-0701-y. 25
- Borcard, D., Gillet, F., Legendre, P., 2011. Numerical Ecology with R. Springer, New York.
- Bouvier, A., 1977. Programme ACPM. Analyse des composantes principales avec données
- 29 463 manquantes. CNRA. Laboratoire de biométrie. Document 77, 17.
- Burger, J., Niles, L., Clark, K.E., 1997. Importance of beach, mudflat and marsh habitats to
- migrant shorebirds on Delaware Bay. Biol. Conserv. 79, 283-292.
- 33 466 http://dx.doi.org/10.1016/s0006-3207(96)00077-8.
- 35 467 Burton, N.H.K., 2012. Avian habitat use on the non-estuarine intertidal coast, In Birds and
- habitat: relationships in Changing Landscapes. ed. R.J. Fuller, pp. 334-351. Cambridge Press
- 37 469 University, Cambridge.
- Caldow, R.W.G., Beadman, H.A., S. McGrorty, M.J.K., Goss-Custard, J.D., Mould, K.,
- Wilson, A., 2003. Effects of intertidal mussel cultivation on bird assemblages. Mar. Ecol.
- ⁻⁻₄₂ 472 Prog. Ser. 259, 173-183. http://dx.doi.org/10.3354/meps259173.
- ²³ 473 Camphuysen, C.J., Ens, B.J., Heg, D., Hulscher, J.B., Meer, J.v.d., Smit, C.J., 1996.
- 45 474 Oystercatcher *Haematopus ostralegus* winter mortality in The Netherlands: the effect of
- severe weather and food supply. Ardea 84, 469-492.
- 48 476 Clarke, K.R., Green, R.H., 1988. Statistical design and analysis for a 'biological effects' study.
- 49 477 Mar. Ecol. Prog. Ser. 46, 213-226.
- 51 478 Clarke, K.R., Warwick R.M., 2001. Change in marine communities: an approach to statistical
- 52 479 analysis and interpretation, 2nd edition. PRIMER-E, Plymouth.
- 54 480 Clarke, K.R, Gorley, R.N., 2006. PRIMER v6: User Manual/Tutorial. PRIMER-E, Plymouth.
- 56 481 Connor, D.W., Allen, J.H., Golding, N., Howell, K.L., Lieberknecht, L.M., Northen, K.O.,
- Reker, J.B., 2004. Marine Habitat Classification for Britain and Ireland. Version 04.05,
- 58 JNCC, Peterborough.
- Davies, C.E., Moss, D., Hill, M.O., 2004. EUNIS habitat classification revised 2004.

- Defeo, O., McLachlan, A., Schoeman, D.S., Schlacher, T.A., Dugan, J., Jones, A., Lastra, M.,
- 1 486 Scapini, F., 2009. Threats to sandy beach ecosystems: A review. Estuar. Coast. Shelf Sci. 81,
- ² 487 1-12. http://dx.doi.org/10.1016/j.ecss.2008.09.022.
- 4 488 Delany, S., Scott, D., Dodman, T., Stroud, D.A., 2009. An atlas of Waders Populations in
- ⁵ 489 Africa and Western Eurasia. Wetlands International, Wageningen.
- ⁷ 490 Dewarumez, J.M., 1978 2013. Chapitre VII: le domaine benthique intertidal. In surveillance
- ⁸ 491 écologique et halieutique site de Gravelines. (35 annual reports). IFREMER, Station Marine
- de Wimereux et Institut Pasteur de Lille.
- Dolman, P., 2012. Mechanisms and processes underlying landscape structure effects on bird
- populations, In Birds and habitat: relationships in changing landscapes. ed. R.J. Fuller, pp. 93-
- 14 495 124. Cambridge Press University, Cambridge.
- Dugan, J.E., Hubbard, D.M., McCrary, M.D., Pierson, M.O., 2003. The response of
- macrofauna communities and shorebirds to macrophyte wrack subsidies on exposed sandy
- beaches of southern California. Estuar. Coast. Shelf Sci. 58, 25-40.
- ¹⁹ 20 http://dx.doi.org/10.1016/s0272-7714(03)00045-3.
- ²¹ 500 Durell, S.E.A., Stillman, R.A., Triplet, P., Aulert, C., Ono, D., Bouchet, A., Duhamel, S.,
- Mayot, S., Goss-Custard, J.D., 2005. Modelling the efficacy of proposed mitigation areas for
- shorebirds: a case study on the Seine estuary, France. Biol. Conserv. 123, 67-77.
- 25 503 http://dx.doi.org/10.1016/j.biocon.2004.10.009.
- Eybert, M.-C., Geslin, T., Questiau, S., Feunteun, E., 2003. Shorebird community variations
- 28 505 indicative of a general perturbation in the Mont-Saint-Michel bay (France). Comptes Rendus
- ²⁹ 506 Biologies 326, Supplement 1, 140-147.
- Frontier, S., Pichod-Viale, D., Leprêtre, A., Davoult, D., Luczak, C., 2008. Ecosystèmes;
- 32 508 Structure, Fonctionnement, Evolution. Dunod, Paris.
- 34 509 Gill, J.A., Norris, K., Potts, P.M., Gunnarsson, T.G., Atkinson, P.W., Sutherland, W.J., 2001.
- The buffer effect and large-scale population regulation in migratory birds. Nature 412, 436-
- 36 511 438. http://dx.doi.org/10.1038/35086568.
- Goberville, E., Beaugrand, G., Edwards, M., 2014. Synchronous response of marine plankton
- ecosystems to climate in the Northeast Atlantic and the North Sea. J. Marine Syst. 129, 189-
- 41 514 202. http://dx.doi.org/10.1016/j.jmarsys.2013.05.008.
- 42 43 515 Godet, L., Fournier, J., Toupoint, N., Olivier, F., 2009. Mapping and monitoring intertidal
- benthic habitats: a review of techniques and a proposal for a new visual methodology for the
- 45 517 European coasts. Prog. Phys. Geog. 33, 378-402.
- 46 518 http://dx.doi.org/10.1177/0309133309342650.
- ⁴⁸ 519 Godet, L., Jaffré, M., Devictor, V., 2011. Waders in winter: long-term changes of migratory
- bird assemblages facing climate change. Biol. Lett. 7, 714-717.
- 51 521 http://dx.doi.org/10.1098/rslb.2011.0152.
- 52 Goss-Custard, J.D., Verboven, N., 1993. Disturbance and feeding shorebirds on the Exe
- 524 523 estuary. Wader Study Group Bull. 68, 59-66.
- Goss-Custard, J.D., 1996. The Oystercatcher: From individuals to populations. Oxford
- 57 525 University Press, Oxford.
- 58 526 Grosjean, P., Ibanez, F., 2002. PASTECS. R package for Analysis of Space-Time Ecological
- 60 527 Series. User's manual.

- Harris, L., Nel, R., Smale, M., Schoeman, D., 2011. Swashed away? Storm impacts on sandy
- beach macrofaunal communities. Estuar. Coast. Shelf Sci. 94, 210-221.
- ² 530 http://dx.doi.org/10.1016/j.ecss.2011.06.013.
- 4 531 Hequette, A., Aernouts, D., 2010. The influence of nearshore sand bank dynamics on
- 5 532 shoreline evolution in a macrotidal coastal environment, Calais, northern France. Cont. Shelf
- ⁶ 533 Res. 30, 1349-1361. http://dx.doi.org/10.1016/j.csr.2010.04.017.
- Hornman, M., Hustings, F., Koffijberg, K., Van Winden, E., Sovon, G.Z., Soldaat, L., 2011.
- Watervogels in Nederland in 2008/2009, SOVON-monitoring rapport 2011/03, Waterdienst-
- 11 536 rapport BM 10.24. Vogelonderzoek Nederland, Nijmegen.
- Hubbard, D.M., Dugan, J.E., 2003. Shorebird use of an exposed sandy beach in southern
- 14 538 California. Estuar. Coast. Shelf Sci. 58, 41-54. http://dx.doi.org/10.1016/s0272-
- 15 539 7714(03)00048-9.
- 17 540 ICES, 1986. Fifth report on the benthos ecology working group. ICES, Ostende, 12-15 may,
- ¹⁸ 541 CM, L. 33p.

51

60 61 62

- 20 542 Intergovernmental Panel on Climate Change, I.P.C.C., 2007. Climate change 2007: The
- 21 543 Physical Science Basis. Cambridge University Press, Cambridge.
- ²³ 544 Jaffré, M., Beaugrand, G., Goberville, E., Jiguet, F., Kjellén, N., Troost, G., Dubois, P.J.,
- Leprêtre, A., Luczak, C., 2013. Phenological Shifts in Raptor Migration and Climate. PLoS
- ²⁵ 546 One 8, e79112. http://dx.doi.org/10.1371/journal.pone.0079112.
- ²⁷ 547 Jolliffe, I., 2005. Principal component analysis. Wiley Online Library.
- ²⁹ 548 Larsonneur, C., 1977. La cartographie des dépôts meubles sur le plateau continental français.
- 30 549 J. de Res. Oceanogr. 2, 33-39.
- ³² 550 Legendre, P., Legendre, L., 2012. Numerical Ecology, Third English Edition, Amsterdam.
- Levin, S.A., 1998. Ecosystem and the biosphere as complex adaptive systems. Ecosystems 1,
- 35 552 431-436. http://dx.doi.org/10.1007/s100219900037.
- ³⁷ 553 Levin, S.A., 1999. Fragile dominion. Perseus publishing, Cambridge.
- Levin, S.A., 2003. Complex adaptive systems: exploring the known, the unknown and the
- 40 555 unknowable. B. Am. Math. Soc. 40, 3-19. http://dx.doi.org/10.1090/S0273-0979-02-00965-5.
- Lewis, L.J., Davenport, J., Kelly, T.C., 2003. A study of the impact of a pipeline construction
- on estuarine benthic invertebrate communities: Part 2. Recolonization by benthic invertebrates
- after 1 year and response of estuarine birds. Estuar. Coast. Shelf Sci. 57, 201-208.
- 46 559 http://dx.doi.org/10.1016/s0272-7714(02)00345-1.
- Lord, A., Waas, J.R., Innes, J., 1997. Effects of human activity on the behaviour of northern
- 49 561 New Zealand dotterel *Charadrius obscurus aquilonius* chicks. Biol. Conserv. 82, 15-20.
- 50 562 http://dx.doi.org/10.1016/s0006-3207(97)00013-x.
- Lord, A., Waas, J.R., Innes, J., Whittingham, M.J., 2001. Effects of human approaches to
- nests of northern New Zealand dotterels. Biol. Conserv. 98, 233-240.
- 54 565 http://dx.doi.org/10.1016/s0006-3207(00)00158-0.
- ⁵⁶ 566 Luczak, C., Beaugrand, G., Jaffré, M., Lenoir, S., 2011. Climate change impact on Balearic
- 57 567 Shearwater through a trophic cascade. Biol. Lett. 7, 702-705.
- 59 568 http://dx.doi.org/10.1098/rsbl.2011.0225.

- 569 Luczak, C., Beaugrand, G., Lindley, J.A., Dewarumez, J.M., Dubois, P.J., Kirby, R.R., 2012.
- North Sea ecosystem change from swimming crabs to seagulls. Biol. Lett. 8, 821-824. 1 570
- 2 571 http://dx.doi.org/10.1098/rsbl.2012.0474. 3
- 4 572 Luczak, C., Beaugrand, G., Lindley, J.A., Dewarumez, J.M., Dubois, P.J., Kirby, R.R., 2013.
- 5 573 Population dynamics in lesser black-backed gulls in the Netherlands support a North Sea
- 574 regime shift. Biol. Lett. 9, 20130127. http://dx.doi.org/1098/rsbl.2013.0127. 7
- 575 Maclean, I.M.D., Austin, G.E., Rehfisch, M.M., Blew, J., Crowe, O., Delany, S., Devos, K.,
- 10 576 Deceunink, B., Gunther, K., Laursen, K., Van Roomen, M., Wahl, J., 2008. Climate change
- 11 577 causes rapid changes in the distribution and site abundance of birds in winter. Glob. Change
- 12 578 Biol. 14, 2489-2500. http://dx.doi.org/10.1111/j.1365-2486.2008.01666.x.
- 14 579 Marzec, L., Luczak, C., 2005. Statut des limicoles hivernant sur le littoral Nord - Pas-de-
- 15 580 Calais (1988-2003). Aves 42, 57-67. 16
- 17 581 McLachlan, A., Brown, A.C., 2006. The Ecology of Sandy Shores. Academic Press,
- 18 582 Burlington, Massachusetts. 19

31

61 62

- McLusky, D.S., Elliott, M., 2004. The Estuarine Ecosystem. Ecology, Threats and 20 583
- ²¹ 584 Management. Oxford University Press, Oxford. 22
- 23 585 Parmesan, C., 2006. Ecological and evolutionary responses to recent climate change. Annu.
- 24 586 Rev. Ecol. Evol. Syst. 37, 637-669.
- 25 587 http://dx.doi.org/10.1146/annurev.ecolsys.37.091305.110100. 26
- ²⁷ 588 Poos, M.S., Jackson, D.A., 2012. Addressing the removal of rare species in multivariate
- 28 ²⁹ 589 bioassessments: The impact of methodological choices. Ecol. Indic. 18, 82-90.
- 30 590 http://dx.doi.org/10.1016/j.ecolind.2011.10.008.
- 32 591 Prater, A.J., 1981. Estuary birds of Britain and Ireland. T&AD Poyser, Calton.
- 33 592 Quaintenne, G., Van Gils, J.A., Bocher, P., Dekinga, A., Piersma, T., 2010. Diet selection in a 34
- 35 593 molluscivore shorebird across Western Europe: does it show short- or long-term intake rate-
- maximization? J. Anim. Ecol. 79, 53-62. http://dx.doi.org/10.1111/j.1365-2656.2009.01608.x. 36 594
- 37 38 595 Quaintenne, G., Bocher, P., Ponsero, A., Caillot, E., Feunteun, E., 2013. Contrasting benthos
- communities and prey selection by Red Knot Calidris canutus in three nearby bays of the 39 596
- ⁴⁰ 597 Channel coast. Ardea 101, 81-87. http://dx.doi.org/10.5253/078.101.0203.
- 41
- 42 598 Raffaelli, D., Hawkins, S., 1999. Intertidal Ecology. Kluwer Academic,
- 43 599 Dordrecht/Boston/London. 44
- 45 600 Reid, P.C., Beaugrand, G., 2012. Global synchrony of an accelerating rise in sea surface
- 46 601 temperature. J. Mar. Biol. Assoc. UK. 92, 1435-1450. 47
- http://dx.doi.org/10.1017/S0025315412000549. 602 48
- 49 603 Richard, A., Souplet, A., Dewarumez, J.M., Chamley, H. Colbeaux, J.P., 1980. Etude 50
- 51 604 préalable à l'extension portuaire de Calais (bionomie – sédimentologie). Université des
- 52 605 Sciences et Technologies de Lille, contract 1980-015 report, 35p.
- 53 54 606 Reichmüth, B., Anthony, E.J., 2007. Tidal influence on the intertidal bar morphology of two
- 55 607 contrasting macrotidal beaches. Geomorphology 90, 101-114.
- ⁵⁶ 608 http://dx.doi.org/10.1016/j.geomorph.2007.01.015. 57
- 58 609 Rolet, C., Spilmont, N., Dewarumez, J.M., Luczak, C., 2014. Map of the benthic communities
- 59 of the sandy shores of the Eastern English Channel and the Southern Bight of the North Sea 610 60

- 611 (France). Laboratoire d'Océanologie et de Géosciences UMR CNRS LOG 8187 report,
- 1 612 Wimereux. 30p + two maps.
- 2
- 3 613 Roycroft, D., Kelly, T.C., Lewis, L.J., 2004. Birds, seals and the suspension culture of
- 4 614 mussels in Bantry Bay, a non-seaduck area in Southwest Ireland. Estuar. Coast. Shelf Sci. 61,
- ⁵ 615 703-712. http://dx.doi.org/10.1016/j.ecss.2004.07.012.
- ⁷ 616 Schlacher, T.A., Thompson, L., 2007. Exposure of Fauna to Off-Road Vehicle (ORV) Traffic
- 8 617 on Sandy Beaches. Coast. Manage. 35, 567-583.
- 10 618 http://dx.doi.org/10.1080/08920750701593402.
- Schlacher, T.A., Schoeman, D.S., Dugan, J., Lastra, M., Jones, A., Scapini, F., McLachlan,
- A., 2008. Sandy beach ecosystems: key features, sampling issues, management challenges
- 14 621 and climate change impacts. Mar. Ecol. 29, 70-90. http://dx.doi.org/10.1111/j.1439-
- 15 622 0485.2007.00204.x.

- Schlacher, T.A., Thompson, L., 2012. Beach recreation impacts benthic invertebrates on
- ocean-exposed sandy shores. Biol. Conserv. 147, 123-132.
- ¹⁹ 625 http://dx.doi.org/10.1016/j.biocon.2011.12.022.
- ²¹ 626 Schwemmer, H., Schwemmer, P., Ehrich, S., Garthe, S., 2013. Lesser black-backed gulls
- 22 627 (*Larus fuscus*) consuming swimming crabs: An important link in the food web of the southern
- 24 628 North Sea. Estuar. Coast. Shelf Sci. 119, 71-78. http://dx.doi.org/10.1016/j.ecss.2012.12.021.
- SHOM, 1968. Les courants de marée dans la mer de la Manche et sur les côtes françaises de
- 27 630 l'Atlantique. No. 550, p. 176, Paris.
- Smit, C. J., Wolf, W. J., 1981. Birds of the Wadden Sea. Balkema, Rotterdam.
- Spilmont, N., Denis, L., Artigas, L.F., Caloin, F., Courcot, L., Créach, A., Desroy, N.,
- Gevaert, F., Hacquebart, P., Hubas, C., Janquin, M.A., Lemoine, Y., Luczak, C., Migné, A.,
- Rauch, M., Davoult, D., 2009. Impact of the *Phaeocystis globosa* spring bloom on the
- intertidal benthic compartment in the eastern English Channel: A synthesis. Mar. Pollut. Bull.
- 35 636 58, 55-63. http://dx.doi.org/10.1016/j.marpolbul.2008.09.007.
- Spruzen, F.L., Richardson, A.M.M., Woehler, E.J., 2008. Influence of environmental and prey
- variables on low tide shorebird habitat use within the Robbins Passage wetlands, Northwest
- 639 Tasmania. Estuar. Coast. Shelf Sci. 78, 122-134. http://dx.doi.org/10.1016/j.ecss.2007.11.012.
- ⁴¹₄₂ 640 Thaxter, C.B., Sansom, A., Thewlis, R.M., Calbrade, N.A., Ross-Smith, V.H., Bailey, S.,
- Mellan, H.J., Austin, G.E., 2010. Wetland Bird Survey Alerts 2006/2007: Changes in
- numbers of wintering waterbirds in the Constituent Countries of the United Kingdom, Special
- Protection Areas (SPAs) and Sites of Special Scientific Interest (SSSIs). BTO Research
- 46 47 Report 556. BTO, Thetford.
- Thomas, K., Kvitek, R.G., Bretz, C., 2003. Effects of human activity on the foraging behavior
- ⁴⁹ 646 of sanderlings *Calidris alba*. Biol. Conserv. 109, 67-71. http://dx.doi.org/10.1016/s0006-
- ⁵⁰ 51 647 3207(02)00137-4.

56

- Vanermen, N., Stienen, E.W.M., Meulenaer, B.D., Ginderdeuren, K.V., Degraer, S., 2009.
- Low dietary importance of polychaetes in opportunistic feeding Sanderlings *Calidris alba* on
- 55 650 Belgian beaches. Ardea 97, 81-87. http://dx.doi.org/10.5253/078.097.0110.
- Van de Kam, J., Ens. B.J., Piersma, T., Zwarts, L., 2004. Shorebirds. An illustrated
- 58 652 behavioural ecology. KNNV Publishers, Utrecht.

653 1 654	Wetlands International, 2014. Waterbird population estimates. Retrieved from wpe.wetlands.org on Tuesday 25 March 2014
2 3 655	Zar, H.J., 2014. Biostatistical analysis, Fifth edition, Edinburgh.
4	
5	
6	
7	
8	
9	
10	
11	

43 44

Figures

Anthropogenic impact on macrobenthic communities and consequences for shorebirds in Northern France: a complex response

Figures Legends:

Figure 1. Location of the study site.

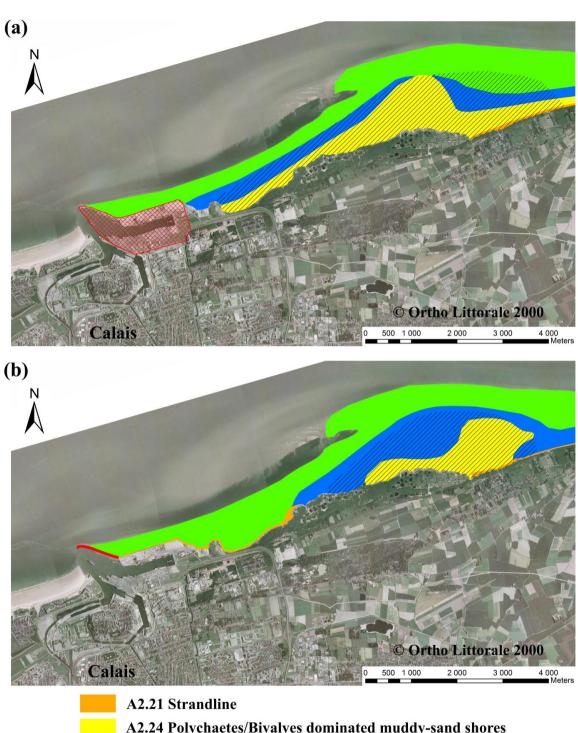
Figure 2. Spatial distribution of macrobenthic communities in the "Hemmes de Marck" beach according to the EUNIS classification (colored) and the main area of staging and wintering shorebirds (hatched): (a) in 1982 (i.e. two years before the Calais harbour extension) and (b) in 2010 (i.e. 26 years later). The hatched red area corresponds to the area of harbour extension and seawall construction, absent in 1982. The red line represents the seawall, built in 1984.

Figure 3. Long-term changes in coastal shorebird abundances in the "Hemmes de Marck" beach (1982 to 2012). (a) First principal component (PC1) calculated from a standardised Principal Component Analysis (PCA) performed on coastal shorebird abundances (41% of the total variability). The vertical dashed line separates periods before and after 1997. (b) First normalised eigenvectors. The width of the histogram represents the value of the eigenvector (positively in green and negatively in red). Arrows indicate the trend of each species in relation to the PC1.

Figure 4. Shorebird abundances in the "Hemmes de Marck" beach from 1980 to 2012 for: (a) Red knot, (b) Sanderling, (c) Oystercatcher, (d) Grey plover, (e) Dunlin and (f) the sum of all shorebird species. The vertical dashed line separates periods before and after 1997.



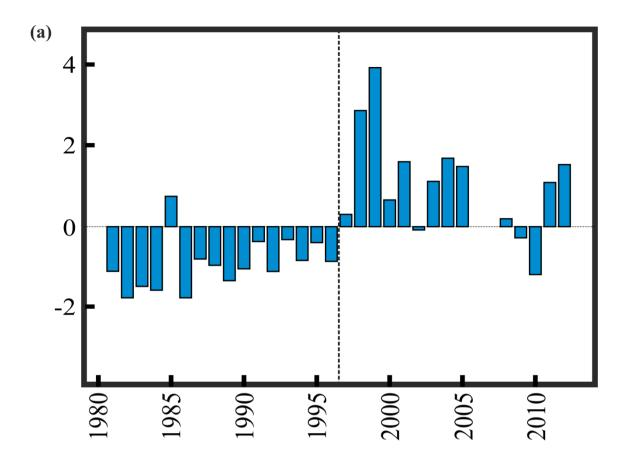
Figure 1 Rolet et al.



A2.21 Strandline
A2.24 Polychaetes/Bivalves dominated muddy-sand shores
A2.223 Amphipods and *Scolelepis spp.* in medium-fine sand
A2.23 Polychaetes/Amphipods dominated fine sand shores
Shorebirds feeding area
Harbour extension

Seawall constructed in 1984

Figure 2 Rolet et al.



Species	First eigenvectors	Long-term trends		
Red knot (Calidris canutus islandica)	0.406			
Sanderling (Calidris alba) Oystercatcher (Haematopus ostralegus)	0.618			
	0.564			
Dunlin (Calidris alpina)	-0.656			
Grey plover (Pluvialis squatarola)	-0.864			

Figure 3 Rolet et al.

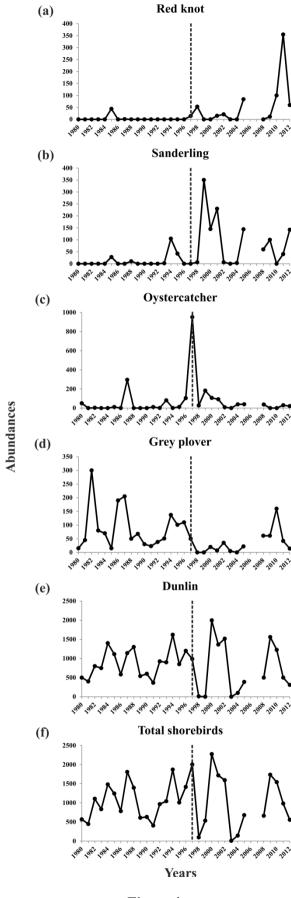


Figure 4 Rolet et al.

Table

Anthropogenic impact on macrobenthic communities and consequences for shorebirds in Northern France: a complex response

Table legend:

Table 1. Mean density (ind.m⁻²), mean biomass (g.m⁻²), mean species richness and associated standard deviations (SD), and areas (in km²) for each macrobenthic community based on the EUNIS classification in 1982 and 2010. Changes in the area between the two periods are expressed in percentage (%).

Macrobenthic communities (EUNIS classification)	Mean density (ind.m ⁻²) \pm SD Mean biomass (g.m ⁻²) \pm SD		Mean species richness ± SD		Area (km²)		Evolution between 1982			
	1982	2010	1982	2010	1982	2010	1982	2010	— and 2010	
A2.21 Strandline	NaN	NaN	NaN	NaN	NaN	NaN	0.26	0.43	65%	Û
A2.24 Polychaetes/Bivalves dominated muddy sand shores	3666 ± 5551	24335 ± 20902	1.56 ± 2.07	10.97 ± 8.59	4.7 ± 1.9	8.0 ± 3.0	4.72	2.08	56%	Ŷ
A2.223 Amphipods and Scolelepis spp. in littoral medium-fine sand	392 ± 196	1727 ± 2898	1.21 ± 2.50	0.57 ± 0.70	6.2 ± 2.1	6.3 ± 2.1	3.53	5.46	55%	Û
A2.23 Polychaetes/Amphipods dominated fine sand shores	278 ± 120	184 ± 124	1.38 ± 1.70	0.17 ± 0.15	9.0 ± 3.2	6.8 ± 3.1	8.14	8.68	7%	Û

Table 1 Rolet et al.