# Wind Networking in North Atlantic Oceanic Airspace

#### O. Rodionova

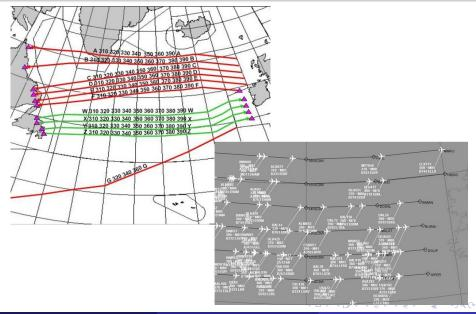
Laboratoire de Mathématiques Appliquées Informatique Automatique pour l'Aérien École Nationale de l'Aviation Civile Advisors: Daniel Delahaye, Marcel Mongeau, Mohamed Sbihi

20 February 2013

- Context and objectives
- Wind networking concept
- Simulation results

- Context and objectives
- Wind networking concept
- Simulation results

# Organized Track System (OTS) in North Atlantic (NAT)

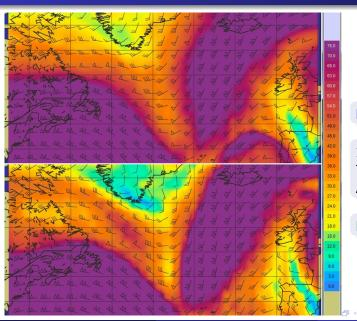


## Objectives

- Ameliorate cruising time prediction
- Ameliorate conflict prediction

- Context and objectives
- Wind networking concept
- Simulation results

#### Real and estimated wind simulation



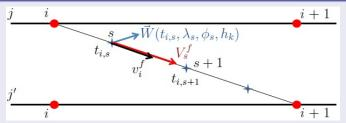
#### Real wind

10 December 2013 Time 0000UTC Altitude 200hPa

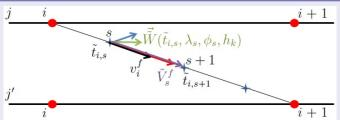
Estimated wind

## Flight simulation

### Flight simulation with real winds

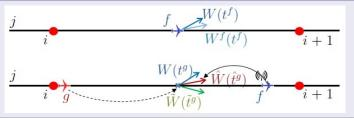


## Flight prediction with estimated winds



## Wind networking concept

#### Aircraft f precedes aircraft g on the same track



#### Wind adjusting by networking

Real wind  $W(t_g, \lambda, \phi, h)$ 

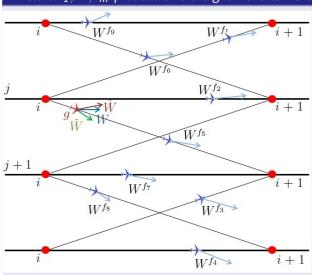
Estimated wind  $\tilde{W}(\tilde{t}_g, \lambda, \phi, h)$ 

Adjusted wind:  $\hat{W}(\hat{t}_g, \lambda, \phi, h) \approx W^f(t_f, \lambda, \phi, h)$ 

- $\Leftrightarrow$  Real time  $t_g$
- $\Leftrightarrow$  Estimated time  $ilde{t}_g$
- $\Leftrightarrow$  Adjusted time  $\hat{t}_g$

## Wind networking with interpolation

## Aircraft $f_1, ..., f_m$ precede aircraft g on the same or close tracks



Adjusted wind:

 $\hat{W}(\hat{t}^g, \lambda, \phi, h) = F[W^{f_n}], n = 1, ..., m$ 

- Context and objectives
- Wind networking concept
- Simulation results

## Time prediction comparison

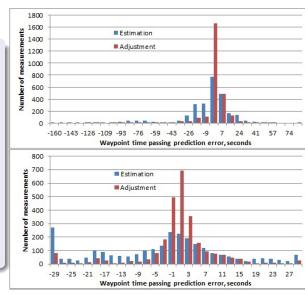
#### Purpose:

To compare the error of prediction of the time of passing the aircraft route points when using estimated winds  $\tilde{W}$  and adjusted winds  $\hat{W}$ :

- t real time of passing the waypoint
- ullet  $ilde{t}$  estimated time of passing the same waypoint
- $f \hat{t}$  adjusted time of passing the same waypoint
- $oldsymbol{ ilde{e}} \ ilde{e} = ilde{t} t$  prediction error with estimations
- $\hat{e} = \hat{t} t$  prediction error with adjustements

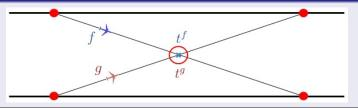
## Time prediction comparison. Test for 378 flights

- 10 Decembre 2013
- 378 aircraft (real flight plans)
- from 0000UTC to 0900UTC
- 5 tracks
- 8 waypoints
- from FL320 to FL400
- 2646 measurements of waypoint time passing



## Conflict prediction comparison

#### Conflicts in North Atlantic



#### Purpose: evaluate the difference between

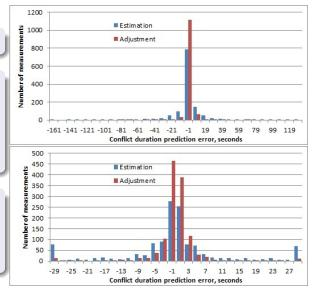
- the number of real and predicted conflicts:
  - ullet Conflicts that are predicted and would happen in the reality  $(C_t)$
  - Conflicts that are predicted but would not happen in the reality (false alarm) ( $C_p$ )
  - Conflicts that are not predicted but would happen in the reality (urgency)  $(C_r)$
- real and predicted conflict duration times.

## Conflict prediction comparison. Test for 1000 flights

1000 aircraft (random)

Number of conflicts: Adjust Estim  $C_t$ 1175 1229 48 13 70 16

Total conflict duration prediction error (min) Estim Adjust 242.7 63.4



#### Conclusion

- Implementing new technologies enables aicraft to exchange the measured meteorological data with each other directly
- The data obtained with wind networking is much more accurate than the initial estimations
- Adjusted predictions of cruising time and conflicts are much closer to the reality
- Wind networking evolves great amelioration of flight prediction
- Wind networking is especially efficient in dense traffic conditions

# Thank you for your attention!