

Geology and climate conditions affect more humus forms than forest canopies at large scale in temperate forests

Jean-François Ponge, Bernard Jabiol, Jean-Claude Gégout

▶ To cite this version:

Jean-François Ponge, Bernard Jabiol, Jean-Claude Gégout. Geology and climate conditions affect more humus forms than forest canopies at large scale in temperate forests. Geoderma, 2011, 162 (1-2), pp.187-195. 10.1016/j.geoderma.2011.02.003. hal-00578552

HAL Id: hal-00578552

https://hal.science/hal-00578552

Submitted on 21 Mar 2011

HAL is a multi-disciplinary open access archive for the deposit and dissemination of scientific research documents, whether they are published or not. The documents may come from teaching and research institutions in France or abroad, or from public or private research centers.

L'archive ouverte pluridisciplinaire **HAL**, est destinée au dépôt et à la diffusion de documents scientifiques de niveau recherche, publiés ou non, émanant des établissements d'enseignement et de recherche français ou étrangers, des laboratoires publics ou privés.

1 Geology and climate conditions affect more humus forms than forest

2 canopies at large scale in temperate forests

- 3 Jean-François Ponge^{a,*}, Bernard Jabiol^b, Jean-Claude Gégout^b
- ⁴ Muséum National d'Histoire Naturelle, CNRS UMR 7179, 4 avenue du Petit-Château, 91800
- 5 Brunoy, France
- 6 ^b AgroParisTech, INRA UMR 1092, Laboratoire d'Etude des Ressources Foret Bois (LERFoB),
- 7 ENGREF, 14 rue Girardet, 54042 Nancy Cedex, France

8

9 ABSTRACT

- We investigated by linear gradient analysis (RDA) the relationships between forest humus forms (9
- humus forms and the Humus Index) and 148 variables describing geology, climate, soil type,
- 12 geography and the floristic composition of forest canopies, using 3441 plots of the EcoPlant database
- 13 covering the whole French territory. Among these variables, geology (alkaline vs acidic substrate) and
- 14 climate (warm/dry vs cold/rainy) were the major determinants of humus forms, scaling mull humus
- forms from eumull to dysmull and opposing them to mor/moder, while the contribution of tree
- canopies was negligible. This trend was verified by partial RDA with environment or abundance of
- 17 tree species from forest canopy as co-factors. The original position of amphi was confirmed: it was the
- only humus form not included in the gradient of increasing biological activity ordinated according to
- 19 climate and geology. Results and possible forecasts of humus forms according to global warming were
- 20 discussed to the light of existing knowledge.
- 21 Keywords: EcoPlant database, humus form, Humus Index, parent rock, soil type, climate, geography,
- 22 RDA

-

^{*} Corresponding author. Muséum National d'Histoire Naturelle, CNRS UMR 7179, 4 avenue du Petit-Château, 91800 Brunoy, France. Tel. +33 6 78930133; fax: +33 1 60465719. *E-mail address:* ponge@mnhn.fr (J.F. Ponge).

1. Introduction

23

24

25

26

27

28

29

30

31

32

33

34

35

36

37

38

39

40

41

42

43

44

45

46

47

48

49

The humus form, i.e. the vertical arrangement of organic matter in topsoil horizons, is known to be influenced by biotic (litter amount and quality, soil-dwelling microbial and animal communities) and abiotic factors (climate, parent rock, soil type) according to a variety of key processes which have been reviewed by Ponge (2003). While abiotic factors such as regional climate and geology cannot be back-influenced by humus forms, at least in the short-term (but see Van Breemen, 1993; Marland et al., 2003), biotic factors are tightly linked to humus forms according to feed-back loops (Perry, 1995; Wardle and Lavelle, 1997; Ponge et al., 1999), making distal and proximal causes hard to discern and thus any predictions hardly questionable. In forests, past land use (Koerner et al., 1997; Dupouey et al., 2002) and present-day management options (Hölscher et al., 2001; Godefroid et al., 2005; Van Calster et al., 2007) are known to influence humus forms at the scale of management units. At a more local scale individual trees (Boettcher and Kalisz, 1990; Kuuluvainen et al., 1994; Peltier et al., 2001), forest vegetation (Bernier et al., 1993; Emmer, 1994; Bernier and Ponge, 1994), microtopography (Dwyer and Merriam, 1981) and animal/microbial populations (Gourbière, 1983; Wilcox et al., 2002) stem in a pronounced variation of humus forms and ground floor thickness (Arp and Krause, 1984; Riha et al., 1986; Aubert et al., 2006). Soil types and humus forms do not vary at the same scale of time (Crocker and Major, 1955; Switzer et al., 1979; Turk et al., 2008), making their causal relationships highly variable in space and time, more especially in forest environments (Kuuluvainen et al., 1993; Ponge et al., 1998, 1999). It has been shown that the thickness of forest floor and the structure of organo-mineral horizons, which are under the paramount influence of ecosystem engineers such as earthworms (Hoogerkamp et al., 1983; Bernier, 1998; Wironen and Moore, 2006; but see Burghouts et al., 1998), can vary according to the age of trees (Aubert et al., 2004; Godefroid et al., 2005; Chauvat et al., 2007), plant successional processes (Leuschner et al., 1993; Emmer and Sevink, 1994; Scheu and Schulz, 1996) and undergo cycles at the scale of centuries in naturally regenerating late-successional forests (Bernier and Ponge, 1994; Sagot et al., 1999; Salmon et al., 2008). Litter quality, resulting from the species composition of forest vegetation (Wolters, 1999; Loranger et al., 2002; Wardle et al., 2003) and conditions of tree

51

52

53

54

55

56

57

58

59

60

61

62

63

64

65

66

67

68

69

70

71

72

73

74

75

76

growth (Northup et al., 1995; Hättenschwiler et al., 2003), is known to influence and be influenced by humus forms and associated soil trophic networks (Davies et al., 1964; Nicolai, 1988; Ponge et al., 1999). At last, forest vegetation is locally selected (filtered out from regional pools of species) by forest floor and topsoil properties, combined with species interactions (Daniel and Schmidt, 1972; Goldberg, 1982; Falkengren-Grerup and Tyler, 1993) and in turn it influences the activity of soil organisms, and thus the development of humus forms, through litter and rhizosphere effects (Emmer, 1994; Bradley and Fyles, 1996; Milleret et al., 2009).

While it is difficult to disentangle this network of multiple and often symmetrical causal relationships in the variety of situations observed in a region (Klinka et al., 1990; Kindel and Garay, 2002; Galvan et al., 2008), attempts can be made to discern a limited number of strategies by which plants, microbes and animals can adapt themselves to their physical environment, and adapt it to their own requirements (Read, 1992; Northup et al., 1998; Wardle et al., 2004), stemming in the view of humus forms as ecological attractors (Beisner et al., 2003; Ponge, 2003; Graefe and Beylich, 2006). In this respect, we suggest that multivariate methods using a wide array of sites would be better able to discern a limited array of realistic patterns than comparative studies based on a limited number of selected couples. For instance, it is current tenet that conifers impoverish the topsoil and thus change locally the humus form. However, most comparative studies on existing (non-experimental) stands (Nihlgård, 1971; Gauquelin et al., 1996; Augusto et al., 2003) are flawed by the facts (not controlled by the sampling procedure) that (i) the replacement of a deciduous by a coniferous species is often (although not always) dictated by poor growth of the previous crop, due to low soil fertility or water availability, unfavourable aspect or bad management practices, (ii) the growth rate of timber species and the duration of stand rotation (much shorter for conifers, but decided by the forester) influence the balance between aboveground nutrient immobilisation and below ground nutrient recycling through litter decomposition and mineral weathering (Schlesinger, 1977; Vitousek, 1984; Ulrich, 1987). Studies on well-designed experimental plantations with homogeneous initial conditions conclude to an influence of tree species composition on humus form and litter decomposition (Ovington, 1954; Chapman et al., 1988), while studies on the same tree or litter species in a variety of soil and climate

conditions conclude to a strong influence of abiotic factors (Vitousek et al., 1994; Coûteaux et al., 2002; Titeux and Delvaux, 2009). But what when both biotic and non-biotic factors vary together?

We aimed here at investigating the respective influence of abiotic conditions and tree forest species on the spatial variability of humus forms at the scale of the French continental territory. The use of a large array of forest sites of varying tree composition (including coniferous and deciduous species), soil type, climate, and parent material may help to reveal distal factors acting on humus forms, making realistic predictions possible despite of the ground noise to be expected from the variety of ecological conditions thus analysed in the same data matrix (Bednorz et al., 2000). We used 3441 plots from the phytoecological database EcoPlant (Gégout et al., 2005), covering the whole forested French territory, to investigate relationships between humus forms and environmental conditions. Plots were characterized by:

• Humus form

- Composition of the forest canopy
- 90 Soil type
- Geological substrate
- Climate (rainfall and temperature indices)
- Geography (latitude and longitude, phytoecological region)

Data about soil chemical and physical analyses were discarded, being too fragmentary in the database and thought redundant with soil type and geological substrate (Chaplot et al., 2003). In order to better relate variations of humus forms to environmental factors, we used a Humus Index as a mean to transform the qualitative assessment of humus forms, based on a typology of morphological diagnostic characters (Green et al., 1993; Brêthes et al., 1995), into a numerical scale easier to be treated statistically (Ponge et al., 2002; Ponge and Chevalier, 2006; Lalanne et al., 2008). We used total (Van den Wollenberg, 1977; Kenkel, 2006) and partial redundancy analysis (Borcard et al., 1992; Ter Braak and Wiertz, 1994) to measure the respective contribution to humus form variation of tree canopy composition vs environmental data. Our hypothesis was that the correlation between aboveground

vegetation and topsoil properties, which has been often described at local scales (Emmer, 1994; Ponge et al., 1997; Kounda-Kiki et al., 2006) does not hold at a more regional or even continental scale, where the influence of long-lasting distal factors such as geology and climate prevail over that of short-duration proximal factors such as forest stand composition (Augusto et al., 2003; Sadaka and Ponge, 2003; Zhang et al., 2008), while both factors combine in a nested manner (Coûteaux et al., 1995; Bernier, 1996; Aerts, 1997). Consequences of present-day anthropogenic global changes (Walther et al., 2005; Vetter et al., 2005; Rosenzweig et al., 2008) for protracted trends in the evolution of humus forms will be discussed to the light of present results and existing knowledge.

2. Material and methods

2.1. Data matrix

The complete data matrix crossed 3441 rows (sites) and 148 columns (variables). Sites were adult forest stands distributed over the whole French continental territory, with a sampling density roughly representing the distribution of forested areas (Fig. 1). No attempt was made to compensate for the over- or under-representation of some regions, given that plots were near always located several kilometres apart, thereby alleviating the risk of autocorrelation for humus profiles (Aubert et al., 2006).

Humus forms were classified in nine types according to the French classification system (Brêthes et al., 1995; Jabiol et al., 2007), which allowed the calculation of the Humus Index or HI (Ponge et al., 2002) according to the following scale of decreasing incorporation of organic matter to the mineral soil, ranging from 1 to 8:

- 1. Eumull (crumby A horizon, OL horizon absent, OF horizon absent, OH horizon absent)
- 2. Mesomull (crumby A horizon, OL horizon present, OF horizon absent, OH horizon absent)
- 3. Oligomull (crumby A horizon, OL horizon present, OF horizon < 1 cm, OH horizon absent)
- 4. Dysmull (crumby A horizon, OL horizon present, OF horizon ≥ 1 cm, OH horizon absent)

128	5.	Amphimull (crumby A horizon, OL horizon present, OF horizon present, OH horizon present)
129		and Hemimoder (compact A horizon, OL horizon present, OF horizon present, OH horizon
130		absent): these humus forms are quite different in their diagnostic A horizon but both exhibit
131		intermediate characters between dysmull and eumoder, hence same HI value)

- 6. Eumoder (compact A horizon, OL horizon present, OF horizon present, OH horizon ≤ 1 cm)
- 7. Dysmoder (compact A horizon, OL horizon present, OF horizon present, OH horizon > 1 cm)
 - 8. Mor (no A horizon, OL horizon present, OF horizon present but with few animal faeces)

In the following text amphimull will be referred to amphi according to Graefe and Beylich (2006), Graefe (2007), Galvan et al. (2008) and Zanella et al. (2009). Humus forms were coded as dummy variables (taking the value 1 or 0 according to presence or absence in a given site of the corresponding humus form). Clearly, the assignment of humus forms to the system of 9 humus forms used for the calculation of HI, was sometimes imperfect. Depending on the time at which data were collected, some older classification systems were used by field collectors. In a few instances, the distinction between hemimoder, dysmull and amphimull, which is based on the presence/absence of an OH horizon and on the structure of the A horizon (Brêthes et al., 1995), could not be done because these forms were confused under the old-fashioned name mull-moder. In these cases, they were arbitrarily assigned to dysmull. In most cases field collectors have been trained to the recognition of diagnostic biological processes (fragmentation of litter, deposition of animal faeces, mixing of mineral with organic matter) by using the field identification booklet by Jabiol et al. (2007).

The composition of forest canopies was described by 88 variables (Appendix) measuring the percent cover of tree species according to a scale from 0 to 6. The environment (geography, climate, geology, soil type) was described by 36 variables (Table 1) to which were added 11 geographical regions, thus totalling 47 variables, 38 of them being dummy variables. Table 1 summarizes the main characteristics of the 11 regions covering the whole continental French territory.

A soil profile was dug under a clump of adult trees with a near complete canopy cover (≥ 80%) at more than 2 m from the nearest trunk. Soil types were classified according to the last version

of the French Référentiel Pédologique (AFES, 2009) and main correspondences with WRB classification (IUSS, 2006) are given in Table 1.

2.2. Data analysis

Data were analysed by RDA (Redundancy Analysis). A total RDA was performed, using both environmental and floristic variables as independent variables (n = 171) and variables describing humus forms (9 dummy variables) and the Humus Index (discrete variable) as dependent variables. All variables were centred and reduced (mean = 0, variance = 1) prior to analysis. Partial RDAs were performed using either floristic or environmental variables as co-variables in order to estimate their respective influence on humus forms (and their interaction) and to decompose the total variance according to Borcard et al. (1992). Some particular trends depicted by RDA were verified by classical statistics such as t- and χ^2 -tests and simple linear regression. All statistical treatments were performed with XLSTAT® (Addinsoft, Paris, France) under EXCEL 7® (Microsoft Corporation, Redmond, WA).

3. Results

The first three axes of RDA (F1, F2 and F3) extracted 83% of the explained variance (60% for F1, 15% for F2 and 8% for F3). The variance explained by floristic and environmental data represented 21% of the total variance, but permutation tests (500 permutations of rows and columns) showed that the explanatory value of independent variables was highly significant (p<0.0001). The projection of humus variables in the plane of the first and third canonical axes (Fig. 2) showed that humus forms were distributed along F1 from most active (mull) to less active (moder, mor) forms. Humus forms belonging to the mull group (eumull, mesomull, oligomull, dysmull) were discriminated in the order of increasing accumulated organic matter while those of the moder-mor group (eumoder, dysmoder, mor) were imperfectly discriminated, pointing to other factors than geology, pedology, climate and woody flora that might influence them. Hemimoder was not fully discriminated from

180

181

182

183

184

185

186

187

188

189

190

191

192

193

194

195

196

197

198

199

200

201

202

203

204

205

dysmull along F1, both humus forms occupying an intermediate position. The position far from the origin of the Humus Index indicated a good correlation of this numerical variable with the first canonical axis, which was verified by regression analysis (Fig. 3): the Humus Index explained by itself 57% of the variance of F1. Amphi, which occupied an intermediate position along F1, like hemimoder and dysmull, was fully discriminated by the third canonical axis, pointing to a distinct factor explaining this humus form. The second canonical axis did not correspond to any interpretable factor, the parabolic arrangement of sites in the F1-F2 plane (not shown) suggesting a horseshoe (Guttman) effect.

The projection of independent variables in the F1-F3 plane (Fig. 4) showed that points corresponding to tree species were projected near the origin while most environmental variables were projected far from the origin, more especially along F1. Tree canopies had a feeble explanatory value for humus forms, compared with environmental variables, to the exception of Abies alba Mill. for amphi. Most prominent relationships with the humus form were displayed by geology: 'alkaline' and 'acid' geological substrates were projected far from the origin on opposite sides of F1 (on 'mull' and 'mor-moder' sides, respectively), while the 'neutral' substrate was projected in an intermediate position, i.e. not far from the origin. Soil types scaled accordingly along F1, from calcisols (hypereutric cambisols) and calcosols (calcaric cambisols) on the 'mull' side to alocrisols (hyperdystric cambisols) and podzosols (podzols) on the 'mor-moder' side. This might suggest a gradient of soil acidity and nutrient availability along F1, but climatic and geographical variables scaled also along the same canonical axis, in particular 'July temperature' and 'Northern continental plains', suggesting that mull (in particular eumull) was associated with milder climate, too, without any discrimination between the respective influences of geology and temperature. This was verified by studying the distribution of humus forms and of the Humus Index according to geological substrates (Fig. 5a) and temperatures of the warmest month (Fig. 5b). The distribution of humus forms, and accordingly the value of the Humus Index (H.I.), changed significantly between 'alkaline' and 'neutral' substrates (H.I. = 2.3 and 4.1, respectively), while they did not differ between 'neutral' and 'acid' substrates (H.I. = 4.1 and 4.3, respectively), which were thus equivalent for the distribution of

humus forms but not for other environmental variables, as suggested by F1 scores of environmental variables (Fig. 4).

Among climate variables, July temperature, and to a lesser extent mean annual temperature, were projected on the 'mull' side while annual rainfall and Thornthwaite Aridity Index (which increases with rainfall) were projected on the 'mor-moder' side of F1, indicating a combined influence of temperature and precipitation on humus forms, temperature having a prevailing influence as indicated by respective F1 scores. The influence of climate was verified by comparing the distribution of humus forms and the value of the Humus Index in three groups differing by July temperature (>19°C, 15-19°C and <15°C): all differences were significant, indicating that there is a continuous gradient of decreasing presence of mull and increasing presence of mor and moder and a higher Humus Index when the environment becomes colder (Fig. 5b).

The poor influence of tree canopy on humus forms (at the scale of the whole French territory) was verified by classifying the sites in deciduous and coniferous forests (Fig. 5c): differences in the distribution of humus forms between these two groups of contrasted canopy composition were only marginally significant (P = 0.05) and their Humus Index did not differ. Mixed forests were not taken into account, being too weakly represented in the EcoPlant database (5%).

The third canonical axis F3 showed that 'amphi' was mostly associated with high mountain environments of the Alps and Pyrenees and to a lesser extent to Mediterranean and Aquitaine basins, and with poorly developed soils such as organosols (folic umbrisols), dolomitisols (dolomitic cambisols), peyrosols (episkeletic soils), lithosols (leptosols) and arenosols (in decreasing order of association with amphi according to F3 scores). The position of the variable 'altitude' on both positive sides of F1 and F3 (Fig. 4) indicated that higher elevation favours either 'amphi' or 'mor-moder' according to the geological substrate being 'alkaline' or 'acid', respectively (as shown by the respective projection of these two variables on F3). The projection of the variable 'latitude' on the negative side of F3 (i.e. opposed to 'amphi') can be explained by the southern localisation of high altitude and Mediterranean sites across the French territory. The respective position of 'amphi' and

'hemimoder' along F3 also showed that they differed according to ecological factors, although being given the same Humus Index value (5).

Partial RDA showed that tree species composition and abiotic variables did not contribute to the same extent to the distribution of humus forms. When the composition of tree canopy was kept constant, environmental variables explained a significant part (19%) of humus form variation (Monte-Carlo permutation test, Pseudo-F = 0.23, P<0.0001), while when only tree species variables were allowed to vary, a much lower(3%) and insignificant part of humus form variation was explained (Pseudo-F = 0.03, P = 1). The interaction between environment and tree species composition was negligible (0.2%). Residual (unexplained) variation amounted to 79%.

4. Discussion

We showed that at the scale of the French continental territory (1000 km from West to East and 1000 km from North to South, elevation from 1 to 2500 m) the distribution of humus forms and the value of the Humus Index were but poorly explained by the composition of the forest canopy, but were affected by geology, climate and associated soil types. This contradicts current tenets about the detrimental influence of coniferous litter on soil biological activity, which has been always demonstrated at a scale at which geology and climate could not vary and interfere with it. Our results point to a decisive influence of large-scale factors such as parent rock, temperature and to a lesser extent rainfall. We are more cautious about the influence of soil conditions on humus forms, shown by the distribution of soil types along the first canonical axis of RDA, given that the development of the soil profile is strongly influenced by soil biology (Bullinger-Weber et al., 2007; Frey et al., 2010), pointing to symmetric influences during the common development of humus forms and soils (Van Breemen, 1993; Ponge, 2003).

The influence of parent rocks on the development of humus forms may be at least partly explained by biogeochemical cycles: the nature of the subsoil influences (1) the quality of litter, in particular its mineral content (Ponge et al., 1997, 1999), and (2) the access of soil-dwelling animals to

nutrients through their direct use of mineral matter (Bernier, 1998). Earthworms, when digging the soil, ingest mineral particles and may contribute to mineral weathering (Carpenter et al., 2007), quite to the same extent as plant roots and their symbionts (Van Breemen et al., 2000). In the sandy context of the Fontainebleau forest, it has been shown that the presence of a limestone table, at a depth not exceeding that available to beech roots, allowed the maintenance of an active mull-forming earthworm population through a litter enriched in calcium (Ponge et al., 1999). Other studies showed that earthworms were able to modify mineral assemblages, thereby increasing the available nutrient pool of the topsoil (Rangel et al., 1999).

The influence of climate (mull associated with more heat) can be understood through the stimulatory influence of temperature on most chemical processes, in particular those involved in organic matter decomposition (Aerts, 1997) and mineral weathering (Turner et al., 2010; Williams et al., 2010). In addition to benefits of heat for their own activity of cold-blooded animals (Briones et al., 2010), mull-forming invertebrates may benefit from the more rapid recycling of elements authorized by an increase in temperature (Zhang et al., 2008), at least in the absence of any limitation by drought (Cortez, 1998) which is often marginal in OF and OH horizons. The association of mor and moder with heavy rainfall can be explained by (1) the intensity of leaching, which favours nutrient losses and thus topsoil impoverishment (Turner et al., 2010), and (2) the association of heavy rainfall with altitude and low temperatures (Roe, 2005).

The poor influence of tree species on humus forms, compared to that of geology and climate, can be explained by the influence of parent material and climate on litter quality. For a given tree species, the composition of leaf or needle foliage may vary according to substrate (Nicolai, 1988; Hättenschwiler et al., 2003) and to a lesser extent according to climate (Aerts, 1997), making palatability and nutritional quality of tree litter more dependent on the environmental context than on the taxonomic level. Bernier (1998) showed that the anecic earthworm *Lumbricus terrestris* L. consumed spruce needles from a coniferous selection forest (not planted) and mixed them with the mineral soil, stemming in the building of mull humus. Such results point on possible confusion of negative coniferous effects with the detrimental influence of (1) plantation forests (whether deciduous

or not) to which local animal and microbial communities needs time to become, if any, adapted (Hansen, 1999), and (2) associated ground vegetation (Wolters, 1999). In the present database most measurement plots were installed in indigenous forest stands, avoiding young plantations. However, it must be noticed that we found a marginally significant negative correlation between the Humus Index and the species richness of the tree canopy (r = -0.035, P = 0.041), which could be explained by either or both (1) the favourable effect of tree mixture on litter decomposition and (Chapman et al., 1988; Aubert et al., 2006; but see Wardle et al., 2003), and (2) distal effects of environmental factors on both humus forms and plant diversity (Ponge, 2003; Wardle et al., 2004). A much better negative correlation (the higher the Humus Index the lower the species richness) was observed with ground flora but this relationship held true at the local scale only (Lalanne et al., 2010).

The fact that moder (eumoder and dysmoder) and mor could not be discriminated by the first canonical axis of RDA points to the existence of other possible environmental influences, not taken into account in our data matrix, such as soil chemistry, known to discriminate moder and mor in addition to morphological and biological characters (Wilson et al., 2001). In addition, it must be pointed out that in the French context the mor humus form is rare and never typical.

The particular case of amphi is worth to notice. This humus form, which has been previously confused with dysmull, hemimoder or moder (Brêthes et al., 1995), is associated with highly seasonal mull-forming activity in an otherwise favourable geological context (Tagger et al., 2008; Galvan et al., 2008): the shorter the season during which invertebrate (and microbial) activity is possible, the thicker will be the organic horizon (of moder type) overlying a crumby A horizon (of mull type). This may happen both at higher elevation and in Mediterranean landscapes when the richness of the substrate (limestone, dolomitic rocks) allows the activity of subterranean animals during less favourable seasons. Although still badly understood and imperfectly described, amphi does not seem in line with the temperature/acidity gradient corresponding to the contrast between mull and mor.

A large part of the variation of humus forms was not explained by the abovementioned factors. The bulk of unexplained variation (79%) could be ascribed to local factors, the influence of

which has been demonstrated in particular cases (detailed in the Introduction), such as ground vegetation, previous land use, management options, canopy density, and the mosaic patchwork of animal and microbial populations. Nonetheless, the fact that geology and climate may explain by themselves a fifth of the total variation of this highly fluctuating compartment of the forest ecosystem may help to discern possible trends in the actual context of global warming. Linear regression analysis (F = 182, P < 0.0001) showed that the Humus Index (H.I.) was related to July temperature (J) according to the following equation:

H.I. = 9 - 0.3 J

According to this linear relationship any increase of 1°C would correspond to a decrease of the Humus Index averaging 0.3 units. This is highly speculative, given what we know about the counteracting influences of litter recalcitrance due to fertilisation with CO₂ (Cotrufo and Ineson, 1996; but see Coûteaux et al., 1999) and anthropogenic acidification and eutrophication (Thimonier et al., 1994). Nonetheless, in the present state of our knowledge, we can hypothesize in accordance with Graefe (2007) that the combined influence of increased litter recalcitrance and acidification (favouring the accumulation of litter) and warming trends and eutrophication (favouring the activity of soil organisms) will extend the domain of amphi, a humus form not fitted with the mull-mor gradient of decreasing litter quality and biological activity associated with climate/trophic constraints (Ponge, 2003).

Acknowledgements

EcoPlant is a phytoecological database financially supported by the Paris Institute of Technology for Life, Food, and Environmental Science (AgroParisTech), the Environment and Energy Management Agency (ADEME), and the National Office of Forests (ONF) which are greatly acknowledged.

References

336	Aerts, R., 1997. Climate, leaf litter chemistry and leaf litter decomposition in terrestrial ecosystems: a
337	triangular relationship. Oikos 79, 439-449.
338	AFES, 2009. Référentiel Pédologique 2008, coordinated by D. Baize and C.M. Girard. Quae, Paris,
339	France.
340	Arp, P.A., Krause, H.H., 1984. The forest floor: lateral variability as revealed by systematic sampling.
341	Can. J. Soil Sci. 64, 423-437.
342	Aubert, M., Bureau, F., Alard, D., Bardat, J., 2004. Effect of tree mixture on the humic epipedon and
343	vegetation diversity in managed beech forests (Normandy, France). Can. J. For. Res. 34, 233-
344	248.
345	Aubert, M., Margerie, P., Ernoult, A., Decaëns, T., Bureau, F., 2006. Variability and heterogeneity of
346	humus forms at stand level: comparison between pure beech and mixed beech-hornbeam
347	forest. Ann. For. Sci. 63, 177-188.
348	Augusto, L., Dupouey, J.L., Ranger, J., 2003. Effects of tree species on understory vegetation and
349	environmental conditions in temperate forests. Ann. For. Sci. 60, 823-831.
350	Bednorz, F., Reichstein, M., Broll, G., Holtmeier, F.K., Urfer, W., 2000. Humus forms in the forest-
351	alpine tundra ecotone at Stillberg (Dischmatal, Switzerland: spatial heterogeneity and
352	classification. Arct. Antarct. Alp. Res. 32, 21-29.
353	Beisner, B.E., Haydon, D.T., Cuddington, K., 2003. Alternative stable states in ecology. Front. Ecol.
354	Environ. 1, 376-382.
355	Bernier, N., 1996. Altitudinal changes in humus form dynamics in a spruce forest at the montane level.
356	Plant Soil 178, 1-28.
357	Bernier, N., 1998. Earthworm feeding activity and development of the humus profile. Biol. Fertil.
358	Soils 26, 215-223.

359	Bernier, N., Ponge, J.F., 1994. Humus form dynamics during the sylvogenetic cycle in a mountain
360	spruce forest. Soil Biol. Biochem. 26, 183-220.
361	Bernier, N., Ponge, J.F., André, J., 1993. Comparative study of soil organic layers in two bilberry-
362	spruce forest stands (Vaccinio-Piceetea): relation to forest dynamics. Geoderma 59, 89-108.
363	Boettcher, S.E., Kalisz, P.J., 1990. Single-tree influence on soil properties in the mountains of eastern
364	Kentucky. Ecology 71, 1365-1372.
365	Borcard, D., Legendre, P., Drapeau, P., 1992. Partialling out the spatial component of ecological
366	variation. Ecology 73, 1045-1055.
367	Bradley, R.L., Fyles, J.W., 1996. Interactions between tree seedling roots and humus forms in the
368	control of soil C and N cycling. Biol. Fertil. Soils 23, 70-79.
369	Brêthes, A., Brun, J.J., Jabiol, B., Ponge, J.F., Toutain, F., 1995. Classification of forest humus forms
370	a French proposal. Ann. Sci. For. 52, 535-546.
371	Briones, M.J.I., Garnett, M.H., Inseon, P., 2010. Soil biology and warming play a key role in the
372	release of 'old C' from organic soils. Soil Biol. Biochem. 42, 960-967.
373	Bullinger-Weber, G., Le Bayon, R.C., Guenat, C., Gobat, J.M., 2007. Influence of some
374	physicochemical and biological parameters on soil structure formation in alluvial soils. Eur; J
375	Soil Biol. 43, 57-70.
376	Burghouts, T.B.A., Van Straalen, N.M., Bruijnzeel, L.A., 1998. Spatial heterogeneity of element and
377	litter turnover in a Bornean rain forest. J. Trop. Ecol. 14, 477-506.
378	Carpenter, D., Hodson, M.E., Eggleton, P., Kirk, C., 2007. Earthworm induced mineral weathering:
379	preliminary results. Eur. J. Soil Biol. 43, S176-S183.
380	Chaplot, V., Van Vliet-Lanoë, B., Walter, C., Curmi, P., Cooper, M., 2003. Soil spatial distribution in
381	the Armorican massif, western France: effect of soil-forming factors. Soil Sci. 168, 856-868.

382	Chapman, K., Whittaker, J.B., Heal, O.W., 1988. Metabolic and faunal activity in litters of tree
383	mixtures compared with pure stands. Agric. Ecosyst. Environ. 24, 33-40.
384	Chauvat, M., Ponge, J.F., Wolters, V., 2007. Humus structure during a spruce forest rotation:
385	quantitative changes and relationship to soil biota. Eur. J. Soil Sci. 58, 625-631.
386	Cortez, J., 1998. Field decomposition of leaf litters: relationships between decomposition rates and
387	soil moisture, soil temperature and earthworm activity. Soil Biol. Biochem. 30, 783-793.
388	Cotrufo, M.F., Ineson, P., 1996. Elevated CO ₂ reduces field decomposition rates of <i>Betula pendula</i>
389	(Roth.) leaf litter. Oecologia 106, 525-530.
390	Coûteaux, M.M., Bottner, P., Berg, B., 1995. Litter decomposition, climate and litter quality. Trends
391	Ecol. Evol. 10, 63-66.
392	Coûteaux, M.M., Kurz, C., Bottner, P., Raschi, A., 1999. Influence of increased atmospheric CO ₂
393	concentration on quality of plant material and litter decomposition. Tree Physiol. 19, 301-311.
394	Coûteaux, M.M., Sarmiento, L., Bottner, P., Acevedo, D., Thiéry, J.M., 2002. Decomposition of
395	standard plant material along an altitudinal transect (65-3968 m) in the tropical Andes. Soil
396	Biol. Biochem. 34, 69-78.
397	Crocker, R.L., Major, J., 1955. Soil development in relation to vegetation and surface age at Glacier
398	Bay, Alaska. J. Ecol. 43, 427-448.
399	Daniel, T.W., Schmidt, J., 1972. Lethal and nonlethal effects of the organic horizons of forested soils
400	on the germination of seeds from several associated conifer species of the Rocky Mountains.
401	Can. J. For. Res. 2, 179-184.
402	Davies, R.I., Coulson, C.B., Lewis, D.A., 1964. Polyphenols in plant, humus, and soil. IV. Factors
403	leading to increase in biosynthesis of polyphenols in leaves and their relationship to mull and
404	mor formation. J. Soil Sci. 15, 310-318.

105	Dupouey, J.L., Dambrine, E., Laffite, J.D., Moares, C., 2002. Irreversible impact of past land use on
106	forest soils and biodiversity. Ecology 83, 2978-2984.
107	Dwyer, L.M., Merriam, G., 1981. Infleunce of topographic heterogeneity on deciduous litter
804	decomposition. Oikos 37, 228-237.
109	Emmer, I.M., 1994. Humus form characteristics in relation to undergrowth vegetation in a <i>Pinus</i>
110	sylvestris forest. Acta Oecol. 15, 677-687.
111	Emmer, I.M., Sevink, J., 1994. Temporal and vertical changes in the humus form profile during a
112	primary succession of <i>Pinus sylvestris</i> . Plant Soil 167, 281-295.
113	Falkengren-Grerup, U., Tyler, G., 1993. Soil chemical properties excluding field-layer species from
114	beech forest mor. Plant Soil 148, 185-191.
115	Frey, B., Rieder, S.R., Brunner, I., Plötze, M., Koetzsch, S., Lapanje, A., Brandl, H., Furrer, G., 2010.
116	Weathering-associated bacteria from the Damma glacier forefield: physiological capabilities
117	and impact on granite dissolution. Appl. Environ. Microbiol. 76, 4788-4796.
118	Galvan, P., Ponge, J.F., Chersich, S., Zanella, A., 2008. Humus components and soil biogenic
119	structures in Norway spruce ecosystems. Soil Sci. Soc. Am. J. 72, 548-557.
120	Gauquelin, T., Gers, C., Deharveng, L., 1996. Physico-chemical heterogeneity of superficial soil
121	layers in conifer plantations versus original broad leaf forests in Ariege (Pyrenees, France).
122	Commun. Soil Sci. Plant. Anal. 27, 2361-2380.
123	Gégout, J.C., Coudun, C., Bailly, G., Jabiol, B., 2005. EcoPlant: a forest site database linking floristic
124	data with soil and climate variables. J. Veg. Sci. 16, 257-260.
125	Godefroid, S., Massant, W., Koedam, N., 2005. Variation in the herb species response and the humus
126	quality across a 200-year chronosequence of beech and oak plantations in Belgium. Ecography
127	28, 223-235.

128	Goldberg, D.E., 1982. The distribution of evergreen and deciduous trees relative to soil type: an
129	example from the Sierra Madre, Mexico, and a general model. Ecology 63, 942-951.
130	Gourbière, F., 1983. Pourriture blanche de la litière d'Abies alba Mill. II. Répartition spatio-
131	temporelle et activité annuelle des Basidiomycètes du genre Collybia. Rev. Ecol. Biol. Sol 20,
132	461-474.
133	Graefe, U., 2007. Gibt es in Deutschland die Humusform Amphi? Mitt. Dtsch. Bodenk. Ges. 110, 459-
134	460.
135	Graefe, U., Beylich, A., 2006. Humus forms as tool for upscaling soil biodiversity data to landscape
136	level? Mitt. Dtsch. Bodenk. Ges. 108, 6-7.
137	Green, R.N., Trowbridge, R.L., Klinka, K., 1993. Towards a taxonomic classification of humus forms.
138	For. Sci. Monogr. 29, 1-49.
139	Hansen, R.A., 1999. Red oak litter promotes a microarthropod functional group that accelerates its
140	decomposition. Plant Soil 209, 37-45.
141	Hättenschwiler, S., Hagerman, A.E., Vitousek, P.M., 2003. Polyphenols in litter from tropical montane
142	forests across a wide range in soil fertility. Biogeochemistry 64, 129-148.
143	Hölscher, D., Schade, E., Leuschener, C., 2001. Effects of coppicing in temperate deciduous forests on
144	ecosystem nutrient pools and soil fertility. Basic Appl. Ecol. 2, 155-164.
145	Hoogerkamp, M., Rogaar, H., Eijsackers, H.J.P., 1983. Effect of earthworms on grassland on recently
146	reclaimed polder soils in the Netherlands. In: Satchell, J.E. (Ed.), Earthworm Ecology: from
147	Darwin to Vermiculture. Chapman and Hall, London, pp. 85-105.
148	IUSS, 2006. IUSS Working Group World Reference Base for Soil Resources 2006. FAO, Rome, Italy.
149	Jabiol, B., Brêthes, A., Ponge, J.F., Toutain, F., Brun, J.J., 2007. L'Humus sous toutes ses Formes,
150	seconde édition. AgroParisTech-ENGREF, Nancy.

451	Kenkel, N.C., 2006. On selecting an appropriate multivariate analysis. Can. J. Plant Sci. 86, 663-676.
452	Kindel, A., Garay, I., 2002. Humus form in ecosystems of the Atlantic Forest, Brazil. Geoderma 108,
453	101-118.
454	Klinka, K., Wang, Q., Carter, R.E., 1990. Relationships among humus forms, forest floor nutrient
455	properties, and understory vegetation. For. Sci. 36, 564-581.
456	Koerner, W., Dupouey, J.L., Dambrine, E., Benoît, M., 1997. Influence of past land use on the
457	vegetation and soils of present day forest in the Vosges mountains, France. J. Ecol. 85, 351-
458	358.
459	Kounda-Kiki, C., Vaçulik, A., Ponge, J.F., Sarthou, C., 2006. Humus profiles under main vegetation
460	types in a rock savanna (Nouragues inselberg, French Guiana). Geoderma 136, 819-829.
461	Kuuluvainen, T., Hokkannen, T.J., Järvinen, E., Pukkala, T., 1993. Factors related to seedling growth
462	in a boreal Scots pine stand: a spatila analysis of a vegetation-soil system. Can. F. For. Res.
463	23, 2101-2109.
464	Kuuluvainen, T., Hokkannen, T.J., Pukkala, T., Järvinen, E., 1994. A zone-of-influence model to
465	predict the effect of trees on the spatial distribution of understorey vegetation and soil
466	properties in a boreal Scots pine stand. In: Rennolls, K. (Ed.), Stochastic Spatial Models in
467	Forestry. The University of Greenwich, London, pp. 143-152.
468	Lalanne, A., Bardat, J., Lalanne-Amara, F., Gautrot, T., Ponge, J.F., 2008. Opposite responses of
469	vascular plant and moss communities to changes in humus form, as expressed by the Humus
470	Index. J. Veg. Sci. 19, 645-652.
471	Lalanne, A., Bardat, J., Lalanne-Amara, F., Ponge, J.F., 2010. Local and regional trends in the ground
472	vegetation of beech forests. Flora 205, 484-498.

473	Leuschner, C., Rode, M.W., Danner, E., Lübbe, K., Clauβ, C., Margraf, M., Runge, M., 1993. Soil
474	profile alteration and humus accumulation during heathland-forest succession in NW
475	Germany. Scripta Geobot. 21, 73-84.
476	Loranger, G., Ponge, J.F., Imbert, D., Lavelle, P., 2002. Leaf decomposition in two semi-evergreen
477	tropical forests: influence of litter quality. Biol. Fertil. Soils 35, 247-252.
478	Marland, G., Pielke Sr, R.A., Apps, M., Avissar, R., Betts, R.A., Davis, K.J., Frumhoff, P.C., Jackson,
479	S.T., Joyce, L.A., Kauppi, P., Katzenberger, J., McDicken, K.G., Neilson, R.P., Niles, J.O.,
480	Niyogi, D.S., Norby, R.J., Pena, N., Sampson, N., Xue, Y., 2003. The climatic impacts of land
481	surface change and carbon management, and the implications for climate-change mitigation
482	policy. Clim. Pol. 3, 149-157.
483	Milleret, R., Le Bayon, R.C., Lamy, F., Gobat, J.M., Boivin, P., 2009. Impact of roots, mycorrhizas
484	and earthworms on soil physical properties as assessed by shrinkage analysis. J. Hydrol. 373,
485	499-507.
486	Nicolai, V., 1988. Phenolic and mineral content of leaves influences decomposition in European forest
487	ecosystems. Oecologia 75, 575-579.
488	Nihlgård, B., 1971. Pedological inflrunce of spruce planted on former beech forest soils in Scania,
489	South Sweden. Oikos 22, 302-314.
490	Northup, R.R., Dahlgren, R.A., McColl, J.G., 1998. Polyphenols as regulators of plant-litter-soil
491	interactions in northern California's pygmy forest: a positive feedback? Biogeochemistry 42,
492	189-220.
493	Northup, R.R., Dahlgren, R.A., Yu, Z., 1995. Intraspecific variation of conifer phenolic concentration
494	on a marine terrace soil acidity gradient: a new interpretation. Plant Soil 171, 255-262.
495	Ovington, J.D., 1954. Studies of the development of woodland conditions under different trees. II. The
496	forest floor. J. Ecol. 42, 71-80.

Peltier, A., Ponge, J.F., Jordana, R., Ariño, A., 2001. Humus forms in Mediterranean scrublands with 497 498 Aleppo pine. Soil Sci. Soc. Am. J. 65, 884-896. Perry, D.A., 1995. Self-organizing systems across scales. Trends Ecol. Evol. 10, 241-244. 499 500 Ponge, J.F., 2003. Humus forms in terrestrial ecosystems: a framework to biodiversity. Soil Biol. 501 Biochem. 35, 935-945. 502 Ponge, J.F., André, J., Zackrisson, O., Bernier, N., Nilsson, M.C., Gallet, C., 1998. The forest 503 regeneration puzzle: biological mechanisms in humus layer and forest vegetation dynamics. 504 Bioscience 48, 523-530. Ponge, J.F., Arpin, P., Sondag, F., Delecour, F., 1997. Soil fauna and site assessment in beech stands 505 506 of the Belgian Ardennes. Can. J. For. Res. 27, 2053-2064. 507 Ponge, J.F., Chevalier, R., 2006. Humus Index as an indicator of forest stand and soil properties. For. 508 Ecol. Manag. 233, 165-175. 509 Ponge, J.F., Chevalier, R., Loussot, P., 2002. Humus Index: an integrated tool for the assessment of forest floor and topsoil properties. Soil Sci. Soc. Am. J. 66, 1996-2001. 510 511 Ponge, J.F., Patzel, N., Delhaye, L., Devigne, E., Levieux, C., Beros, P., Wittebrodt, R., 1999. 512 Interactions between earthworms, litter and trees in an old-growth beech forest. Biol. Fertil. Soils 29, 360-370. 513 514 Rangel, A.F., Madero, E., Thomas, R.J., Friesen, D.K., Decaëns, T., 1999. Ion exchange properties of 515 casts of the anecic earthworm (Martiodrilus carimaguensis Jiménez and Moreno) in a 516 Colombian savanna Oxisol. Pedobiologia 43, 795-801. 517 Read, D.J., 1992. The mycorrhizal fungal community with special reference to nutrient mobilization. 518 In: Carroll, G.C., Wicklow, D.T. (Eds.), The Fungal Community. Dekker, New York, pp. 631-652. 519

520	Riha, S.J., James, B.R., Senesac, G.P., Pallant, E., 1986. Spatial variability of soil pH and organic
521	matter in forest plantations. Soil Sci. Soc. Am. J. 50, 1347-1352.
522	Roe, G.H., 2005. Orographic precipitation. Annu. Rev. Earth Planet. Sci. 33, 645-671.
523	Rosenzweig, C., Karoly, D., Vicarelli, M., Neofotis, P., Wu, Q., Casassa, G., Menzel, A., Root, T.L.
524	Estrella, N., Seguin, B., Tryjanowski, P., Liu, C., Rawlins, S., Imeson, A., 2008. Attributing
525	physical and biological impacts to anthropogenic climate change. Nature 453, 353-358.
526	Sadaka, N., Ponge, J.F., 2003. Climatic effects on soil trophic networks and the resulting humus
527	profiles in holm oak (Quercus rotundifolia) forests in the High Atlas of Morocco as revealed
528	by correspondence analysis. Eur. J. Soil Sci. 54, 767-777.
529	Sagot, C., Brun, J.J., Grossi, J.L., Chauchat, J.H., Boudin, G., 1999. Earthworm distribution and
530	humus forms in the development of a semi-natural alpine spruce forest. Eur. J. Soil Biol. 35,
531	163-169.
532	Salmon, S., Artuso, N., Frizzera, L., Zampedri, R., 2008. Relationships between soil fauna
533	communities and humus forms: reponse to forest dynamics and solar radiation. Soil Biol.
534	Biochem. 40, 1707-1715.
535	Scheu, S., Schulz, E., 1996. Secondary succession, soil formation and development of a diverse
536	community of oribatids and saprophagous soil macro-invertebrates. Biodivers. Conserv. 5,
537	235-250.
538	Schlesinger, W.H., 1977. Carbon balance in terrestrial detritus. Ann. Rev. Ecol. Syst. 8, 51-81.
539	Switzer, G.L., Shelton, M.G., Nelson, L.E., 1979. Successional development of the forest floor and
540	soil surface on upland sites of the East Gulf coastal plain. Ecology 60, 1162-1171.
541	Tagger, S., Périssol, C., Criquet, S., Aubert, G., Neville, P., Le Petit, J., Toutain, F., 2008.
542	Characteization of an amphimull under Mediterranean evergreen oak forest (<i>Quercus ilex</i>):
543	micromorphological and biodynamic descriptions. Can. I. For. Res. 38, 268-277

544	Ter Braak, C.J.F., Wiertz, J., 1994. On the statistical analysis of vegetation change: a wetland affected
545	by water extraction and soil acidification. J. Veg. Sci. 5, 361-372.
546	Thimonier, A., Dupouey, J.L., Bost, F., Becker, M., 1994. Simultaneous eutrophication and
547	acidification of a forest ecosystem in North-East France. New Phytol. 126, 533-539.
548	Titeux, H., Delvaux, B., 2009. Experimental study of DOC, nutrients and metals release from fores
549	floors developed under beech (Fagus sylvatica L.) on a Cambisol and a Podzol. Geoderma
550	148, 291-298.
551	Turk, J.K., Goforth, B.R., Graham, R.C., Kendrick, K.J., 2008. Soil morphology of a debris flow
552	chronosequence in a coniferous forest, southern California, USA. Geoderma 146, 157-165.
553	Turner, B.F., White, A.F., Brantley, S.L., 2010. Effects of temperature on silicate weathering: solute
554	fluxes and chemical weathering in a temperate rain forest watershed, Jamieson Creek, British
555	Columbia. Chem. Geol. 269, 62-78.
556	Ulrich, B., 1987. Stability, elasticity, and resilience of terrestrial ecosystems with respect to matter
557	balance. In: Schulze, E.D., Zwölfer, H. (Eds.), Potentials and Limitations of Ecosystem
558	Analysis. Ecol. Stud. 61, 11-49.
559	Van Breemen, N., 1993. Soils as biotic constructs favouring net productivity. Geoderma 57, 183-211.
560	Van Breemen, N., Lundström, U.S., Jongmans, A.G., 2000. Do plants drive podzolization via rock-
561	eating mycorrhizal fungi? Geoderma 94, 163-171.
562	Van Calster, H., Baeten, L., De Schrijver, A., De Keersmaeker, L., Rogister, J.E., Verheyen, K.,
563	Hermy, M., 2007. Management driven changes (1967-2005) in soil acidity and the
564	understorey plant community following conversion of a coppice-with-standards forest. For.
565	Ecol. Manag. 241, 258-271.
566	Van den Wollenberg, A.L., 1977. Redundancy analysis: an alternative for canonical correlation
567	analysis. Psychometrika 42, 207-219.

800	vetter, M., Wirth, C., Bottcher, H., Churkina, G., Schulze, E.D., Wutzler, T., Weber, G., 2005.
569	Partitioning direct and indirect human-induced effects on carbon sequestration of managed
570	coniferous forests using model simulations and forest inventories. Glob. Change Biol. 11, 810
571	827.
572	Vitousek, P.M., 1984. A general theory of forest nutrient dynamics. In: Ågren, G.I. (Ed.), State and
573	Change of Forest Ecosystems: Indicators in Current Research. Swedish University of
574	Agricultural Sciences, Department of Ecology and Environmental Research, Report no. 13,
575	pp. 121-135.
576	Vitousek, P.M., Turner, D.R., Parton, W.J., Sanford, R.L., 1994. Litter decomposition on the Mauna
577	Loa enviromental matrix, Hawai'i: patterns, mechanisms, and models. Ecology 75, 418-429.
578	Walther, G.R., Berger, S., Sykes, M.T., 2005. An ecological 'footprint' of climate change. Proc. R.
579	Soc. Lond. B Biol. Sci. 272, 1427-1432.
580	Wardle, D.A., Bardgett, R.D., Klironomos, J.N., Setälä, H., Van der Putten, W.H., Wall, D.H., 2004.
581	Ecological linkages between aboveground and belowground biota. Science 304, 1629-1633.
582	Wardle, D.A., Lavelle, P., 1997. Linkages between soil biota, plant litter quality and decomposition.
583	In: Cadish, G., Giller, K.E. (Eds.), Driven by Nature: Plant Litter Quality and Decomposition.
584	CAB International, Wallingford, pp. 107-124.
585	Wardle, D.A., Nilsson, M.C., Zackrisson, O., Gallet, C., 2003. Determinants of litter mixing effects in
586	a Swedish boreal forest. Soil Biol. Biochem. 35, 827-835.
587	Wilcox, C.S., Domínguez, J., Parmelee, R.W., Mccartney, D.A., 2002. Soil carbon and nitrogen
588	dynamics in Lumbricus terrestris L. middens in four arable, a pasture, and a forest
589	ecosystems. Biol. Fertil. Soils 36, 26-34.
590	Williams, J.Z., Bandstra, J.Z., Pollard, D., Brantley, S.L., 2010. The temperature dependence of
591	feldspar dissolution determined using a coupled weathering-climate model for Holocene-aged
592	loess soils Geoderma 156, 11-19

593	Wilson, S.McG., Pyatt, D.G., Malcolm, D.C., Connolly, T., 2001. The use of ground vegetation and
594	humus type as indicators of soil nutrient regime for an ecological site classification of British
595	forests. For. Ecol. Manag. 140, 101-116.
596	Wironen, M., Moore, T.R., 2006. Exotic earthworm invasion increases soil carbon and nitrogen in an
597	old-growth forest in southern Quebec. Can. J. For. Res. 36, 845-854.
598	Wolters, V., 1999. Allium ursinum litter triggering decomposition on a beech forest floor: the effect of
599	earthworms. Pedobiologia 43, 528-536.
600	Zanella, A., Jabiol, B., Ponge, J.F., Sartori, G., De Waal (R.), Van Delft, B., Graefe, U., Cools, N.,
601	Katzensteiner, K., Hager, H., English, M., Brêthes, A., 2009. Toward a European humus
602	forms reference base. Stud. Trentini Sci. Nat. 85, 145-151.
603	Zhang, D., Hui, D., Luo, Y., Zhou, G., 2008. Rates of litter decomposition in terrestrial ecosystems:
604	global patterns and controlling factors. J. Plant Ecol. 1, 85-93.
605	

606	
607	Figure captions
608	
609	Figure 1. Distribution of the 3441 forest plots selected within the EcoPlant database over the French
610	continental territory.
611	
612	Figure 2. Total Redundancy Analysis (RDA): projection of dependent variables (9 humus forms as
613	dummy variables and the Humus Index as discrete variable) in the F1-F3 plane of canonical
614	axes
615	
616	Figure 3. Diagram showing the linear relationship between the Humus Index and the first canonical
617	axis (F1) of total RDA.
618	
619	Figure 4. Total Redundancy Analysis (RDA): projection of independent variables (148 variables
620	describing geology, climate, soil type, geography and woody flora) in the F1-F3 plane.
621	Environmental variables are described in Table 1. Tree species (listed in the Appendix) were
622	represented as black dots, given their position not far enough from the origin. A more detailed
623	view of this zone, showing plant codes (see Appendix), was inserted for the sake of clarity.
624	
625	Figure 5. Distribution of humus forms and average values of the Humus Index according to geology
626	(a), mean July temperature (b) and forest types (c).
627	

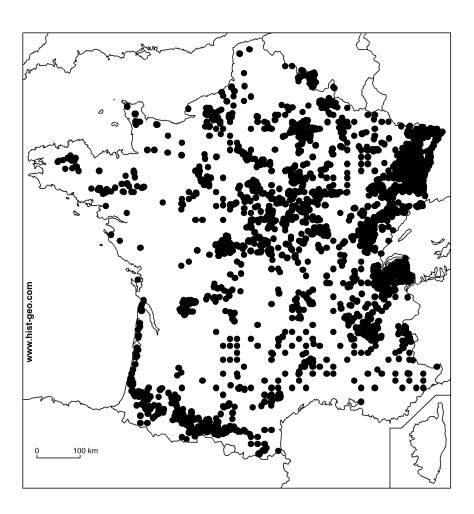
Table 1. Average values of quantitative variables (geography, climate) and percent occurrence of dummy variables (geology, pedology) used in Redundance Analysis (RDA) in each geographical region covered by the study.

Geographical regions were also included as dummy variables (refer to text for further details)

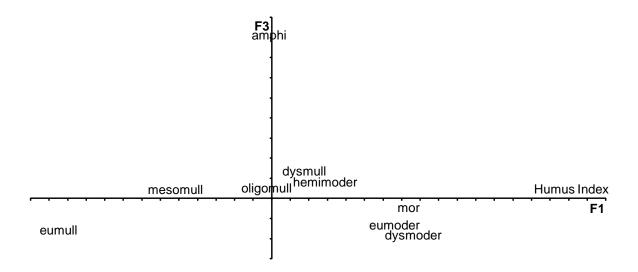
Variable name	Meaning	Brittany	Northern continental plains	Vosges	Jura	Paris basin	Massif Central	Alps	Pyrenees	Rhone valley	Aquitaine basin	Mediterranean basin
		(n = 99)	(n = 654)	(n = 472)	(n = 171)	(n = 971)	(n = 229)	(n = 417)	(n = 151)	(n = 18)	(n = 247)	(n = 15)
Geography:												
Longitude	Lambert II extended X	281307	900896	952636	893364	614624	673735	906434	494659	821386	414911	783533
Latitude	coordinates (m) Lambert II extended Y coordinates (m)	2397578	2356856	2377920	2227127	2359891	2044778	2067732	1771497	2053854	1907341	1876533
Climate:												
Mean temperature	Mean annual temperature	11°C	10°C	8°C	9°C	10°C	9°C	7°C	10°C	11°C	12°C	13°C
January temperature	Mean January temperature	5°C	1°C	-0.2°C	0.4°C	3°C	1.5°C	-1.3°C	4°C	2.4°C	6°C	5°C
July temperature	Mean July temperature	17°C	19°C	17°C	18°C	18°C	17°C	16°C	18°C	21°C	20°C	22°C
Altitude	Elevation (m)	96	252	617	596	161	743	1277	834	290	157	280
Rainfall	Mean annual rainfall (mm)	894	854	1279	1307	744	1202	1386	1101	938	969	855
Water balance	Rainfall:potential evaporation (May to September) Thornthwaite index	-175	-124	28	69	-183	-30	122	-39	-119	-154	-251
Aridity index	Rainfall:temperature Martonne index	43	43	71	70	37	65	84	55	44	43	38
Parent rock:												
Acid	Acid silicate rocks	52%	41%	91%	9%	66%	74%	30%	57%	39%	73%	13%
Neutral	Weakly acidic silicate rocks	46%	0%	6%	0%	2%	19%	5%	8%	0%	0%	0%
Alkaline	Calcareous rocks	2%	59%	3%	91%	31%	4%	65%	35%	61%	26%	87%
Soil type (AFES):	Soil type (WRB):											
Alocrisol	Cambisol (Hyperdystric)	37%	7%	27%	4%	8%	31%	14%	12%	0%	12%	0%
Andosol	Andosol	0%	0.0%	0%	0%	0%	0.4%	0%	0%	0%	0%	0%
Arenosol	Arenosol	1%	1%	0%	0%	0.1%	0%	0%	0%	0%	6%	0%
Brunisol	Cambisol	19%	21%	36%	25%	17%	31%	23%	31%	17%	21%	7%
Calcisol	Cambisol (Hyperautric)	0%	8%	1%	17%	8%	1%	12%	15%	11%	13%	27%
Calcosol	Cambisol (Calcaric)	0%	10%	0.4%	14%	6%	0.4%	10%	3%	6%	6%	13%
Colluviosol	RSG (Colluvic)	1%	3%	2%	7%	2%	3%	6%	0%	28%	0.4%	0%
Dolomitisol	Cambisol (Dolomitic)	0%	0%	0%	0%	0%	0%	0%	1%	0%	0%	7%
Fluviosol	Fluviosol	0%	15%	1%	0%	1%	1%	2%	1%	17%	3%	0%
Histosol	Histosol	0%	0.2%	0%	0%	0.1%	0%	0%	0%	0%	0%	0%
Lithosol	Leptosol	0%	0.3%	1%	0%	0.1%	2%	3%	3%	0%	0%	13%
Luvisol	Luvisol	2%	6%	0.2%	4%	14%	3%	2%	6%	11%	6%	0%
Neoluvisol	Cambisol (Luvic)	9%	9%	3%	9%	11%	2%	3%	12%	6%	9%	0%
Organosol	Umbrisol (Folic)	0%	0.3%	0.2%	6%	0%	1%	6%	4%	0%	0%	0%
Pelosol	Regosol (Clavic)	0%	3%	0%	1%	2%	0%	0%	0%	0%	0%	0%
Peyrosol	suffix qualifier Episkeletic	0%	0.3%	3%	1%	1%	0%	1%	5%	0.0%	0.4%	0%
Planosol	Planosol	0%	1%	0%	0%	6%	0%	0%	0%	0%	0.4%	0%
Podzosol	Podzol	17%	3%	22%	1%	14%	16%	7%	5%	0%	11%	0%
Rankosol	Leptosol	5%	0.3%	3%	0%	0.2%	6%	2%	2%	0%	0%	7%
Redoxisol	Stagnosol	7%	3%	0.4%	0%	5%	1%	1%	0%	0%	4%	0%
Reductisol	Gleysol	1%	3%	1%	1%	1%	0.4%	1%	0%	0%	4%	0%
Regosol	Regosol	0%	0.3%	0%	0%	0%	0%	0.2%	0%	0%	1%	7%
Rendisol	Leptosol (Rendzic)	0%	1%	0.2%	6%	1%	0.4%	3%	1%	6%	2%	0%
Rendosol	Leptosol (Rendzic)	0%	5%	0.2%	6%	3%	0%	5%	1%	0%	2%	20%

Appendix. Codes and names of woody plant species used for RDA analysis

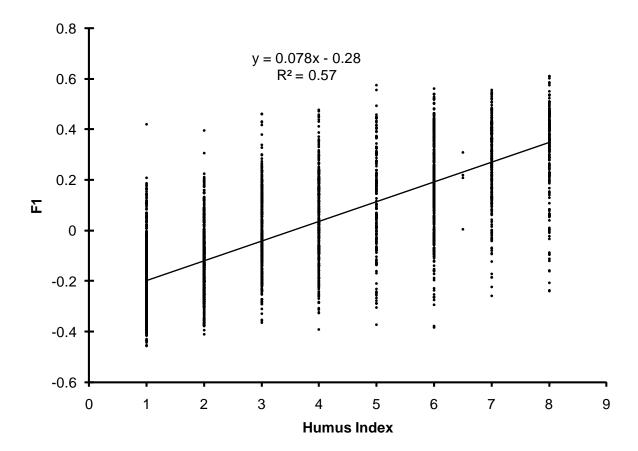
Aal	Abies alba
Agr	Abies grandis
Aca	Acer campestre
Amo Ama	Acer monspessulanum Acer monspessulanum subsp. martinii
Ane	Acer monspessauanum suosp. martinu Acer negundo
Aop	Acer opalus
Apl	Acer platanoides
Aps	Acer pseudoplatanus
Ahi Aco	Aesculus hippocastanum Alnus cordata
Agl	Alnus glutinosa
Ain	Alnus incana
Bpe	Betula pendula
Bsp Cbe	Betula sp. Carpinus betulus
Csa	Castanea sativa
Cat	Cedrus atlantica
Cse	Cupressus sempervirens
Fsy Fan	Fagus sylvatica Fraxinus angustifolia
Fox	Fraxinus angustifolia subsp. oxycarpa
Fex	Fraxinus excelsior
For	Fraxinus ornus
Iaq Jni	llex aquifolium
Jre	Juglans nigra Juglans regia
Lde	Larix decidua
Ltu	Liriodendron tulipifera
Msy	Malus sylvestris
Oca Pab	Ostrya carpinifolia Picea abies
Psi	Picea sitchensis
Pce	Pinus cembra
Pha	Pinus halepensis
Pni Pla	Pinus nigra Pinus nigra subsp. laricio
Pns	Pinus nigra subsp. nigra
Ppi	Pinus pinaster
Ppa	Pinus pinea
Pst Psy	Pinus strobus Pinus sylvestris
Pun	Pinus uncinata
Pac	Platanus acerifolia
Psp	Platanus sp.
Pal Pca	Populus alba Populus canescens
Pna	Populus nigra
Pos	Populus sp.
Ptr	Populus tremula
Pxc Pav	Populus x-canadensis Prunus avium
Prs	Prunus sp.
Pme	Pseudotsuga menziesii
Pco	Pyrus communis
Ppy	Pyrus pyraster
Pys Qce	Pyrus sp. Quercus cerris
Qhu	Quercus humilis
Qil	Quercus ilex
Qpe Qpy	Quercus petraea Ouercus pyrenaica
Qpy Qro	Quercus pyrenaica Quercus robur
Qru	Quercus rubra
Qsp	Quercus sp.
Qsu Oca	Quercus v-calvescens
Qca Rps	Quercus x-calvescens Robinia pseudoacacia
Sal	Salix alba
Sca	Salix caprea
Ssp Sar	Salix sp. Sorbus aria
Sau	Sorbus arta Sorbus aucuparia
Sdo	Sorbus domestica
Sla	Sorbus latifolia
Smo	Sorbus mougeotii
Ssp Sto	Sorbus sp. Sorbus torminalis
Sin	Sorbus x-intermedia
Tba	Taxus baccata
Tpl	Thuja plicata
Tco Tpl	Tilia cordata Tilia platyphyllos
Tvu	Tilia piatypnytios Tilia x-vulgaris
Ugl	Ulmus glabra
T 71	Ulmus laevis
Ula Umi	Ulmus minor



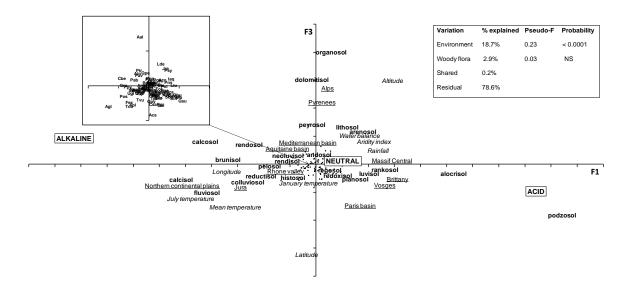
632 Fig. 1



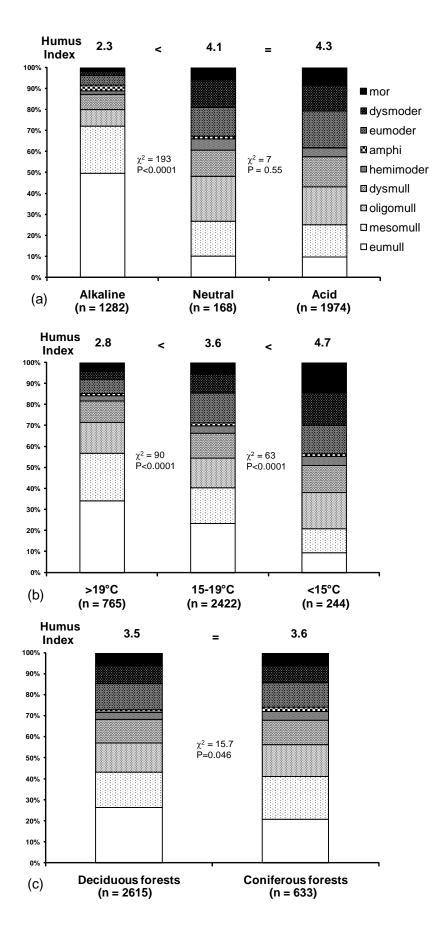
635 Fig. 2



638 Fig. 3



641 Fig. 4



644 Fig. 5