
LEESU (Université Paris Est, AgroParisTech) Lebanese Atomic Energy Commission (Lebanese CNRS)





Water uses and wastewater management in Lebanon

Darine Geara-Matta, Catherine Lorgeoux, Antoine Samrani, Ghassan Chebbo and Régis Moilleron





Introduction

• Water demand

• Wastewater management

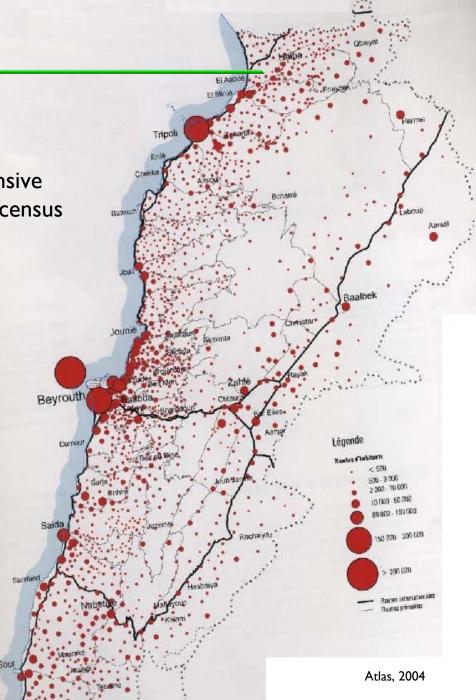
Conclusion and perspectives

Introduction

Year	Population	
1932	793,000	Comprehensi
2006	3,900,000	Estimation
2025	4,600,000	

60% of the population lives in the narrow coastal strip, i.e. 8% area of Lebanon





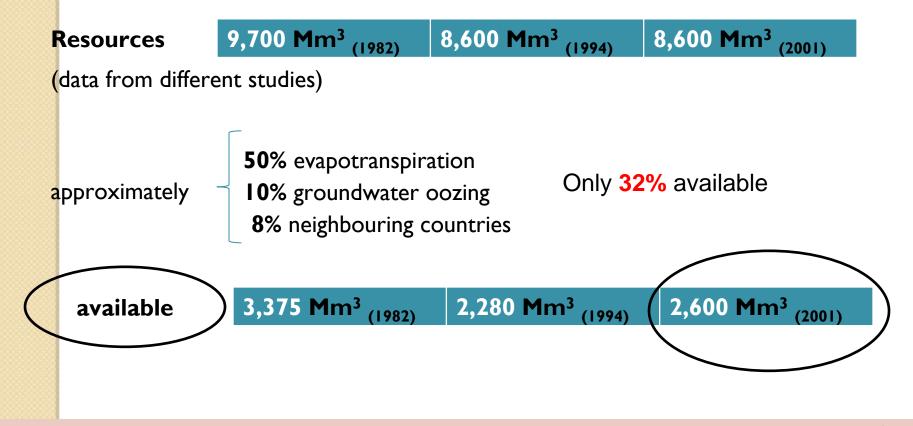


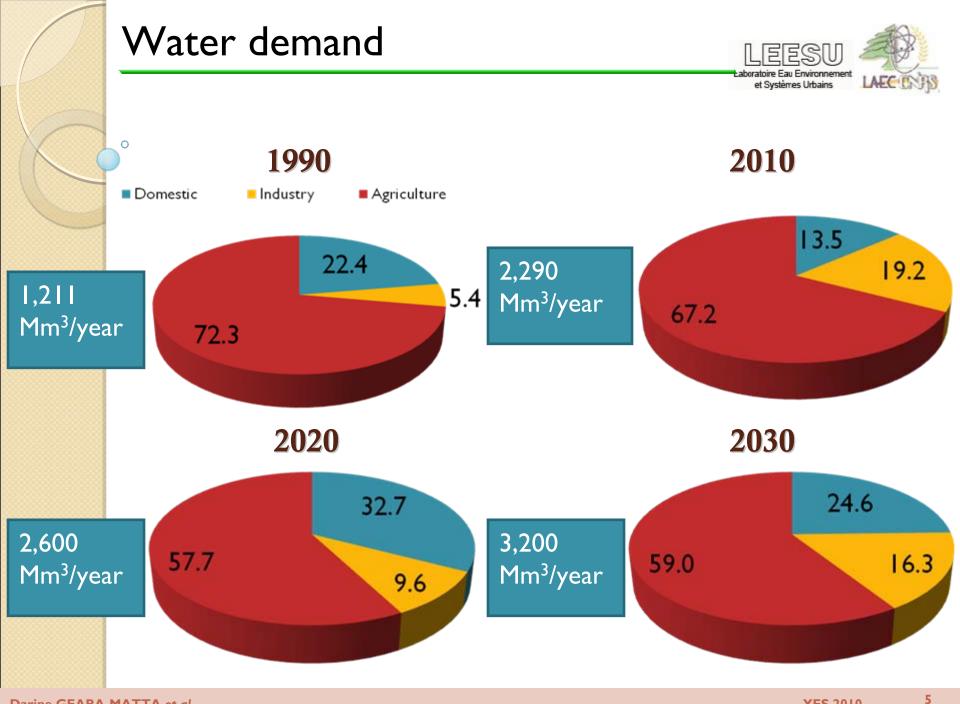
0



National water resources

Water resources of Lebanon derived mainly from rainwater and snow smelting





Darine GEARA-MATTA et al.



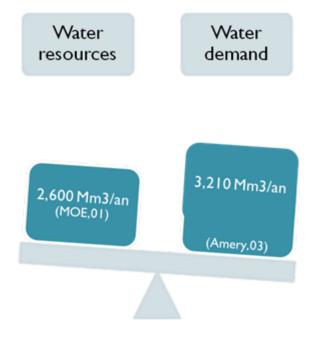
Water demand



From 2000 (tomorrow !), Lebanon is going to face a water crisis since water demand will be higher than water resources

By 2030 Water demand will be $\times 1.4$ available water resources

Change habits on water consumption... Water and Wastewater Management





Government plans

To date, little information is available in terms of wastewater management

Wastewater treatment study is conducted by CDR and MoEW

- Determination of sewer networks necessary for the collection of domestic wastewater, in a way that relies as much as possible on gravity transportation
- Determination of the characteristics of the coastal WWTPs sea outfalls
- Construction of WWTPs and determination of adequate treatment technology

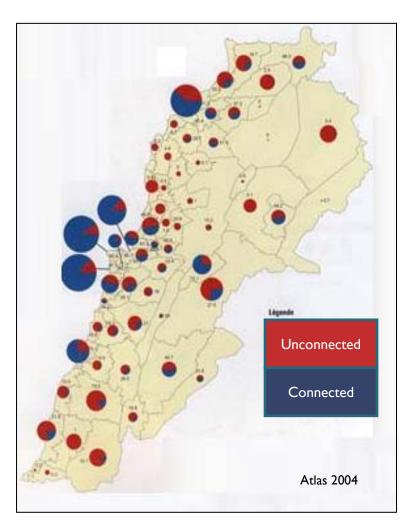


Collection networks

Less than 60% of the nearly half-a-million buildings in Lebanon are connected to a sewer network

Beyrouth (98.3%) Beyrouth suburbs (89.3%) North (53.5%), South (42.1%) Bekaa (41.1%), Mount of Lebanon (33.9%).

Cesspools and septic tanks directly into rivers and streams and underground







Wastewater disposal

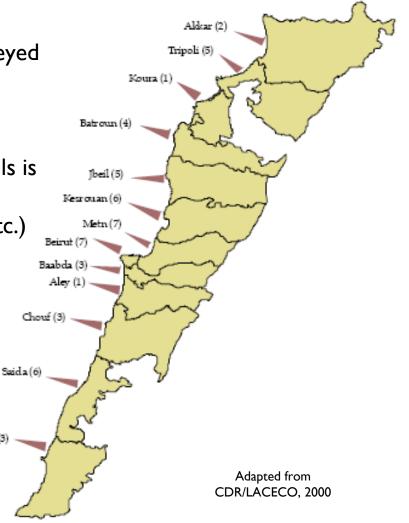
Number of sea outfalls (53) has been surveyed

but

no information on the state of these outfalls is available (i.e., length, dimensions, loading volume, etc.)

Sour (3)

=> Impact on Mediterranean Sea









WWTP planned project

• 12 Coastal WWTPs: Abdeh, Tripoli, Chekka, Batroun, Jbeil, Kesrouan, Dora , Ghadir, Chouf, Saida, Tyre

• 20 Inland WWTPs: Zahle, Baalbek and Nabatiyah (Litani River protection)

80 % raw wastewater would be treated (horizon 2020)

ш


To date: WWTP Ghadir





 Southern suburbs of Beirut and its surroundings + septic tank septage and leachate from the Naameh landfill (areas not connected)

- Capacity max 2.6 m³/s min 1.1 m³/s.
- Effluents discharged at 2.6 km from coastal area
- Preliminary treatment




To date: WWTP Ghadir

	Effluent	Std
BOD mg/L	257	25
COD mg/L	559	125

No primary treatment nor secundary treatment !!!!







Ó

To date: Community-based WWTPsless



- Functional (2002)
- Flow 0.003 m³/s
- Effluent reuse in agriculture

Delays in wastewater works municipalities and communities wastewater collection and treatment (USAID)

Some of these community-based projects coincide with the plans of the national program, (Qobayat)

Effluent quality does not comply with the national standards for discharge into surface or sea water



Problem faced: Low construction quality Lack of sufficient budgets



Conclusion



•Water sector _____ Lack of infrastructure

- Little information on the wastewater quality in Lebanon is available
 Academic researches not necessary representative on a national scale
 - Screening of wastewater of sewage collectors located along the Lebanese coast should be monitored
 - Establish a database, not yet existing, on the wastewater quality in Lebanon
 - Assess the efficiency of planned wastewater treatment plants.

0



Current situation of planned projects

Secondary wastewater treatment plant in Lebanon

Under Execution	Under Preparation	No funding secured
12	17	3



Networks: fond already available for construction of water and wastewater in Baalbeck and surrounding areas



