

### Reply to: "Tropical cirrus and water vapor: an effective Earth infrared iris feedback?

M.-D. Chou, R. S. Lindzen, A. Y. Hou

### ▶ To cite this version:

M.-D. Chou, R. S. Lindzen, A. Y. Hou. Reply to: "Tropical cirrus and water vapor: an effective Earth infrared iris feedback?. Atmospheric Chemistry and Physics Discussions, 2002, 2 (1), pp.173-180. hal-00300823

HAL Id: hal-00300823

https://hal.science/hal-00300823

Submitted on 18 Jun 2008

**HAL** is a multi-disciplinary open access archive for the deposit and dissemination of scientific research documents, whether they are published or not. The documents may come from teaching and research institutions in France or abroad, or from public or private research centers.

L'archive ouverte pluridisciplinaire **HAL**, est destinée au dépôt et à la diffusion de documents scientifiques de niveau recherche, publiés ou non, émanant des établissements d'enseignement et de recherche français ou étrangers, des laboratoires publics ou privés.

Atmos. Chem. Phys. Discuss., 2, 173–180, 2002 www.atmos-chem-phys.org/acpd/2/173/
© European Geophysical Society 2002



# Reply to: "Tropical cirrus and water vapor: an effective Earth infrared iris feedback?"

M.-D. Chou<sup>1</sup>, R. S. Lindzen<sup>2</sup>, and A. Y. Hou<sup>1</sup>


Received: 21 November 2001 – Accepted: 28 January 2002 – Published: 14 February 2002 Correspondence to: M.-D. Chou (chou@climate.gsfc.nasa.gov)

### **ACPD**

2, 173-180, 2002

Reply to: "Tropical cirrus and water vapor"

M.-D. Chou et al.



© EGS 2002

<sup>&</sup>lt;sup>1</sup>Laboratory for Atmospheres, NASA/Goddard Space Flight Center, Greenbelt, MD 20771, USA

<sup>&</sup>lt;sup>2</sup>Dept. of Earth, Atmospheric, and Planetary Sciences, Massachusetts Institute of Technology, Cambridge, MA 02139, USA

#### **Abstract**

In assessing the iris effect suggested by Lindzen et al. (2001), Fu et al. (2001, 2002) found that the response of high-level clouds to the sea surface temperature had an effect of reducing the climate sensitivity to external radiative forcing, but the effect was not as strong as Lindzen et al. (2001) found. The approach of Fu et al. (2001, 2002) to specifying longwave emission and cloud albedos appears to be inappropriate, and the derived cloud optical properties may not have real physical meaning. The cloud albedo calculated by Fu et al. (2001, 2002) is too large for cirrus clouds and too small for boundary layer clouds, which underestimates the iris effect.

#### 1. Introduction

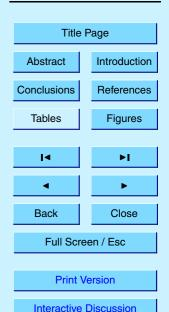
In assessing the iris effect suggested by Lindzen et al. (2001) (hereafter LCH), Fu et al. (2001, 2002) (hereafter FBH) found that the response of high-level clouds to the sea surface temperature had an effect of reducing the climate sensitivity to external radiative forcing, but the effect was not as strong as LCH found. This weaker reduction in climate sensitivity was due to the smaller contrasts in albedos and effective emitting temperatures between cirrus clouds and the neighboring regions. FBH specified the albedos and the outgoing longwave radiation (OLR) in the LCH 3.5-box radiative-convective model by requiring that the model radiation budgets at the top of the atmosphere be consistent with that inferred from the Earth Radiation Budget Experiment (ERBE) (Barkstrom, 1984). In point of fact, the constraint by radiation budgets alone is not sufficient for deriving the correct contrast in radiation properties between cirrus clouds and the neighboring regions, and the approach of FBH to specifying those properties is, we feel, inappropriate for assessing the iris effect.

#### **ACPD**

2, 173-180, 2002

# Reply to: "Tropical cirrus and water vapor"

M.-D. Chou et al.



© EGS 2002

#### Albedo contrast between cirrus and boundary-layer clouds

In the LCH 3.5-box model for studying the iris effect, the tropics is divided into a moist region and a dry region. Each region covers half of the tropics. The moist region is further divided into a region covered with high-level cirrus clouds (cloudy moist) and a region without cirrus clouds (clear moist). The areal coverage of the former is assumed to be 22% of the tropics and the latter 28%. The low-level boundary clouds are assumed to have an areal coverage of 25% throughout the tropics. In the cloudy-moist region, the low-level boundary clouds overlap with the high-level cirrus clouds. The iris effect depends primarily on the contrast among the longwave emission and albedo of the three tropical regions. The specification of the areal coverage, as well as the specification of the effective emitting temperatures and cloud albedos, are required to be consistent with the overall ERBE radiation budgets.

FBH estimated the OLR of the dry region and the clear-moist region from radiation model calculations with appropriate temperature and humidity profiles for the tropics. The OLR of the cloudy-moist region was then derived by requiring that the mean OLR of the model tropics be the same as that of the ERBE, which is 255 W m<sup>-2</sup>. Based on both ERBE data and model calculations, they assumed that the effect of high cirrus clouds on the shortwave and longwave radiation (or cloud radiative forcing, CRF) nearly cancelled each other, and the net effect on the radiation budget at the top of the atmosphere was negligible. They then derived the albedos of the high-level cirrus clouds and the low-level boundary-layer clouds by requiring that the following two conditions were met. (1) The radiative forcing of high-level clouds for shortwave radiation and longwave radiation was equal in the cloudy-moist region. (2) The mean albedo of the tropics was equal to the ERBE-inferred value of 0.241.

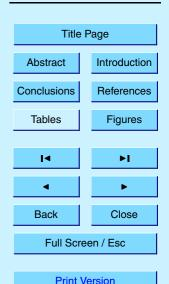
Cirrus clouds reduce both the longwave cooling and shortwave heating of the Earth. The magnitude of these two competing effects depends on the optical thickness of the clouds. Thin cirrus with an optical thickness of, say < 1, in the visible spectral region are relatively transparent to shortwave radiation but not necessarily transparent to the

### **ACPD**

2, 173-180, 2002

# Reply to: "Tropical cirrus and water vapor"

M.-D. Chou et al.



© EGS 2002

longwave radiation. Thus, thin cirrus clouds have a stronger longwave warming effect than a shortwave cooling effect, which leads to a net warming effect on the climate. On the other hand, thick cirrus clouds are highly reflective to shortwave radiation and generally have a net cooling effect on the climate. The overall effect of cirrus on the Earth radiation budget depends strongly on the areal coverage of thin cirrus clouds relative to that of thick cirrus clouds.

There are two sources of thin cirrus clouds. One is the detrainment of deep convective anvil clouds which spread, precipitate, and evaporate to become thin cirrus in the neighborhood of cumulus cloud clusters. The other is the thick cumulus clouds that are left behind propagating large-scale atmospheric disturbances and decay rapidly to become thin cirrus and contribute to the supply of water vapor in the upper troposphere. The upper tropospheric water vapor may later form thin cirrus clouds due to atmospheric wave motions (Boehm and Verlinde, 2000). These thin cirrus clouds are widespread and can persist for a long period of time due to large-scale lifting of air in the tropics (Boehm et al., 1999). Although it is generally believed that thin cirrus are widespread in the tropics, detection and retrieval of these clouds using satellitemeasured radiances are largely unreliable, as it is very difficult to differentiate thin cirrus clouds from broken clouds at lower levels. As a result, the net effect of high-level cirrus clouds on the earth radiation budget is hard to assess, either directly from satellite radiation measurements, or coupled with radiation model calculations as was done by FBH. The assertion by FBH that the radiative forcing of high clouds in the shortwave and longwave spectral regions cancelled each other has yet to be actually validated with reliable cloud and radiation data.

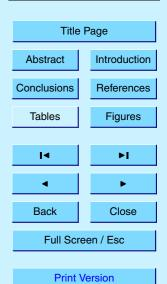
The model climate sensitivity, as calculated by LCH, depends only weakly on the subjectively specified areal extent of the three tropical regions. However, if the long-wave emission of the three regions and the shortwave albedos of clouds are derived by imposing certain radiation budget constraints as in FBH, these parameters will be sensitive to the subjectively specified areal coverage of the three regions, and so is the model climate sensitivity. Figure 1 shows the longwave emission of the cloudy-

### **ACPD**

2, 173-180, 2002

### Reply to: "Tropical cirrus and water vapor"

M.-D. Chou et al.



© EGS 2002

moist region as a function of the cirrus cloud fraction relative to the entire tropics. It is derived by assuming that OLR in the dry and clear-moist regions are, respectively, 293 W m<sup>-2</sup> and 268 W m<sup>-2</sup> as calculated by FBH, and an areal coverage of 50% of the dry region as assumed by LCH. To match the mean OLR of 255 W m<sup>-2</sup> in the tropics inferred by ERBE, FBH calculated the OLR to be 154 W m<sup>-2</sup> for a 22% coverage of the cloudy-moist region, which is marked by a circle in the figure. If the cloudy-moist region increases by 5% from 22% to 27%, the longwave emission would increase by 22 W m<sup>-2</sup> according to Fig. 1. Considering the large extent of thin cirrus clouds, the high-level cloud cover of 27% in the tropics is not at all unrealistic. The albedos of both high clouds and low clouds will have to change if the FBH approach is to be followed, which requires that the net CRF of high clouds be zero and the mean albedo of the tropical region be equal to the ERBE-inferred value of 0.241. The contrast between the cloud albedos will vary with the subjectively specified coverage of the three regions, and the simulated climate sensitivity may not have any physical meaning.

Both the contrast among the longwave emission of the three tropical regions and the contrast between the albedos of the high-level cirrus and low-level boundary layer clouds derived by FBH are smaller than that specified by LCH. LCH assigned an albedo of 0.24 for high cirrus clouds, and a significantly higher albedo of 0.42 was assigned for low boundary clouds. In contrast, FBH derived a nearly constant albedo for high-level and low-level clouds – 0.342 for the former and 0.331 for the latter. FBH found that these differences in cloud albedos and differences in longwave emission caused the negative feedback factor as estimated by LCH to decrease by 50%.

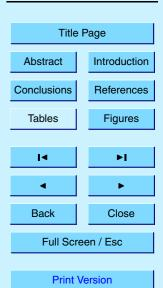
The optical thickness of low-level boundary clouds varies with fractional cloud cover. The visible optical thickness inferred from the high spatial-resolution Landsat imagery of marine boundary layer clouds ranges from  $\sim\!5$  for scattered cumulus to  $\sim\!20$  for overcast stratocumulus (Barker et al., 1996). Szczodrak et al. (2001) derived the optical thickness and the effective radius of marine stratocumulus clouds using the NOAA Advanced Very High Resolution Radiometer (AVHRR) radiance measurements over the eastern Pacific Ocean and the Southern Ocean near Tasmania. They found that

### **ACPD**

2, 173-180, 2002

### Reply to: "Tropical cirrus and water vapor"

M.-D. Chou et al.



© EGS 2002

the majority of clouds have a visible optical thickness in the range 5-30. Our model calculations show that, for a solar zenith angle of 60°, the albedo corresponding to these optical thickness ranges from 0.35 to 0.60. Buriez et al. (2001) studied the cloud optical thickness retrieved from the Advanced Earth Orbiting Satellite-Polarization and Directionality of the Earth's Reflectances (ADEOS-POLDER) observations. They found that overcast low-level clouds were bright with an albedo of 0.4-0.7. Thus, the albedo of 0.42 used by LCH is in agreement with these satellite observations. The specification of the albedo of 0.24 by LCH for high clouds takes into consideration of the extended coverage of thin cirrus clouds in the tropics, which have a low albedo. On the other hand, the albedos of 0.342 for high clouds and 0.331 for low clouds as used by FBH are inconsistent with observations.

LCH specified the OLR to be  $263\,\mathrm{W\,m^{-2}}$  in the clear-moist region and  $303\,\mathrm{W\,m^{-2}}$  in the dry region. Whereas FBH calculated the OLR and albedo of these regions to be  $268\,\mathrm{W\,m^{-2}}$  and  $293\,\mathrm{W\,m^{-2}}$ , respectively, using a radiation model. When we apply the OLR values computed by FBH to the LCH 3.5-box model, the negative feedback factor is reduced only moderately by  $\sim 20\%$ , 10%, and 16% for  $\gamma = 1.0$ , 0.5, and 0, respectively.

#### 3. Conclusions

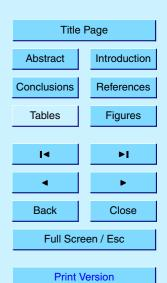
The approach of FBH to specifying longwave emission and cloud albedos appears to be inappropriate for studying the iris effect. These radiation properties are sensitive to the subjectively specified areal coverage of the three tropical regions, and the derived properties by FBH may not have real physical meaning. From the point of view that thin cirrus are widespread in the tropics and that low boundary clouds are optically thick, the cloud albedo calculated by FBH is too large for cirrus clouds and too small for boundary layer clouds. The near-zero contrast in cloud albedos derived by FBH has the effect of underestimating the iris effect. On the other hand, the contrast of longwave emission among the three regions as derived by FBH is smaller than that of LCH. If the longwave

### **ACPD**

2, 173–180, 2002

# Reply to: "Tropical cirrus and water vapor"

M.-D. Chou et al.



© EGS 2002

emission derived by FBH is appropriate, then LCH may indeed have overestimated the iris effect somewhat, though hardly by as much as that suggested by FBH.

Acknowledgements. The work of M.-D. Chou was supported by the Radiation Science Program, NASA/Office of Earth Science. The efforts of R. S. Lindzen were supported by Grant DE-FG02-01ER63257 from the Department of Energy.

#### References

25

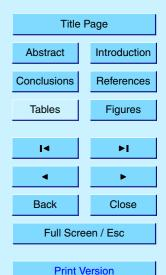
- Barker, W. H., Wielicki, B. A., and Parker, L.: A parameterization for computing grid-averaged solar fluxes for inhomogeneous marine boundary layer clouds. Part II: Validation using satellite data, J. Atmos. Sci., 53, 2304–2316, 1996.
- Barkstrom, B. R.: The Earth Radiation Budget Experiment (ERBE), Bull. Amer. Meteorol. Soc.,
   65, 1170–1185, 1984.
  - Boehm, M. and Verlinde, J.: Stratosphereic influence on upper tropospheric tropical cirrus, Geophy. Res. Let., 27, 3209–3212, 2000.
  - Boehm, M., Verlinde, J., and Ackerman, T. P.: On the maintenance of high tropical cirrus, J. Geophy. Res., 104, 24423–24433, 1999.
  - Buriez, J.-C., Doutriaux-Boucher, M., and Parol, F.: Angular variability of the liquid water cloud optical thickness retrieved from ADEOS-POLDER, J. Atmos. Sc., 58, 3007–3018, 2001.
  - Fu, Q., Baker, M. and Hartman, D. L.: Tropical cirrus and water vapor: an effective Earth infrared iris feedback? Atmos. Chem. Phys., 2, 31–37, 2002.
  - Fu, Q., Baker, M., and Hartman, D. L.: Tropical cirrus and water vapor: an effective Earth infrared iris feedback? Atmos. Chem. Phys. Discuss., 1, 221–238, 2001.
  - Lindzen, R. S., Chou, M.-D. and Hou, A. Y.: Does the earth have an adaptive infrared iris? Bull. Amer. Met. Soc., 82, 417–432, 2001.
  - Szczodrak, M., Austin, P. H. and Krummel, P. B.: Variability of optical depth and effective radius in marine stratocumulus clouds, J. Atmos. Sci., 58, 2912–2926, 2001.

### **ACPD**

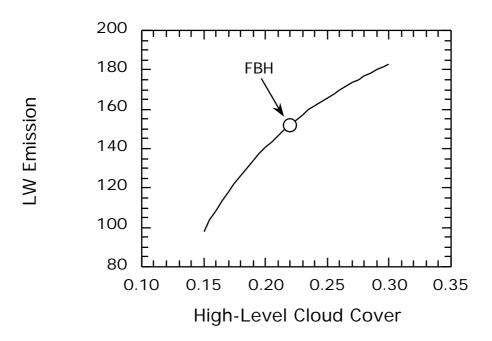
2, 173-180, 2002

# Reply to: "Tropical cirrus and water vapor"

M.-D. Chou et al.



© EGS 2002



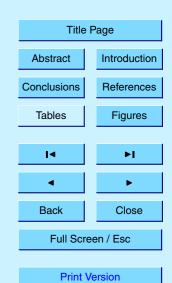
**Fig. 1.** Longwave emission (W m<sup>-2</sup>) of the cloudy-moist region as a function of the fractional high-level cloud cover relative to the entire tropics. The circle represents the OLR and the high-level cloud cover derived by FBH. See the text for details.

### **ACPD**

2, 173-180, 2002

Reply to: "Tropical cirrus and water vapor"

M.-D. Chou et al.



© EGS 2002