

# Nesting operational forecasting models in the Eastern Mediterranean: active and slave mode

S.S. Sofianos, N. Skliris, A. Mantziafou, A. Lascaratos, G. Zodiatis, R.

Lardner, D. Hayes, G. Georgiou

## ▶ To cite this version:

S.S. Sofianos, N. Skliris, A. Mantziafou, A. Lascaratos, G. Zodiatis, et al.. Nesting operational forecasting models in the Eastern Mediterranean: active and slave mode. Ocean Science Discussions, 2006, 3 (4), pp.1225-1254. hal-00298410

# HAL Id: hal-00298410 https://hal.science/hal-00298410

Submitted on 18 Jun 2008

**HAL** is a multi-disciplinary open access archive for the deposit and dissemination of scientific research documents, whether they are published or not. The documents may come from teaching and research institutions in France or abroad, or from public or private research centers. L'archive ouverte pluridisciplinaire **HAL**, est destinée au dépôt et à la diffusion de documents scientifiques de niveau recherche, publiés ou non, émanant des établissements d'enseignement et de recherche français ou étrangers, des laboratoires publics ou privés. Ocean Sci. Discuss., 3, 1225–1254, 2006 www.ocean-sci-discuss.net/3/1225/2006/ © Author(s) 2006. This work is licensed under a Creative Commons License.



Papers published in *Ocean Science Discussions* are under open-access review for the journal *Ocean Science* 

# Nesting operational forecasting models in the Eastern Mediterranean: active and slave mode

S. S. Sofianos<sup>1,\*</sup>, N. Skliris<sup>1</sup>, A. Mantziafou<sup>1</sup>, A. Lascaratos<sup>1</sup>, G. Zodiatis<sup>2</sup>, R. Lardner<sup>2</sup>, D. Hayes<sup>2</sup>, and G. Georgiou<sup>2</sup>

<sup>1</sup>Ocean Physics and Modelling Group, University of Athens, Greece, University Campus, BUILD PHYS-5, Athens 15784, Greece
 <sup>2</sup>Oceanography Center, Department of Mathematics and Statistics University of Cyprus P.O. Box 20537, CY 1678 Nicosia, Cyprus
 <sup>\*</sup> now at: University Campus, BUILD PHYS-5, Athens 15784, Greece

Received: 8 May 2006 - Accepted: 28 May 2006 - Published: 8 August 2006

Correspondence to: S. S. Sofianos (sofianos@oc.phys.uoa.gr)

## OSD

3, 1225–1254, 2006

Nesting operational forecasting models in the Eastern Mediterranean



#### Abstract

Modern ocean operational systems involve different groups and tools, in different regions and scales. Blending all these in a unique system with reliable forecasting capabilities is an important task. The efficiency of nesting procedures between different

- <sup>5</sup> scale and resolution models are crucial in determining whether the dynamics at the different scales are well represented at each level or the nesting technique suppresses the dynamical features emerging from individual modelling components. In the present work, we investigate the role of the initialization of telescopically nested and with double horizontal resolution forecasting systems in the Eastern Mediterranean, comparing
- the results between weekly initialized experiments ("slave" mode) and "free" runs ("ac-10 tive" mode) at the regional (Aegean-Levantine area) and shelf (Cyprus) scale. It is found that, although the main circulation pattern remains similar, the differences in the domain mean kinetic energy between the "slave" and the "active" experiments in the Aegean-Levantine region are large in both September 2004 and January 2005, with
- the "active" being much more energetic, while in the Cyprus area differences are sig-15 nificantly smaller. The most pronounced differences in the circulation and sea surface temperature and salinity fields are observed in the Aegean Sea, during September 2004, related to the inflow and spreading of the Black Sea Water, and the Rhodes Gyre, during January 2005, related to small-scale eddy activity developed and surviving in the "active" mode experiment that decreases the area of the gyre.

25

#### Introduction 1

Operational oceanography has been a major topic of research and development over the past decades. Marine monitoring systems (using in situ and remote-sensed methods), marine forecasting systems (using various numerical forecasting models), their merging through assimilation techniques and dissemination activities, boosted by the scientific and technological achievements of the past decades, are rapidly developing

## OSD

3, 1225-1254, 2006

#### Nesting operational forecasting models in the Eastern Mediterranean



and expanding. Operational systems and networks have been established to manage, improve and consolidate the ever-increasing bulk of information and techniques. However, there remain many important aspects to be addressed, improvements to be achieved and challenges for future development.

- <sup>5</sup> Aiming at sharing the scientific and technical expertise as well as the financial and operational load, multinational partnerships and networks are developing rapidly in several regions of the world ocean. Bringing together different groups and operational systems is very crucial for monitoring the diversity of ocean dynamics in different regions and scales but also introduces the problem of blending different tools and methods.
- <sup>10</sup> The operational forecasting activities with various numerical models and its connection to the operational marine monitoring through various assimilation techniques are subject to these problems. Trying to evaluate the compatibility of different tools and methods becomes and outstanding activity of the operational oceanography community. These goals and problems are being targeted by the *Mediterranean Forecasting*
- <sup>15</sup> System (MFS), which presently finalizes its second phase, namely the partnership Toward Environmental Prediction (MFSTEP) and is integrated in the Mediterranean Operational Oceanography Network (MOON).

The Mediterranean Sea, consisting of a number of semi-enclosed sub-basins with important local dynamics and at the same time interconnected with strong thermoha-

- <sup>20</sup> line cells, is a favourable place for testing methods of blending different forecasting tools. In the framework of MFS, operational forecasting activities are carried out at three levels/scales, the basin scale, the regional scale and the shelf scale, providing weekly five-days ocean circulation forecasts. These levels are connected through nesting with a "telescopic" pattern, where shelf models are nested in the regional ones and
- in turn the regional models are nested in the Mediterranean Oceanic General Circulation Model (MOGCM). An important question, when implementing this procedure, is whether the dynamics at the three different scales are well represented at each level or the nesting technique suppresses the dynamical features emerging from individual modelling components. Furthermore, is there an optimal integration time (at least in

## OSD

3, 1225-1254, 2006

#### Nesting operational forecasting models in the Eastern Mediterranean

S. S. Sofianos et al.



the region under consideration) for the modelling components to adequately develop the circulation based on the physics of the specific model? How these apply in regions of different dynamical regimes?

In this paper, the above questions are applied in forecasting experiments in the East-<sup>5</sup> ern Mediterranean Sea. Results are compared at the three different levels, basin-scale, regional-scale and shelf scale, and for two different settings: weekly five-days forecast exercises, where the fine scale models are initialized every week from the coarser and larger scale model ("slave" mode) and continuous experiments, where the fine scale models are initialised only once from coarser model ("active" mode). The twin ex-<sup>10</sup> periment is repeated during September 2004 and January 2005, in order to evaluate possible influence of the different seasonal forcing fields. The modelling components are described in the next section. The experiments and their results are presented in

the Sect. 3. Finally, discussion of the results and conclusions are derived in the last section of the paper.

#### **15 2 Modelling components and experiments**


At the top level of the operational forecasting system is the MOGCM. The modelling code is based on the OPA (Ocean Parallelise, Madec et al., 1997). The model is a primitive equation model, the Navier-Stokes equations are used with the approximation of thin-shell, Boussinesq, hydrostatic and incompressible fluid. In MFSTEP framework

- the model has been implemented in the Mediterranean at 10/16 horizontal resolution and 72 unevenly spaced vertical levels (a detail description of the MOGCM system can be found in Tonani, 2003). The model domain covers the whole Mediterranean Sea and is extended in the Atlantic Ocean, where the model salinity and temperature fields are relaxed at all depths toward climatology along the boundary. This is done in
- an area, which has an extension of 2° at the west and south boundary and 3° at the northern boundary (in order to cover all the area of the Gulf of Biscay). The coefficient of relaxation is bigger at the boundary of the box and exponentially decreases moving

## OSD

3, 1225–1254, 2006

#### Nesting operational forecasting models in the Eastern Mediterranean



toward the inside of the box.

25

The surface freshwater flux is calculated by the salt flux given by a relaxation at the surface toward monthly mean climatological values given by MEDATLAS climatology (Jourdan et al., 1997). A sub-model computes air-sea fluxes of momentum and heat

from 6 h operational analysis atmospheric forcing in all the Mediterranean Basin. The sub-model computes separately all the terms in the surface heat budget and the choice of bulk formulas follows Castellari et al. (1998, 2000). Different choice has been done for the Atlantic Box where the wind stress are from a monthly mean climatology and the heat flux is given by relaxation at the surface toward the MEDATLAS monthly mean
 climatology.

Each week Mediterranean Sea data sets available for the two weeks before the starting day of forecast are assimilated. They include satellite data for the sea level anomaly, sea surface temperature, and in situ temperature profiles by VOS XBT observations and in situ temperature and salinity profiles by ARGO observations. The data assimilation scheme is the System for Ocean Forecast and Analysis (SOFA). It is a reduced order optimal interpolation scheme (DeMey and Benkiran, 2002). The operational implementation of the scheme is described in Demirov et al. (2003).

Four regional models are nested operationally in the MOGCM forecasting system, among them the ALERMO system, described below.

#### 20 2.1 Aegean-Levantine Eddy Resolving MOdel (ALERMO)

The ALERMO model has been implemented, developed and tested within the framework of the Mediterranean Forecasting System activities, (Korres and Lascaratos, 2003) including, in the latest version, application of the Variational Initialization method. The ALERMO model is based on the Princeton Ocean Model (POM, Blumberg and Mellor, 1987), a primitive equation, 3-D circulation model. POM has a bottom – following vertical sigma coordinate system, a free surface and a split mode time step. Potential temperature, salinity, velocity and surface elevation, are prognostic variables. The ALERMO model covers the geographical area 20° E–36.4° E, 30.7° N–41.2° N 3, 1225–1254, 2006

#### Nesting operational forecasting models in the Eastern Mediterranean



and has one open boundary located at 20° E as shown in Fig. 1. The computational grid has a horizontal resolution of  $1/30^{\circ} \times 1/30^{\circ}$  (493×316 grid points) and 25 sigma levels in vertical with a logarithmic distribution near the sea surface, which results in a better representation of the surface mixed layer. The U.S. Navy Digital Bathymetric

Data Base I (1/60°×1/60)° was used for building up model's bathymetry using bilinear interpolation to map the data onto the model's grid. The minimum depth in shallow areas has been set equal to 25 m. Seasonal hydrological data necessary for the evaluation of the horizontal diffusion terms for tracers during the model integration were taken after proper bi-linear interpolation from the MODB-MED4 seasonal climatologi cal data base (Brasseur et al., 1996).

The present ALERMO version treats Dardanelles as an open boundary where the net volume inflow into the Aegean Sea, the interface depth and the salinity of the inflowing waters are specified. Such a change was motivated by the fact that older parameterizations were underestimating the freshwater input of Black Sea origin into the Aegean Sea. Furthermore, the upgraded ALERMO version uses a real freshwater

the Aegean Sea. Furthermore, the upgraded ALERMO version uses a real freshwater flux boundary condition. The implementation of the freshwater flux boundary condition into the POM code is rather simple (since it is a free surface model) and involves only minor changes in the continuity equation's numerical expression and the vertical velocity surface boundary condition:

$${}_{20} \quad \frac{\partial n}{\partial t} = -\left(\frac{\partial H\bar{U}}{\partial x} + \frac{\partial H\bar{V}}{\partial y}\right) - W_{\sigma=0}$$

$$W_{\sigma=0} = E - P - R$$

where  $\eta$  is the free surface elevation,  $\overline{U} \ \overline{V}$  are the zonal/meridional barotropic velocity components, H is the model bathymetry,  $w_{\sigma=0}$  is the vertical velocity at the first sigma level, E is the evaporation rate, P is the precipitation rate and R is the river runoff.

The one-way nesting with the MOGCM is applied along the western boundary of ALERMO (located at 20° E) and is thoroughly described in Korres and Lascaratos,

## OSD

3, 1225–1254, 2006

#### Nesting operational forecasting models in the Eastern Mediterranean

S. S. Sofianos et al.



25

2003. The nesting between the two models involves the zonal/meridional velocity components, temperature and salinity. The nesting scheme has been extensively tested in the MFS framework under both climatological and high frequency atmospheric forcing. During TOP, daily averaged OGCM variables are linearly interpolated in time and
 <sup>5</sup> mapped onto ALERMO's open boundary section using bi-linear interpolation in the hor-

izontal and linear interpolation along the vertical. Normal velocities at the open boundary are constrained so that the volume transport is conserved between ALERMO and the OGCM.

Atmospheric conditions over the ALERMO domain are provided by the SKIRON/Eta atmospheric forecasting system (Kallos et al., 2005). The Eta atmospheric model used in the SKIRON system is an operational weather prediction model, currently running with a 1/10°×1/10° horizontal resolution analysis for the needs of MFSTEP. It provides 10 m wind speed, 2 m air temperature and relative humidity, the precipitation rate, the shortwave radiative gain by the ocean and the infrared atmospheric radiation reaching

- the sea surface. These atmospheric fluxes/parameters (linearly interpolated in time) are then used by the ALERMO model for the estimation of the heat, freshwater and momentum budget at the sea surface at each time step of the model's integration. The coupling between the ALERMO and the ETA model is designed in such a way to allow one-way feedback ocean-atmosphere mechanisms to take place (Kallos et al., 2005).
- <sup>20</sup> Although the atmospheric model fluxes at the sea surface are not influenced/corrected by the oceanic model, the latter is free to adjust the evaporative, upward longwave radiation and sensible heat flux consistently with its own surface temperature using proper bulk formulae (Korres et al., 2002).

The ALERMO model is initialized from the MFSTEP OGCM (operationally on a weakly basis during the TOP period) using the Variational Initialization (VI) method (Auclair et al., 2000). The VIFOP (Variational Initialization and Forcing Optimization Platform) package including the tangent linear of the POM model, was successfully implemented and configured in the ALERMO model. The Variational Initialization (VI) procedure is performed using only the external mode of the "background" field which

## OSD

3, 1225–1254, 2006

#### Nesting operational forecasting models in the Eastern Mediterranean



is dynamically optimized to reduce the amplitude of the spyrous external gravity wave generations during the initialization process. The constrains for the variational initialisation of the external mode used in ALERMO are: (1) Optimization of the global divergence, (2) optimisation of the surface elevation tendency, and (3) optimisation of the surface elevation tendency as a strong constrain. The extrapolation modulus has also been included.

The ALERMO forecasting system started operations in 1 September 2004, producing 5-days forecast on a weekly basis. Currently the forecast is operated on daily basis with the configuration described above (available at http://www.oc.phys.uoa.gr). A series of sensitivity experiment (very high resolution atmospheric forcing – 5 km, active versus slave modes of forecasting, etc.) has also been performed as well as model validation, in order to evaluate the forecasting skill and perform tuning adjustments. Five

high-resolution (~1.5 km) shelf models are nested in the ALERMO system, among them the CYCOM system described below.

15 2.2 Cyprus Coastal Model (CYCOM)

10

The domain of CYCOM (Fig. 1) is bounded by coastline on the north and east (maximum latitude of  $36.917^{\circ}$  N and maximum longitude of  $36.217^{\circ}$  E). The open boundary to the south is the  $33.5^{\circ}$  N latitude line, and the open boundary to the west is the  $31.5^{\circ}$  E meridian. The grid-spacing is sufficiently small to resolve steep bathymetry in the re-


gion as well as features with internal Rossby radius length scales (10–15 km). In the vertical, a non-uniform grid of 25 sigma layers was used with exponentially decreasing spacing near the surface and seabed to provide finer resolution of the surface and bottom layers. The bottom topography is based on the 1/60°×1/60° high-resolution NOAA (National Oceanic and Atmospheric Administration) charts. The CYCOM is described in detail in Zodiatis et al. (2006).

In order to initialize CYCOM, the ALERMO data are downscaled from its lower resolution, larger domain using VIFOP (Auclair et al., 2000), to reduce the amplitude of the numerical transient processes following the initialization. The procedure for nesting

## OSD

3, 1225–1254, 2006

#### Nesting operational forecasting models in the Eastern Mediterranean



within ALERMO (resolution of about 3 km) is identical to that described by Zodiatis et al. (2006). A passive, one way interaction is used, where the nesting provides for information to be passed along the open boundaries from the ALERMO coarse grid to the CYCOM high-resolution grid model.

- <sup>5</sup> Surface boundary forcing is provided by the SKIRON/Eta 5-day forecast, described above. These daily atmospheric forecasts are used for each new ocean forecast using the bulk flux formulation. Downward shortwave and longwave radiation are used directly from SKIRON, while heat loss terms are calculated from SKIRON-provided parameters. Sensible and latent heat are calculated from Budyko (1963), longwave loss
- <sup>10</sup> is calculated from Bignami (1995). Evaporation is also calculated from Budyko (1963) and combined with SKIRON-provided precipitation determine a virtual surface salinity flux. Surface momentum fluxes are calculated using the computed drag coefficient of Hellerman and Rosenstein (1983). The daily average results of CYCOM are available on the web site http://www.oceanography.ucy.ac.cy/cycofos//high-resolution.html.
- 15 2.3 Experiments

Aiming at investigating the efficiency of the nesting and initialization procedures discussed in this section, two sequences of 5-days forecast fields (hereafter called the "slave" mode), initialized every week from the MOGCM, were compared with results obtained from experiments that were initialized only once in the beginning of the sequence and integrated during the same period (hereafter the "active" mode). In order to reduce the parameters influencing this comparison, the same surface and lateral boundary conditions (obtained by the SKIRON and MOGCM first day forecast fields) were applied in the two experiments.

Two months of the MFS forecasting activities were selected for the slave/active ALERMO experiments, namely September 2004 and January 2005. Each one contains four 5-days forecasting sets of the forecasting system. They also represent two different seasonal regimes of the Eastern Mediterranean circulation (end of the summer season and winter season, respectively). This way we try to minimize the influence of 3, 1225-1254, 2006

#### Nesting operational forecasting models in the Eastern Mediterranean



specific seasonal patterns in our results. During the second period (January 2005) the slave/active experiment was duplicated at the shelf scale with the CYCOM system, in order to investigate the effects of the nesting and initialization procedures at the higher resolution case. It must be also emphasized that this experiment involves the same
 <sup>5</sup> modelling systems (both systems are based on POM), although some features are different (e.g. surface fresh water flux), and that the boundary condition from ALERMO are applied in a much larger percentage of the nested model's boundaries (Fig. 1). The

main findings of these experiments are described in the next section and some conclusions on the optimisation of the forecasting procedures in the Eastern Mediterranean are derived in the last section.

#### 3 Results


15

Comparison between the different modelling components and experiments is carried out for basic parameters of the various modelling components, such as the domain average kinetic energy, but special emphasis is given on the sea surface conditions where the response to the atmospheric forcing is much faster and differences in circulation and seawater characteristics are more pronounced. The active/slave experiment results are presented first for September 2004 and next for January 2005, where the regional and shelf experiments are also compared.

#### 3.1 September 2004

The pattern of the domain mean kinetic energy (Fig. 2) in the "slave" experiment during September 2004 (saw-tooth pattern) is already indicative of the stronger circulation field in ALERMO, in comparison to the MOGCM values providing the initial conditions. This can be explained by the ALERMO's higher resolution but also the higher resolution of the atmospheric fields forcing the ALERMO model. The basin mean kinetic energy in the "active" experiment increases very fast in the beginning of the experiment and 3, 1225–1254, 2006

Nesting operational forecasting models in the Eastern Mediterranean



the rate slows down progressively. After 28 days of integration it reaches a quasi steady state at values slightly over  $4 \times 10^{-3} \text{ m}^2 \text{s}^{-2}$ . The difference between the MOGCM (indicated by the first day results of the "slave" mode) and ALERMO kinetic energy is remarkable. During the first day of the fourth "slave" mode cycle MOGCM's mean kinetic energy in the area of the ALERMO is below 60% of that achieved by the "active" ALERMO experiment.

The circulation pattern differences at the end of the two experiments (also compared with the MOGCM portion in the ALERMO domain) are depicted in Fig. 3, presenting the sea surface elevation field. The main circulation features of the Eastern Mediterranean

- are reproduced in the forecast of both "slave" and "active" modes, but the structure and intensity of the different features deviates significantly after four weeks of simulation of the "active" mode. The Rhodes Gyre surrounded by the lerapetra, Mersa Matruh and Shikmona anticyclones are the main features of the Levantine in agreement to regional studies (POEM group, 1992). In the Aegean Sea a complex system of cyclonic and
- anticyclonic features of smaller scale are identified in the various sub-basins confined by the very complex topography of the region. The most prominent water mass is the Black Sea Water (BSW) characterized by a temperature and salinity minimum (see also Figs. 5 and 6), outflowing from the Dardanelles strait and following a general cyclonic pathway towards the soutwestern Aegean Sea. The sea surface elevation field at the
- end of the "slave" mode experiment looks very similar to the MOGCM field, indicating the strong influence of the initialization procedure on the ALERMO results after one week of integration. In the "active" mode experiment the scale and intensity of the features (such as the lerapetra and Rhodes Gyre) are altered, while in the Aegean Sea the cyclonic character and features are stronger.
- The differences in the circulation between the "slave" and "active" mode experiments are also evident in the sea surface temperature (SST) and salinity (SSS) fields, presented in Figs. 4a, b (domain average SST and SSS, respectively), Fig. 5 (SST in the last day of the experiment for the MOGCM, "slave" and "active" modes) and Fig. 6 (SSS in the last day of the experiment for the MOGCM, "slave" and "active" modes). At the

3, 1225-1254, 2006

#### Nesting operational forecasting models in the Eastern Mediterranean



end of the experiments the average SST difference is about 0.3°C and the SSS difference is 0.07. These differences are introduced abruptly in the initialization of each cycle (especially in the SSS time series and the third weekly cycle) by the MOGCM, subject to different heat and freshwater interaction with the atmosphere and temperature and salinity corrections through the assimilation procedures. The largest differences are located in the Aegean Sea. The more vigorous circulation of the "active" mode and the stronger outflow of BSW from Dardanelles in the ALERMO system, compared to the MOGCM, generate a cooler and less saline Aegean Sea. The latter is evident comparing the MOGCM fields with both "slave" and "active" modes in Figs. 5 and 6.
10 Other areas of large differences are located in the southeastern Ionian and the Rhodes Gyre/lerapetra anticyclone general area.


3.2 January 2005

The "slave" versus "active" experiment during January 2005 was duplicated in the CY-COM forecasting system. The CYCOM domain is only 11% of the ALERMO one and presents two open boundaries covering almost entirely the western and southern part of the domain. The two systems share the main modelling and initialzation components and the same atmospheric forcing fields. Additionally, since the main flow field is cyclonic following the western and northern part of the CYCOM domain, the mass transport is largely influenced by the boundary-imposed conditions. As a consequence, although the "active" mode of the CYCOM experiment is more energetic from the "slave" one (Fig. 7a), the difference of the two experiments in the domain mean kinetic en-

- ergy is now very small. The positive offset of the "active" mode kinetic energy takes place during the first day of the second cycle and after that remains approximately constant. On the other hand in the ALERMO twin experiment the differences in the domain mean kinetic energy observed in the January 2005 experiment (Fig. 7b) are significant,
- with the "active" mode experiment domain mean kinetic energy being larger by about  $1.4 \times 10^{-3}$  m<sup>2</sup> s<sup>-2</sup>. The experiment took place during a period of increasing activity and both time series of the domain mean kinetic energy present an increasing trend.

3, 1225–1254, 2006

Nesting operational forecasting models in the Eastern Mediterranean



Sea surface temperature and salinity fields change very little in CYCOM domain between the "slave" and "active' mode experiments (Figs. 8a, b). At the last day of the experiment the average sea surface temperature in the "active" mode is higher by 0.07 °C, while sea surface salinity is almost identical in the end of the two experiments.

- <sup>5</sup> With the exception of six days close to the end of the active experiment (days 21– 26 of the "active" mode experiment) the two time series are extremely close to each other. The main circulation pattern depicted in the sea surface temperature and salinity fields during the last day of the experiment (Figs. 9 and 10) is very similar. The only exceptions are located on the center of the CYCOM domain, southeast from the Cyprus
- island, and close to the center of the western boundary, where small-scale features developed in the "active" mode experiment (or suppressed due to initialization in the "slave" mode experiment) are altering the sea surface temperature and salinity fields.

The differences between the "slave" and "active" mode experiments observed in the ALERMO domain are significantly larger (Figs. 11a, b), but perceptively lower than

- the differences observed at the end of the September 2004 twin experiment. At the end of the two experiments the "active" mode renders a warmer sea surface field by 0.11°C, while the sea surface salinity field is fresher by 0.01. The largest difference is present in the sea surface salinity field and takes place during the last weekly cycle of the experiment, when an abrupt change takes place in the MOGCM field used for the
- initialization of the ALERMO. The rest of the experimental period the sea surface salinity difference is negligible. One of the reasons for the reduction of differences in the water characteristics is the seasonal cycle of the BSW inflow in the Aegean Sea. This twin experiment takes place during the period of minimum BSW inflow and thus differences in the inflow parameterization between the two models and differences in the
- strength and pattern of the Aegean Sea circulation do not generate large differences in the sea surface characteristics. The largest difference in the spatial distribution of the sea surface temperature and salinity fields are now located in the area of the Rhodes Gyre (Figs. 12 and 13). Smaller scale eddies are able to develop in the "active" mode experiment, and the Rhodes Gyre area, denoted by low temperature, is significantly

## OSD

3, 1225–1254, 2006

#### Nesting operational forecasting models in the Eastern Mediterranean



reduced. This is in agreement with climatological experiments in the Levantine basin (Lascaratos and Nittis, 1998) showing the effects of resolution on the structure and formation process of the Levintine Intermediate Water (LIW).

#### 4 Summary and conclusions

- <sup>5</sup> Trying to optimize nesting procedures between different operational systems is often a difficult task. There is always a compromise between the larger scale system, where larger scale dynamics and budgets have been tested and more data are incorporated in the system through the initialization and assimilation procedures, and the smaller scale system nested, where local expertise and a usually thorough validation and tuning are
- <sup>10</sup> important for the operational procedures reliability. The new Mediterranean Forecasting System operational activities put to test the above compromise and results can be helpful for other and future applications. In the present work, two systems, namely the ALERMO and CYCOM forecasting systems nested telescopically in the MOGCM, are tested by performing a four-week twin experiment. In the "slave" mode the two systems are initialized on a weekly basis from the MOGCM and the ALERMO respectively, while in the "active" mode the two systems are initialized once, at the beginning of the simulation.

The differences in the domain mean kinetic energy between the "slave" and the "active" ALERMO experiments are significant in both September 2004 and January 2005 20 experiments, with the "active" being much more energetic. The increase in the kinetic energy field is of the same order of magnitude during the two periods, mainly produced by the higher resolution of the ALERMO as well as the higher resolution of the atmospheric forcing. Although the main pattern of the flow field in the Aegean-Levantine region remains the same, changes in individual features' structure and local patterns 25 are evident in the "active" mode experiment. Most important changes observed are located in the Aegean Sea, where the very irregular topography of the area, its semienclosed character and the presence of important inflowing water masses (BSW and

OSD 3, 1225-1254, 2006 Nesting operational forecasting models in the Eastern Mediterranean S. S. Sofianos et al. **Title Page** Introduction Abstract Conclusions References Figures Tables Back Close Full Screen / Esc Printer-friendly Version Interactive Discussion

rivers) increase the sensitivity of the system. During winter important changes are also observed in the Rhodes Gyre area, where small-scale eddies developed and surviving in the "active" mode experiment decrease the area of the gyre.

Important temperature and salinity differences between the two experiments are
 also observed. They are significantly larger during September 2004, mainly due to the stronger inflow of BSW in the Aegean Sea during that period, which is more pronounced in the "active" ALERMO results. Changes in the circulation features and the difference of the atmospheric forcing fields between MOGCM and ALERMO (influencing the weekly initialization procedure) are also producing differences in the sea sur face temperature and salinity field. They become more important in the areas of strong circulation features and coastal areas.

The CYCOM system domain is a small fraction of the ALERMO domain and presents extensive boundaries at the west and southern end. These features and the fact that both systems share a large number of components make the differences observed in the kinetic energy, sea surface temperature and salinity fields, during the "slave"-

"active" experiment of January 2005, much smaller. Nevertheless, changes can be observed in time and space, located mostly in the central area of the CYCOM domain.

15

The results discussed above emphasize the need for further investigation of the initialization procedures and tuning of system components and parameterizations. It

- should be carried in association with model validation with independent observations and improvement of our understanding of the regional dynamics. Changes in the initialization procedures could improve the introduction of information from the large-scale dynamics without suppressing dynamical features emerging from the higher resolution local modelling components. The extension of the integration time, with a combination
- of hindcast and forecast modes, may contribute in this improvement. This extension varies largely in the examples discussed above. While in the CYCOM case it is very small, in the ALERMO case it is about two weeks.

### OSD

3, 1225–1254, 2006

#### Nesting operational forecasting models in the Eastern Mediterranean



#### References

5

15

30

- Auclair, F., Casitas, S., and Marsaleix, P.: Application of an inverse method to coastal modeling, J. Atmos. Oceanic Technol., 17, 1368–1391, 2000.
- Bignami, F., Marullo, S., Santoleri, R., and Schiano, M. E.: Longwave radiation budget in the Mediterranean Sea, J. Geophys. Res., 100(C2), 2501–2514, 1995.
- Blumberg, A. and Mellor, G. L.: A description of a three-dimensional coastal ocean circulation model, in: Three-Dimensional Coastal Ocean Models, edited by: Heaps, N. S., Am. Geophys. Union, Washington, DC, 1–16, 1987.
- Brasseur, P., Beckers J. M., Brankart J. M., and Schoenauen, R.: Seasonal Temperature and Salinity fields in the Mediterranean Sea: Climatological Analyses of an Historical Data Set,
  - Deep Sea Res., 43(2), 159–192, 1996. Budyko, M. I.: Atlas of the Heat Balance of the Earth, Academic Press, San Diego, CA, 69, 1963.

Castellari, S., Pinardi, N., and Leaman, K.: A model study of air-sea interactions in the Mediterranean Sea, J. Mar. Syst., 18, 89–114, 1998.

Castellari, S., Pinardi, N., and Leaman, K.: Simulation of water mass formation processes in the Mediterranean Sea: influence of the time frequency of the atmospheric forcing, J. Geophys. Res., 105, C10, 157–181, 2000.

De Mey, P. and Benkiran, M.: A multivariate reduced-order optimal interpolation method and its

- <sup>20</sup> application to the Mediterranean basin-scale circulation, in: Ocean Forecasting, Conceptual basis and applications, edited by: Pinardi, N. and Woods, J. D., Springer-Verlag, 2001.
  - Demirov, E., Pinardi, N., DeMey, P., Tonani, M., and Fratianni, C.: Assimilation scheme of Mediterranean Forecasting System: Operational implementation, Ann. Geophys., 21, 189– 204, 2003.
- Hellermann, S. and Rosenstein, M.: Normal wind stress over the world ocean with error estimates, J. Phys. Oceanogr. 13, 1093–1104, 1983.
  - Jourdan, D., Balopoulos, E., Dooley, H., Garcia-Fernandez, M.-J., Maillard, C., Fichaut, M., Baudet, L., and Hassani, A.: The MEDATLAS climatology: Objective analysis of Temperature and Salinity Fields in the Mediterranean Basin, Proc. Ocean Data Symp., October 1997, Dublin, Ireland, 1997.
  - Kallos, G., Sofianos, S., Pytharoulis, I., Katsafados, P., and Skliris, N.: Limited Area Atmosphere/Ocean Forecasting System for the East Mediterranean MFSTEP Activities: Perfor-

3, 1225–1254, 2006

#### Nesting operational forecasting models in the Eastern Mediterranean



mance Analysis, June 6–10, 2005, Int. Ocean Res. Conference, UNESCO, Paris, 2005. Korres, G., Lascaratos, A., Hatziapostolou, E., and Katsafados, P.: The Implementation of an Ocean Forecast System for the Aegean Sea , The Global Atmos. Ocean Syst., 8, 2–3, 191–218, 2002.

Korres, G. and Lascaratos, A.: An eddy resolving model of the Aegean and Levantine basins for the Mediterranean Forecasting System Pilot Project (MFSPP): Implementation and climatological runs, Ann. Geophys., 21, 205–220, 2003.

Lascaratos, A. and Nittis, K.: A high-resolution three-dimensional numerical study of intermediate water formation in the Levantine Sea, J. Geophys. Res., 103(C9), 18497–18511, 1998.

Madec, G., Delecluse, P., Imbard, M., and Lévy, C.: OPA version 8. Ocean General Circulation Model reference manual. Rapp. Int., LODYC, France, 200, Aucan, J. 1997: Rotation de l'opérateur de diffusion de quantité de mouvement du code OPA 8.1., Rapport díEnseignement Par la Recherche, ENSTA, 22, 1997.

POEM group: General circulation of the Eastern Mediterranean, Earth-Sci. Rev., 32, 285–309, 1992.

15

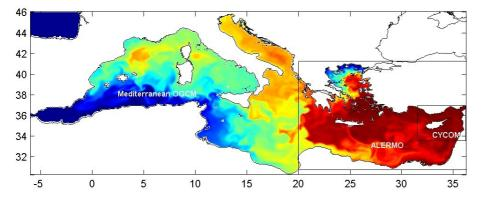
Tonani, M.: Studio della predicibilità della circolazione del Mar Mediterraneo, PhD thesis, 2003.
 Zodiatis, G., Lardner, L., Hayes, D., Georgiou, G., Sofianos, S., Skliris, N., and Lascaratos, A.:
 Operational coastal ocean forecasting in the Eastern Mediterranean: implementation and evaluation, Ocean Sci., 3, 397–434, 2006.

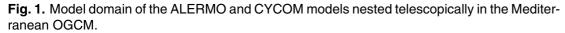
## OSD

3, 1225–1254, 2006

#### Nesting operational forecasting models in the Eastern Mediterranean



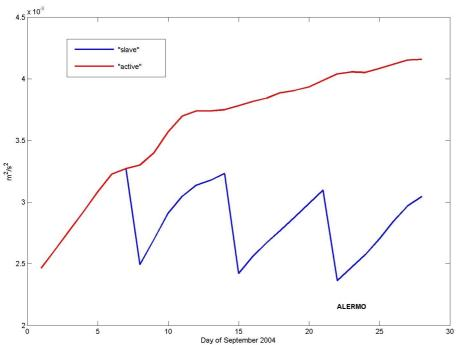


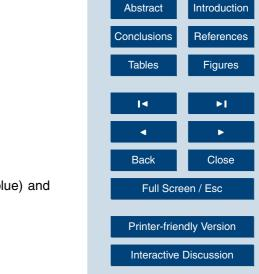


3, 1225–1254, 2006

Nesting operational forecasting models in the Eastern Mediterranean







**Fig. 2.** Daily average of the ALERMO domain mean kinetic energy in the "slave" (blue) and "active" (red) mode experiments during September 2004.

3, 1225–1254, 2006

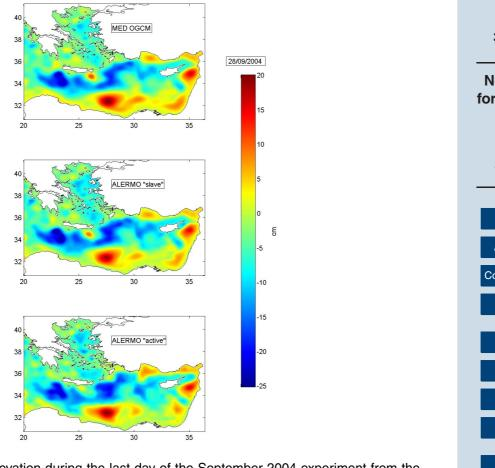
Nesting operational forecasting models in

the Eastern

Mediterranean

S. S. Sofianos et al.

Title Page



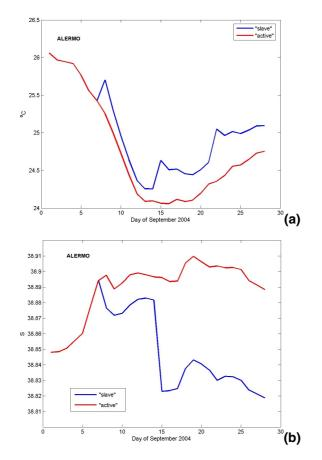
3, 1225-1254, 2006

#### Nesting operational forecasting models in the Eastern Mediterranean

S. S. Sofianos et al.

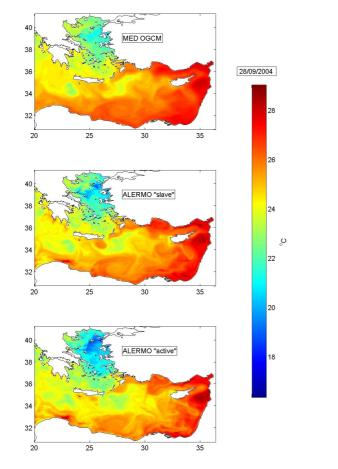


**Fig. 3.** Sea surface elevation during the last day of the September 2004 experiment from the MOGCM (upper panel), "slave" mode ALERMO experiment (middle panel) and "active" mode ALERMO experiment (lower panel).





**Fig. 4.** Daily average of the ALERMO domain mean sea surface temperature **(a)** and sea surface salinity **(b)** in the "slave" (blue) and "active" (red) mode experiments during September 2004.



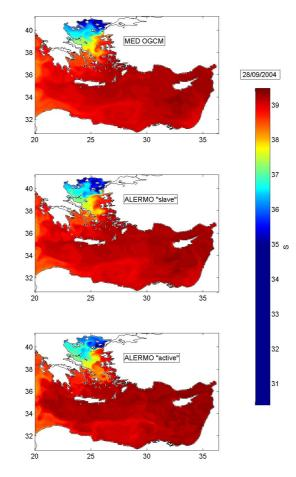
3, 1225–1254, 2006

#### Nesting operational forecasting models in the Eastern Mediterranean

S. S. Sofianos et al.



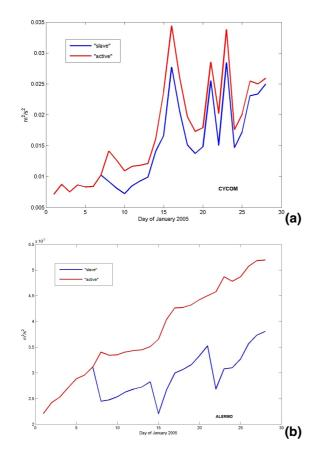
**Fig. 5.** Sea surface temperature during the last day of the September 2004 experiment from the MOGCM (upper panel), "slave" mode ALERMO experiment (middle panel) and "active" mode ALERMO experiment (lower panel).



OSD 3, 1225–1254, 2006 Nesting operational forecasting models in the Eastern Mediterranean S. S. Sofianos et al. Title Page Abstract Introduction

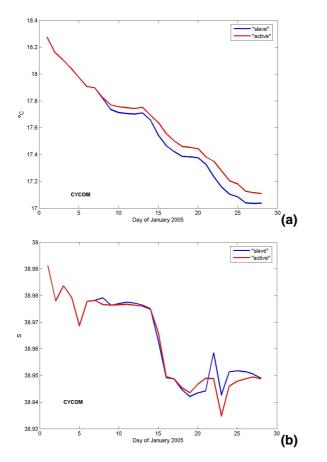


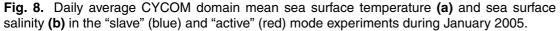
**Fig. 6.** Sea surface salinity during the last day of the September 2004 experiment from the MOGCM (upper panel), "slave" mode ALERMO experiment (middle panel) and "active" mode ALERMO experiment (lower panel).

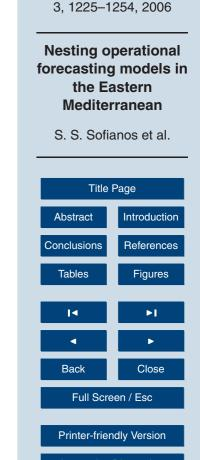




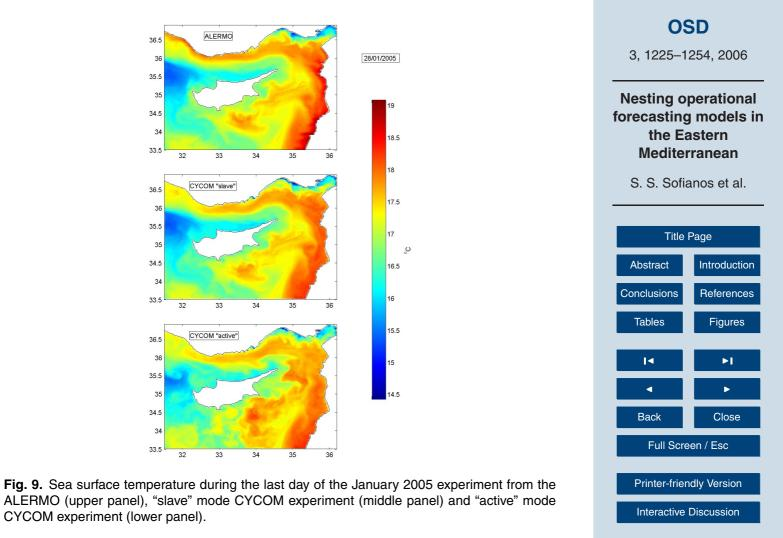
**Fig. 7.** Daily average CYCOM **(a)** and ALERMO **(b)** domain mean kinetic energy in the "slave" (blue) and "active" (red) mode experiments during January 2005.



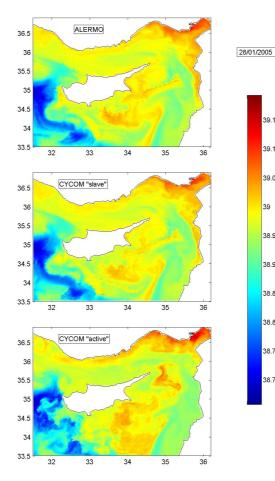




Interactive Discussion



1250



39.15

39.1

39.05

39

38.95

38.9

38.85

38.8

38.75

38.7

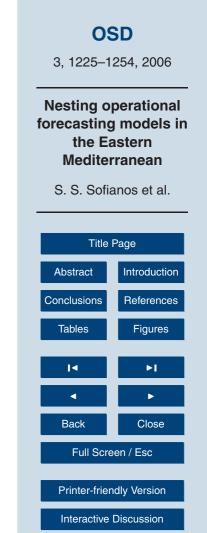
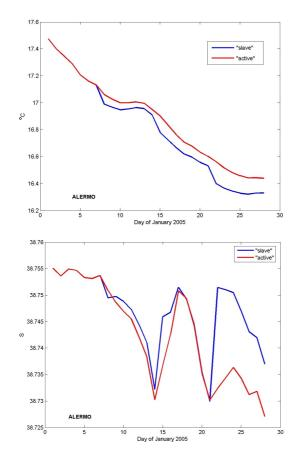
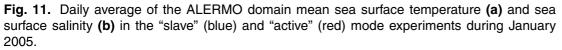
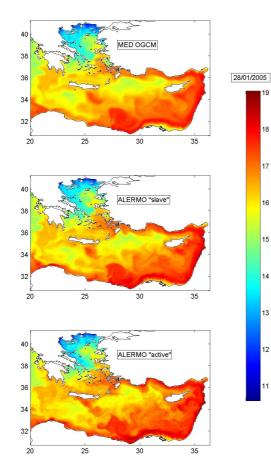


Fig. 10. Sea surface salinity during the last day of the January 2005 experiment from the ALERMO (upper panel), "slave" mode CYCOM experiment (middle panel) and "active" mode CYCOM experiment (lower panel).









18

17

16

<15 <sub>ပ</sub>

14

13

12

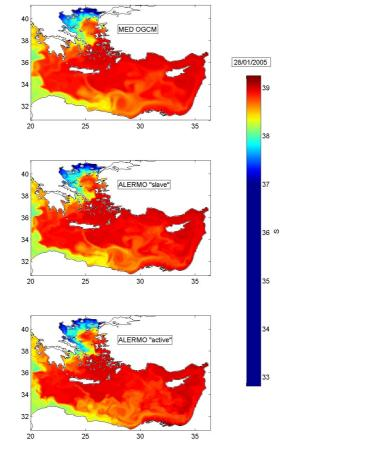
11

3, 1225-1254, 2006 Nesting operational forecasting models in the Eastern Mediterranean S. S. Sofianos et al. **Title Page** Abstract Introduction References Conclusions Figures Tables Back Close Full Screen / Esc **Printer-friendly Version** Interactive Discussion

**OSD** 

Fig. 12. Sea surface temperature during the last day of the January 2005 experiment from the MOGCM (upper panel), "slave" mode ALERMO experiment (middle panel) and "active" mode ALERMO experiment (lower panel).

1253



3, 1225–1254, 2006

Nesting operational forecasting models in the Eastern Mediterranean

S. S. Sofianos et al.



**Fig. 13.** Sea surface salinity during the last day of the January 2005 experiment from the MOGCM (upper panel), "slave" mode ALERMO experiment (middle panel) and "active" mode ALERMO experiment (lower panel).