

Factors influencing the dissolved iron input by river water to the open ocean

R. Krachler, F. Jirsa, S. Ayromlou

▶ To cite this version:

R. Krachler, F. Jirsa, S. Ayromlou. Factors influencing the dissolved iron input by river water to the open ocean. Biogeosciences Discussions, 2005, 2 (3), pp.537-549. hal-00297746

HAL Id: hal-00297746

https://hal.science/hal-00297746

Submitted on 18 Jun 2008

HAL is a multi-disciplinary open access archive for the deposit and dissemination of scientific research documents, whether they are published or not. The documents may come from teaching and research institutions in France or abroad, or from public or private research centers.

L'archive ouverte pluridisciplinaire **HAL**, est destinée au dépôt et à la diffusion de documents scientifiques de niveau recherche, publiés ou non, émanant des établissements d'enseignement et de recherche français ou étrangers, des laboratoires publics ou privés.

Biogeosciences Discussions, 2, 537–549, 2005 www.biogeosciences.net/bgd/2/537/ SRef-ID: 1810-6285/bgd/2005-2-537 European Geosciences Union



Biogeosciences Discussions is the access reviewed discussion forum of Biogeosciences

Factors influencing the dissolved iron input by river water to the open ocean

R. Krachler, F. Jirsa, and S. Ayromlou

Institute of Inorganic Chemistry – Bioinorganic, Environmental and Radiochemistry, Vienna University, Waehringerstraße 42, A1090 Vienna, Austria

Received: 22 March 2005 - Accepted: 13 April 2005 - Published: 9 May 2005

Correspondence to: R. Krachler (regina.krachler@univie.ac.at)

© 2005 Author(s). This work is licensed under a Creative Commons License.

BGD

2, 537-549, 2005

Dissolved iron input to the ocean

R. Krachler et al.



EGU

Interactive Discussion

Abstract

The influence of natural metal chelators on the bio-available iron input to the ocean by river water was studied. Ferrous and ferric ions present as suspended colloidal particles maintaining the semblance of a dissolved load are coagulated and settled as their freshwater carrier is mixed with seawater at the continental boundary. However, we might argue that different iron-binding colloids become sequentially destabilized in meeting progressively increasing salinities. By use of a ⁵⁹Fe tracer method, the partitioning of the iron load from the suspended and dissolved mobile fraction to storage in the sediments was measured with high accuracy in mixtures of natural river water with artificial sea water. The results show a characteristic sequence of sedimentation. Various colloids of different stability are removed from a water of increasing salinity, such as it is the case in the transition from a river water to the open sea. However, the iron transport capacities of the investigated river waters differed greatly. A mountainous river in the Austrian Alps would add only about 5% of its dissolved Fe load, that is about $2.0 \,\mu g \, L^{-1}$ Fe, to coastal waters. A small tributary draining a sphagnum peatbog, which acts as a source of refractory low-molecular-weight fulvic acids to the river water, would add approximately 20% of its original Fe load, that is up to $480 \,\mu g \, L^{-1}$ Fe to the ocean's bio-available iron pool. This points to a natural mechanism of ocean iron fertilization by terrigenous fulvic-iron complexes originating from weathering processes occurring in the soils upstream.

1. Introduction

It is widely accepted that dissolved organic matter (DOM) represents a dynamic component in the interaction between geosphere, biosphere and hydrosphere, and as such has the potential to influence the global carbon cycle and climatic change. The aim of the present work was to study the influence of natural organic metal chelators on the bio-available iron input to the ocean by river water.

BGD

2, 537-549, 2005

Dissolved iron input to the ocean

R. Krachler et al.

Title Page **Abstract** Introduction Conclusions References **Tables Figures** Back Close Full Screen / Esc **Print Version** Interactive Discussion

Uptake of CO₂ in the ocean due to phytoplankton photosynthesis is generally followed by a zooplankton bloom as grazers respond to the increased food supply. These populations then produce marine snow, as fecal pellets and other particles descend through the water column, exporting their carbon load to water masses beyond the mixing zone, a process known as the "marine biological carbon pump". This export of organic carbon from the surface to the ocean interior accounts for 11 to 16 PgCy⁻¹ (Falkowski et al., 2000). However, since the early 1980s, global ocean phytoplankton concentrations have declined substantially, i.e. more than 6%. This suggests major implications for the global carbon cycle (Gregg et al., 2003).

In many regions of the ocean carbon uptake during plankton photosynthesis is limited not by light nor by major nutrients, but by a lack of the trace metal iron. The dissolved iron concentrations are very low (0.02–0.5 nmol/L) (Buesseler et al., 2003).

One of the ocean's natural iron sources is continental weathering of silicate rocks and, subsequently, river input of dissolved weathering products. However, the riverborne iron input to the open ocean is controlled by sedimentation processes. During estuarine mixing, the particulate and dissolved inorganic and organic colloids >10 000 relative molar mass flocculate due to the major change in pH and ionic strength (Dai and Martin, 1995). The global river input of bio-available iron to the ocean has therefore been estimated to be only of marginal importance (de Baar and de Jong, 2001). However, it has been found recently that, in the Mississippi River plume, certain organic complexes between Fe³⁺ and terrestrially derived organic material escape the estuarine mixing zone and contribute essentially to the fertility of the coastal waters (Rose and Waite, 2003; Powell and Wilson-Finelli, 2003).

This suggests that the iron transport capacity of a river is closely related to the vegetation types in its watershed, as soils are the source of both, dissolved iron as well as dissolved organic matter to the river water.

Dissolved organic matter (DOM) in aquatic environments represents one of the largest active carbon reservoirs in the biosphere (Amon and Benner, 1996). Aquatic fulvic acids are a major fraction of DOM in natural waters and accounts for 50–80% of

BGD

2, 537-549, 2005

Dissolved iron input to the ocean

R. Krachler et al.



the total amount of dissolved organic carbon.

Aquatic fulvic acids derived from terrestrial precursor organic material – plant litter and soils – generally contain significant content of aromatic carbon (25–30% of total carbon), reflecting the contribution of lignin degradation to their formation (Malcom, 1990; McKnight et al., 1994; Yamada et al., 2000). Large macromolecules are rapidly utilized by the streambed microbial community, while the < 10 000 relative molecular weight fulvic acids are biologically less reactive and can escape microbial utilization. Further degradation mainly due to photochemical processes leads eventually to oxidation, however, fulvic acids exhibit a half-life of several weeks in aquatic environments. Among these compounds, we find strong metal chelators which could serve as vehicles for the transport of bio-available iron in rivers and estuaries.

Although structure and chemical properties of fulvic acids have been studied extensively, little is known about their functioning as transport vehicles for essential trace metals in the continental runoff. In the present work, a ⁵⁹Fe tracer method was used to investigate the partitioning of the river's iron load from the suspended and dissolved mobile fraction to storage in the sediments as a function of salinity. The aim was to compare two different unpolluted low-order streams which contribute to the iron-transport behaviour of a large river.

2. Materials and methods

2.1. Study sites

Two unpolluted study sites in the catchment basin of River Danube were chosen to represent different ecosystems acting both as source of DOM and dissolved iron to the river water. In Table 1 a short description of the sampling sites and characteristics of the waters collected is given.

Tannermoor (14°52′ E, 48°30′ N) situated in north eastern part of Upper Austria Muehlviertel is one of Austrias largest remnant peat-bogs covering an area of approxi-

BGD

2, 537-549, 2005

Dissolved iron input to the ocean

R. Krachler et al.



mately 1 km². Tannermoor brook is draining the peat-bog and absolutely unpolluted. River Schwarza (15°46′ E, 47°45′ N) is draining headwaters area for Vienna drinking water supply and hence unpolluted to a high degree as well.

2.2. Sampling and experimental procedures

Sampling was conducted under meteorological and hydrological conditions of the winter months, i.e. low water levels and air temperatures between -6° C and 0° C. Samples (ca. 5 litres) were taken with a clean polyethylene bucket from the surface. The samples were collected in the evening, transported in clean polyethylene bottles to the laboratory, stored in a refrigerator, and processed within a few hours.

The initial water samples were passed through a $0.22\,\mu\text{m}$ GV Durapore membrane by vacuum filtration to remove particulate material, eukaryotes and bacteria. DOC (dissolved organic carbon) concentrations were determined in the filtrates using a wet oxidation TOC analyser. 100 mL samples of the filtrates were acidified with concentrated nitric acid to a pH of approximately 1.8 and stored in polyethylene bottles in a refrigerator prior to the analysis of initially dissolved iron, using flame-AAS. DOC and iron concentrations in the filtered river water samples are shown in Table 2.

A 59 Fe radionuclide tracer (FeCl₂ in 0.1 N HCl from NEN-PerkinElmer) was added to 10 mL filtered river water samples in clean 80 mL polyethylene tubes. Additional Fe concentrations in all treatments due to the addition of the 59 Fe tracer were estimated to be < 0.1%. A Ge-Detector was used for counting the gamma rays of 59 Fe (1099 keV, 1291 keV). Detection times were about 20 min.

Subsequently, the samples were mixed with 50 mL artificial coastal water with salinities between 0 and $42\,\mathrm{g\cdot L^{-1}}$. The artificial seawater (pH=8.2, salinity=42 g·L⁻¹) was free of organic material. The composition of the artificial sea salt was (mass fraction given in %): Cl⁻ (55.04), SO₄²⁻ (7.68), HCO₃⁻ (0.41), Br⁻ (0.19), H₃BO₃ (0.07), Na⁺ (30.61), Mg²⁺ (3.69), Ca²⁺ (1.16), K⁺ (1.10), Sr²⁺ (0.04). The "coastal water" was prepared by mixing the artificial seawater with distilled water. The open tubes were placed

BGD

2, 537-549, 2005

Dissolved iron input to the ocean

R. Krachler et al.

Title Page **Abstract** Introduction Conclusions References **Tables Figures** Back Close Full Screen / Esc **Print Version** Interactive Discussion

on a shaker and shook for 12 h, thereafter the air-saturated samples were stored in a refrigerator at 8°C, and precipitation reactions were allowed to proceed for 4 days. After that time span, we assumed that isotopic equilibrium with respect to Fe was established. The tubes were centrifuged for 4 h at 6000 rpm in order to separate the "water column" from the solid phase. From each tube, a 10 mL "water column" sample was pipetted into a clean polyethylene tube of identical geometry and the gamma rays of ⁵⁹Fe were counted.

3. Results

Results are shown in Figs. 1–2. The iron transport capacity α of the river water is defined as the ratio of the dissolved gamma-activity concentrations after and before precipitation due to the above described mixing with artificial coastal waters. Assuming isotopic equilibrium, α is the fraction of dissolved iron still present in air-saturated coastal surface waters of different salinities after 100 h at approximately 8°C:

$$\alpha = \frac{Fe(dissolved)}{Fe(initially\ dissolved)}$$

The estimated error bars are ±3%.

From these curves we can see that different iron-binding inorganic or organic colloids become sequentially destabilized in meeting progressively increasing salinities such as it is the case in the transition from a river water to the open sea. In Fig. 1 (River Schwarza), the experimental curve shows three inflection points. Accordingly, four different fractions of colloids exhibiting different stabilities are removed from a water of changing composition. In Fig. 2 (Tannermoor brook) we find at least three different fractions of colloids, and extremely high α values over the whole concentration range.

Using the initial iron concentration c_i found in the filtered river water sample a few hours after collecting the sample (see Table 2), and the value of α at 35 g·L⁻¹ salinity

BGD

2, 537-549, 2005

Dissolved iron input to the ocean

R. Krachler et al.



 α_{35} (presented in Figs. 1–2), we can calculate the river input r of bio-available iron to the open sea, according to the present model experiments:

$$r(mg \cdot L^{-1}) = \frac{\alpha_{35}(\%) \times c_i(mg \cdot L^{-1})}{100}$$

The resulting r values are shown in Table 2.

4. Discussion

Due to the very low solubility of the inorganic Fe(III) species in natural waters, the river iron input to the ocean is mainly determined by the presence and concentration of low molecular weight colloidal fulvic-iron complexes in the river water which are interpreted as originating from processes occurring in the soils upstream. Since these compounds are derived from terrestrial precursor materials – plant litter and soils – their concentrations and chemical characteristics depend strongly on the types of terrestrial vegetation in the river's catchment basin.

Dai and Martin (1995) found in the Ob and Yenisey rivers flocculation and sedimentation of more than 90% of the dissolved organic material and the complexed iron, respectively, and only 36–44 nmol·L⁻¹iron escaped the estuarine mixing zone. Iron transport capacities similar to those of the Ob and Yenisey rivers have been found worldwide in many other river waters.

According to our experimental results, the Alpine river Schwarza is such a common river, which would be characterized by flocculation and sedimentation of 95% of the dissolved iron, with only 35.7 nmol·L⁻¹ iron escaping the estuarine mixing zone. In contrast, the Tannermoor brook shows an extraordinary high iron transport capacity. This river water is rich in dissolved iron and fulvic acids originating from a sphagnum peat-bog. Very likely due to complexation with these organic ligands, the concentration of iron remains above the iron-hydroxide solubility level until a salinity above 35 is

BGD

2, 537-549, 2005

Dissolved iron input to the ocean

R. Krachler et al.



reached. The Tannermoor brook would add approximately 20% of its Fe load, that is 8570 nmol·L⁻¹ Fe to the ocean's dissolved iron pool.

The magnitudes of the various sources and sinks in the iron cycle are not well known. Estimates of these terms have been presented by de Baar and de Jong (2001). The word-wide discharge of river water is about $37 \times 10^{12} \, \text{m}^3 \, \text{y}^{-1}$. Dai and Martin (1995) found an average dissolved iron concentration in river waters of 40 nmol L⁻¹. This value, applied globally, would give an dissolved Fe input to the ocean of only $1.5 \times 10^9 \, \text{mol y}^{-1}$.

According to the present results, rivers draining sphagnum peatlands on silicate rocks contribute dissolved Fe concentrations of more than 8000 nmol L^{-1} . The area of sphagnum peatlands in North America, Europe and Asia is approximately $19\times10^6~\text{km}^2$ (Gajewski et al., 2001), i.e. sphagnum peatlands cover 14% of the global land surface. Assuming that 5% of the global discharge of river water is true "peatland runoff", the dissolved iron input to the ocean's surface waters is around $15\times10^9~\text{mol y}^{-1}$. This points to a very important natural mechanism of ocean iron fertilization by river-borne fulvic-iron complexes.

References

- Amon, R. M. W. and Benner, R.: Bacterial utilization of different size classes of dissolved organic matter, Limnol. Oceanogr., 4(1), 41–51, 1996.
- Buesseler, K. O. and Boyd, P. W.: Will ocean fertilization work? Science, 300 (5616), 67–68, 2003.
 - Dai, M. and Martin, J. M.: First data on trace metal level and behaviour in two major Arctic river-estuarine systems (Ob and Yenisey) and in the adjacent Kara Sea, Earth Planet. Sci. Lett., 131, 127–141, 1995.
- De Baar, H. J. W. and De Jong, J. T. M.: Distributions, sources and sinks of iron in seawater, in: The Biogeochemistry of Iron in Seawater, edited by: Buffle, J. and van Leeuwen, H. P., Vol. 7, IUPAC Series on Analytical and Physical Chemistry of Environmental Systems, 2001.

BGD

2, 537-549, 2005

Dissolved iron input to the ocean

R. Krachler et al.



- Falkowski, P., Scholes, R. W., Boyle, E., et al.: The Global Carbon Cycle: A Test of Our Knowledge of Earth as a System, Science, 290, 5490, 291–296, 2000.
- Gajewski, K., Viau, A., Sawada, M., Atkinson, D., and Wilson, S.: Sphagnum peatland distribution in North America and Eurasia during the past 21 000 years, Global Biogeochem. Cycles, 15 (2), 297–310, 2001.
- Gregg, W. W., Conkright, M. E., Ginoux, P., O'Reilly, J. E., and Casey, N. W.: Ocean primary production and climate: Global decadal changes, Geophys. Res. Lett., 30(15), art. no. 1809, 2003.
- McKnight, D. M., Andrews, E. D., Spaulding, S. A., and Aiken, G. R.: Aquatic fulvic acids in algal-rich Antarctic ponds, Limnol. Oceanogr., 39, 1972–1979, 1994.
- Malcom, R.: The uniqueness of humic substances in each of soil, stream, and marine environments, Anal. Chim. Acta, 232, 19–30, 1990.
- Powell, R. T. and Wilson-Finelli, A.: Importance of organic Fe complexing ligands in the Mississippi River plume, Estuarine Coastal and Shelf Science, 58 (4), 757–763, 2003.
- Rose, A. L. and Waite, T. D.: Kinetics of iron complexation by dissolved natural organic matter in coastal waters, Marine Chemistry, 84 (1-2), 85–203, 2003.
 - Yamada, E., Doi, K., Okano, K., and Fuse, Y.: Simultaneous Determinations of the Concentration and Molecular Weight of Humic Substances in Environmental Water by Gel Chromatography with a Fluorescence Detector, Analytical Sciences, 16, 125–129, 2000.

20

BGD

2, 537-549, 2005

Dissolved iron input to the ocean

R. Krachler et al.

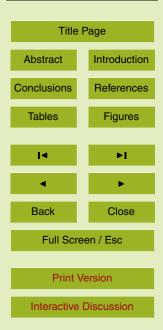


Table 1. River water samples, in situ measurements.

Sample	Temperature (°C)	pH-value	% O ₂ saturation	Specific electric conductance (μ S cm ⁻¹)	Ecosystems as sources of natural allochthonous inputs; Geology
River Schwarza: Alpine river 15°46′ E. 47°45′ N	2.2±0.1	8.30±0.05	103	840±20	Alpine spruce forests; limestone area
Tannermoor brook: Small tributary stream 14°52′ E, 48°30′ N	1.6±0.1	5.70±0.05	98	50±4	Sphagnum peat-bog; silicate rocks

BGD

2, 537-549, 2005

Dissolved iron input to the ocean

R. Krachler et al.

BGD

2, 537-549, 2005

Dissolved iron input to the ocean

R. Krachler et al.

Table 2. Experimental results of filtrates from river water samples.

Sample	Fe(II)+Fe(III) $(\mu g \cdot L^{-1}) \pm 5\%$	DOC (ppm) ±10%	r (μ g·L ⁻¹) river input of bio-available iron to the open sea, as resulting from the present model experiments
River Schwarza	40	1.09	2
Tannermoor brook	2400	16.00	480



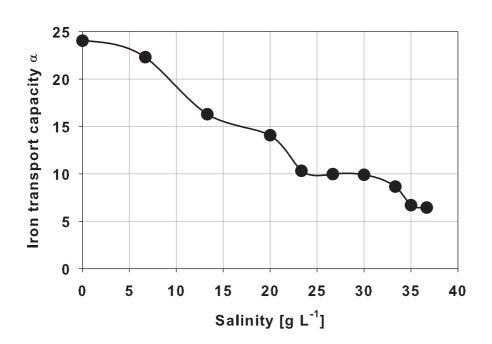


Fig. 1. Iron transport capacity α (experimental data and spline curve) of River Schwarza (Lower Austria) as a function of salinity, determined by use of a ⁵⁹Fe tracer method. α is the fraction of dissolved iron and initially dissolved iron $\alpha = \frac{Fe(dissolved)*100}{Fe(initially\ dissolved)}$ present in a mixture of air-saturated natural river water and artificial coastal water after 100 h reaction duration at approximately 8°C. Mixing method: shaking. The estimated error bars are $\pm 3\%$.

BGD

2, 537-549, 2005

Dissolved iron input to the ocean

R. Krachler et al.



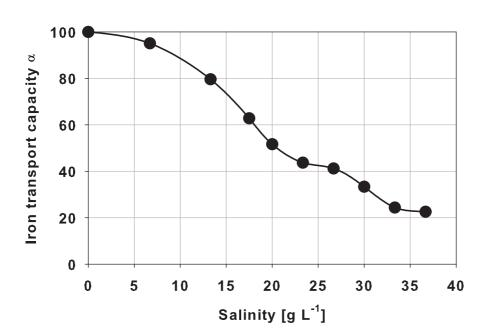


Fig. 2. Iron transport capacity α (experimental data and spline curve) of the Tannermoor brook (Lower Austria) as a function of salinity, determined by use of a ⁵⁹Fe tracer method. α is the fraction of dissolved iron and initially dissolved iron $\alpha = \frac{Fe(dissolved)*100}{Fe(initially\ dissolved)}$ present in a mixture of air-saturated natural river water and artificial coastal water after 100 h reaction duration at approximately 8°C. Mixing method: shaking. The estimated error bars are $\pm 3\%$.

BGD

2, 537-549, 2005

Dissolved iron input to the ocean

R. Krachler et al.



EGU

Interactive Discussion