

Sensitivity of DRAKKAR global simulations to two existing and a hybrid atmospheric forcing functions

Thierry Penduff, Bernard Barnier, Laurent Brodeau, Mélanie Juza

▶ To cite this version:

Thierry Penduff, Bernard Barnier, Laurent Brodeau, Mélanie Juza. Sensitivity of DRAKKAR global simulations to two existing and a hybrid atmospheric forcing functions. OST/ST meeting, Mar 2006, Venice, Italy. 2006. hal-00252092

HAL Id: hal-00252092

https://hal.science/hal-00252092

Submitted on 20 Mar 2020

HAL is a multi-disciplinary open access archive for the deposit and dissemination of scientific research documents, whether they are published or not. The documents may come from teaching and research institutions in France or abroad, or from public or private research centers. L'archive ouverte pluridisciplinaire **HAL**, est destinée au dépôt et à la diffusion de documents scientifiques de niveau recherche, publiés ou non, émanant des établissements d'enseignement et de recherche français ou étrangers, des laboratoires publics ou privés.



Sensitivity of DRAKKAR global simulations to two existing and a hybrid atmospheric forcing functions

Thierry PENDUFF Bernard BARNIER Laurent BRODEAU Mélanie JUZA

DRAKKAR: LEGI (Grenoble), LPO (Brest), LODYC (Paris), LECOS (Toulouse), LSCE (Gif-sur-Yvette), IFM-GEOMAR (Kiel, Germany), Shirshov Institute of Oceanology (Moscow, Russia), Helsinki University (Finland).

DRAKKAR

Main objective :

Study the ocean variability and scale interactions since 1950 Hierarchy of numerical models :

Global ocean (horizontal resolutions: 2°, 1/2°, 1/4°)

North Atlantic/Nordic Seas basin (1/4°, 1/12°)

NEMO system(5) : OPA9-LIM

explicit simulation of the 3-dimensional ocean circulation, seaice, 14C and CFC tracers

Surface forcing:

momentum, heat and water fluxes computed online via bulk formulae from prognostic model SSTs and atmospheric variables (wind, temperature, specific humidity).

Among other OST/ST objectives:

mprove the surface forcing of high-resolution ocean models by hybridizing reanalyzed fields with satellite products.

3 STEPS

1. Prior to ocean simulations and given a reference time/space-dependent SST dataset, a stand-alone tool named FOTO is first used to estimate the impact of various forcing functions (bulk formulations, atmospheric variables) on air-sea fluxes and on large-scale integrated balances.

- 2. Coarse-resolution (2° resolution) global simulations are then performed, driven by these forcing functions. This second step extends the former results by representing the feedback of large-scale ocean dynamics on SST and air-sea interactions (e.g. advection/subduction of forced buoyancy anomalies).
- 3. Both steps should eventually help investigate the impact of the surface forcing in 50-year full-resolution (1/4° to 1/12°) simulations, in which additional degrees of freedom related to the ocean mesoscale are at work


The first two steps of this approach are illustrated in this study.

3 FORCING FIELDS


air-sea fluxes and the oceanic response to CORE(1) and ERA40(2) surface forcing functions are compared via FOTO and from the 2° global simulations. A third forcing function has been constructed by hybriding long- and shortwave downwelling radiation fields from the ISCCP satellitederived dataset into the ERA40 function.

Input Variables


Variable	Name	CORE	ERA40	НҮВ
Wind (10m)	Ua,Va	NCEP/NCAR (corr.)	ECMWF	ECMWF
Air temp. (10m)	Та	NCEP/NCAR (corr.)	ECMWF	ECMWF
Air hum. (10m)	qa	NCEP/NCAR (corr.)	ECMWF	ECMWF
Radiation	Qsw,Qlw	ISCCP-FP (satellite)	ECMWF	ISCCP-FP (satellite)
Precipitation	Р	GPCP, Xie & Arkin	ECMWF	ECMWF



Disagreement between CORE and ERA40 on the time variability of the zonally-averaged sola radiative flux (Qsw). ERA40 exhibits a negative trend at low latitudes.



averaged scalar winds in CORE. High winds are more frequent in ERA40 than in CORE, while moderate winds blow

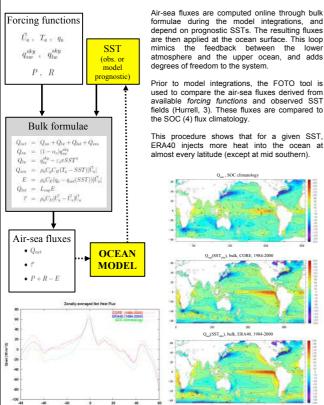


veen CORE and ERA40 on the variability of the zonally-averaged wind at 10m (|Ua|)

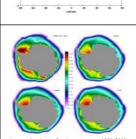
Differences between CORE and ERA40 are mainly found on solar radiation (Qsw) and surface winds. two variables of major importance forcing the the ocean. varying turbulent linearly with wind speeds. important to investigate the wind speed distribution in key regions. Solar radiation is the only source of heat for the ocean and its steady decrease at low latitudes in ERA40 is expected to adversely affect the simulations.

Despite very similar CORE winds а variability, are stronger than ERA40 at every latitude. CORE forcing is thus more likely to enhance heat loss by evaporation and to lead to a stronger surface circulation.

FOTO: Fluxes from observed SST



Model simulations at 2° resolution The 2° global ocean/seaice DRAKKAR model has




ice fraction over from the SSMI and 3 diff prognostics. The mouel unuser of sea ice with the 3 forcing sets.

been forced over 17 years (1984-2000) by CORE, ERA40 and HYB. HYB is ERA40 using the same radiative product as CORE

Figures to the left show the RMS difference between monthly-averaged model SSTs and the Hurrell(3) climatology over 17 years. The modeled sea-ice concentrations are compared over 1990-2000 to a SSM/I ice product(6) in the southern hemisphere. Figures below present the global imbalance for each

run over the same period.
The CORE run predicts a better SST, except at mid southern latitudes (45-25°S) where ERA40 is better by almost 0.5°C. In the same region **HYB** sticks to CORE, showing that the solar radiation is responsible for this trend. In all runs the maximum discrepancies happen along the eddy-active extensions of the Gulfstream and the Kuroshio

All 3 runs show a net trend to heat storage, but HYB has the lowest inbalance over the 17 years.



CONCLUSION

Neither CORE nor ERA40 clearly appear as the ocean modeler's best choice. The preliminary analysis of input variables and the offline test reveal noticeable differences between both datasets, but model outputs are rather close to each other. CORE leads to the most realistic results, but leads to a warming trend. The new HYB combination of ERA40 with the radiative product of CORE removes this large net heat flux imbalance while preserving CORE's qualities. These coarse-resolution results will be extended at high resolution (1/4°) to reveal the contribution of eddy and non-linear processes

REFERENCES

(1) Large, W. G. and Yeager, S. G. 2004, Diurnal to Decadal Global Forcing For Ocean and Sea-Ice Models: The Data Sets and Flux Climatologies. NCAR technical note, 62 pp. (2) European Centre for Medium-Range Weather Forecasts, 2002: The ERA-40 Archive. ECMWF, 40 pp. (3) Hurrell, J., Caron, J., Hack, J. & Shea, D. 2003, A New Surface Temperature and Sea Ice boundary data set for the Community Atmosphere Model, Geophys. Res. Lett. pp. 0-999. (4) Josey, S., Kent, C. and Taylor, P. 1998, The Southampton Oceanography Centre (SOC) ocean-atmosphere heat, momentum and freshwater flux atlas, Technical Report No. 6, Southampton Oceanography Centre, 30pp. (5) Madec, G., P. Delecluse, M. Imbard, and C. Lévy, 1998: OPA 8.1 Ocean General Circulation Model reference manual. Note du Pôle de modélisation, Institut Pierre-Simon Laplace, N*11, 91pp. (6) Comiso, J. 1999, Bootstrap Sea Ice Concentrations for NIMBUS-7 SMMR and DMSP SSM/I, Digital Media, National Snow and Ice Data Center.